

117°24

Hay Block Firewood Area

Firewood Area

Water Protection Area No Firewood Collection

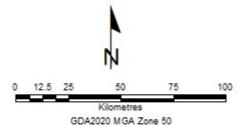
Gates - no access

117°28

A - East of Denmark Mount Barker Road, south of Quickup Dam, west of Kernutts Rd and north of private property 7576. No firewood collection is permitted in the Water Protection Area for Quickup Dam and gates restrict access.

B - Forest Conservation Area west of Mount Barker Denmark Road, bordered by Church, Powley and Settlers roads to the south and private property 2133 to the north.

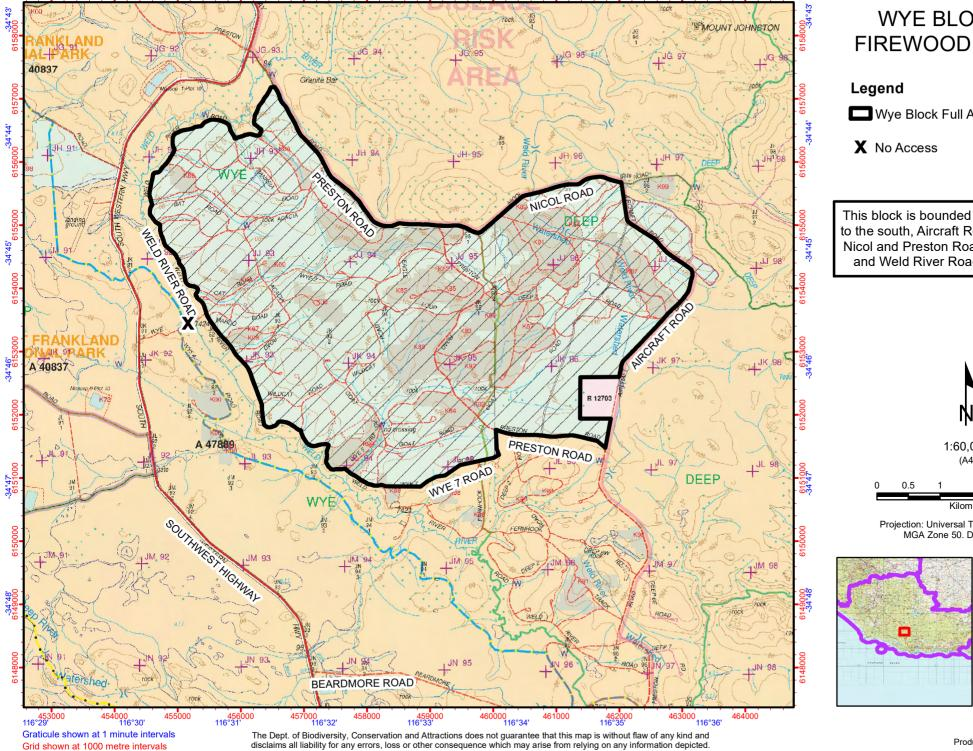
Cell 2 Forest Conservation Area west of Sunny Glen Rd, bounded by private property on the southern, eastern and northern sides.





Produced by Janine Liddelow, Department of Blodiversity, Conservation and Attractions

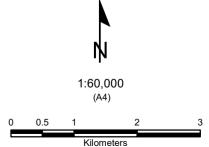




WYE BLOCK FIREWOOD AREA

Wye Block Full Area

This block is bounded by Wye 7 Road to the south. Aircraft Road to the east. Nicol and Preston Roads to the north and Weld River Road to the west.



Projection: Universal Transverse Mercator MGA Zone 50. Datum: GDA94



Produced by the Department of Biodiversity, Conservation and Attractions



Produced at 11:24am, on Mar 28, 2018