Binalup Middleton Beach Foreshore Enhancement Project



MIDDLETON BEACH FORESHORE -ENHANCEMENT PLAN





Ν



LEGEND

- EXISTING DUNE RE-VEGETATION + STABILISATION + POSSIBLE FUTURE LOOKOUT
- (2)SURF CLUB | CITY MAINTENANCE BEACH ACCESS VEHICLE RAMP
- (3) PEDESTRIAN BEACH ACCESS RAMP
- (4)SEASONAL WHEEL CHAIR ACCESSIBLE PATH TO SWIMMING ENCLOSURE
- (5 SEA WALL + BURIED ROCK REVETMENT (BELOW SAND)
- (6) PUBLIC PROMENADE - SHARED CONCRETE PATH
- (7)BEACH ACCESS STEPS
- STORMWATER DRAINAGE OUTLET (8)
- (9) EXISTING PLAYGROUND
- (10 CARPARK UPGRADE, NEW TREES + LIGHTING
- CARPARK EXTENSION
- ACROD PARKING
- (13) FOOD VENDOR HARDSTAND
- (14) GRASSED OPEN SPACE - EVENT SPACE
- (15) PICNIC SHELTERS
- (16) EXISTING ALFRESCO DINING AREA
- (17) EXISTING PLAYGROUND UPGRADE
- (18) EXISTING PUBLIC TOILETS
- (19) EXISTING TERRACED AMPHITHEATRE UPGRADE
- 20 SHARED SERVICE VEHICLE | PEDESTRIAN ZONE ACCESS TO THREE ANCHORS
- (21) NATIVE PLANTING
- (22) PROPOSED WALKWAY ACCESS TO ELLEN COVE JETTY
- (23) EXISTING JETTY



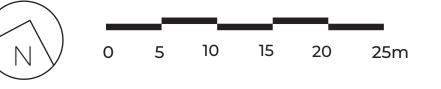




Binalup Middleton Beach Foreshore Enhancement Project



ELLEN COVE -ENHANCEMENT PLAN









	PEDESTRIAN BEACH ACCESS RAMP		
2	SEA WALL + BURIED ROCK REVETMENT (BELOW SAND)		
3	BEACH ACCESS STEPS		
4	PUBLIC PROMENADE - SHARED CONCRETE PATH		
5	STORMWATER DRAINAGE OUTLET		
6	ACROD PARKING		
7	SHARED SERVICE VEHICLE PEDESTRIAN ZONE - ACCESS TO THREE ANCHORS		
8	GRASSED OPEN SPACE		
9	PICNIC SHELTERS		
10	EXISTING ALFRESCO DINING AREA		
11	EXISTING PLAYGROUND UPGRADE		
(12)	EXISTING PUBLIC TOILETS		
13	EXISTING TERRACED AMPHITHEATRE UPGRADE		
14	NATIVE PLANTING		
15	PROPOSED WALKWAY ACCESS TO ELLEN COVE JETTY		
(16)	EXISTING BOARDWALK		





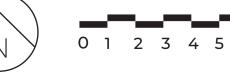




Binalup Middleton Beach Foreshore Enhancement Project



ELLEN COVE - DEVELOPMENT HISTORY, BOARDWALK CONSTRUCTION 1996











Binalup Middleton Beach Foreshore Enhancement Project



ELLEN COVE -JETTY LINK WALKWAY

1	EXPOSED AGGREGATE CONCRETE PATHWAY	6	EXISTING BEACH ACCESS STEPS
2	DECK STRUCTURE	7	EXISTING PUBLIC PROMENADE - SHARED CONCRETE PATH
3	STORMWATER DRAINAGE OUTLET EXTENSION	(8)	NATIVE PLANTING
4	ROCK RETAINING WALL WITH EXISTING GRANITE BOULDERS INTEGRATED	9	POST AND RAIL FENCE
5	BANK STABILISATION AND GRANITE BOULDERS		LOT BOUNDARY



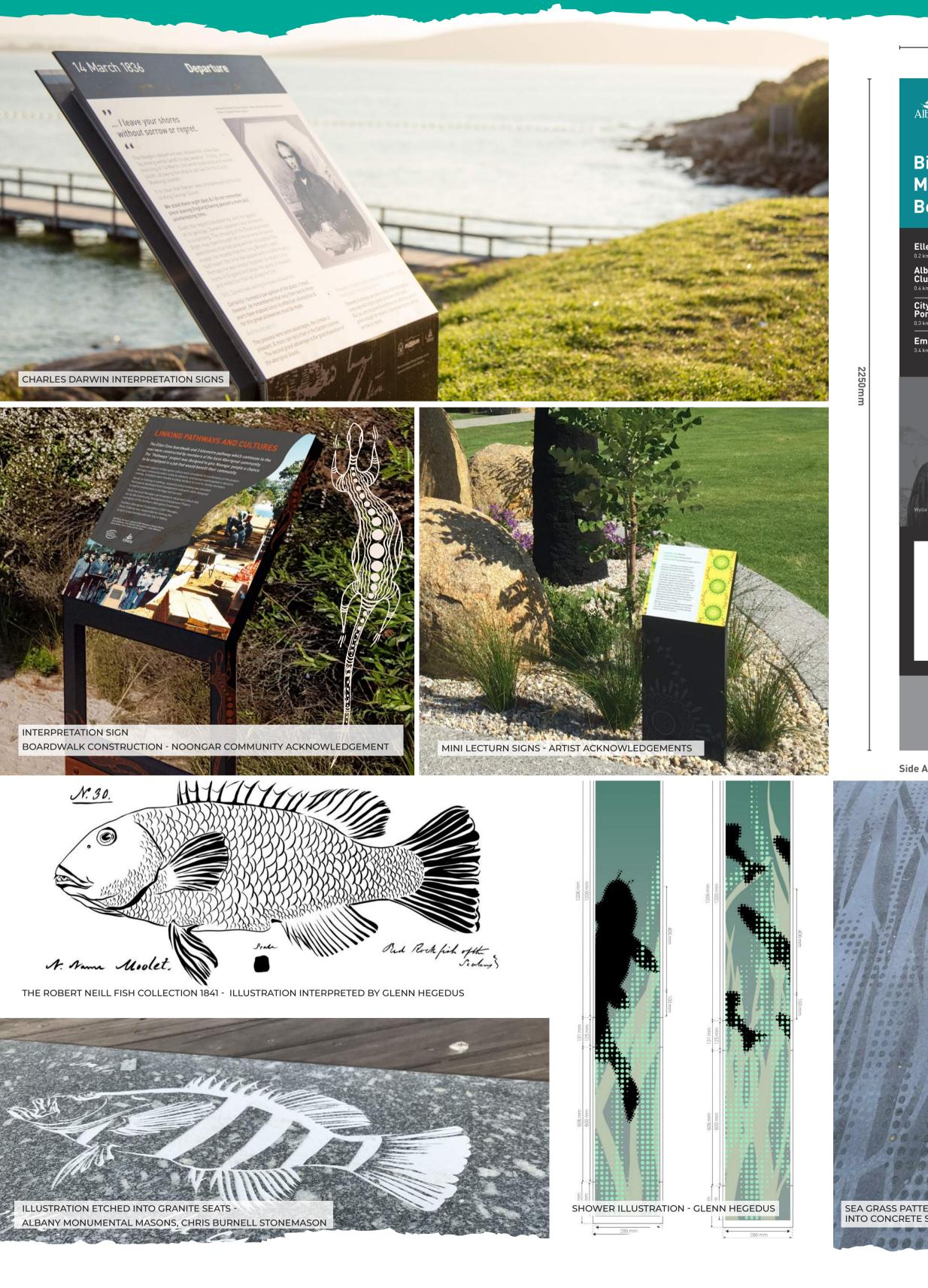




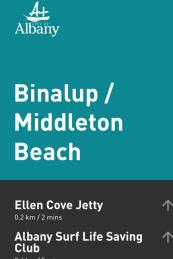




Binalup Middleton Beach Foreshore Enhancement Project



ELLEN COVE -SIGNAGE, INTERPRETATION AND ART



City Centre via Port to Point Trail


Emu Point

Wayfinding Content


Middleton Beach Map Includes Dog Exercise Areas (to be updated)

Regulatory Informatio

Watermark Graphic of Historical Figure



<u>4+</u> Albany





The Jetty Link walkway will feature a number of new interpretive signs, artworks and wayfinding devices consistent with the evolving suite of works developed for the Middleton Beach Foreshore Enhancement Project.

Signage and wayfinding content will be developed to provide locals and visitors with greater insight and understanding into the rich natural and cultural diversity of the Middleton Beach, Ellen Cove and Mount Adelaide precincts. The thematic content, built materials and graphic language of all creative works will be designed to enhance and build on existing landscape and public art works.







WAYFINDING SIGNS





SIGNAGE, INTERPRETATION + ART





