

# MINUTES

**Ordinary Meeting of Council** 

**Tuesday 13 December 2016** 

6.00pm

City of Albany Council Chambers

#### CITY OF ALBANY COMMUNITY STRATEGIC PLAN (ALBANY 2023)

#### VISION

Western Australia's most sought after and unique regional city to live, work and visit.

#### VALUES

All Councillors, Staff and Volunteers at the City of Albany will be...

#### Focused: on community outcomes

This means we will listen and pay attention to our community. We will consult widely and set clear direction for action. We will do what we say we will do to ensure that if it's good for Albany, we get it done.

#### United: by working and learning together

This means we will work as a team, sharing knowledge and skills. We will build strong relationships internally and externally through effective communication. We will support people to help them reach their full potential by encouraging loyalty, trust, innovation and high performance.

#### Accountable: for our actions

This means we will act professionally using resources responsibly; (people, skills and physical assets as well as money). We will be fair and consistent when allocating these resources and look for opportunities to work jointly with other directorates and with our partners. We will commit to a culture of continuous improvement.

#### Proud: of our people and our community

This means we will earn respect and build trust between ourselves, and the residents of Albany through the honesty of what we say and do and in what we achieve together. We will be transparent in our decision making and committed to serving the diverse needs of the community while recognising we can't be all things to all people.

#### TABLE OF CONTENTS

	Details	Pg#
1.	DECLARATION OF OPENING	4
2.	PRAYER AND ACKNOWLEDGEMENT OF TRADITIONAL LAND	4
	OWNERS	
3.	RECORD OF APOLOGIES AND LEAVE OF ABSENCE	4
4.	DISCLOSURES OF INTEREST	5
5.	REPORTS OF MEMBERS	5
6.	RESPONSE TO PREVIOUS PUBLIC QUESTIONS TAKEN ON	6
	NOTICE	
7.	PUBLIC QUESTION TIME	6
8.	APPLICATIONS FOR LEAVE OF ABSENCE	8
9.	PETITIONS AND DEPUTATIONS	8
10.	CONFIRMATION OF MINUTES	8
11.	PRESENTATIONS	9
12.	UNRESOLVED BUSINESS FROM PREVIOUS MEETINGS	9
13.	MINUTES AND RECOMMENDATIONS OF COMMITTEES	
ED	Economic Development Committee	
ED042	REGIONAL EVENTS SPONSORSHIP-2017	10
ED043	ALBANY HERITAGE PARK TRAILS CONCEPT PLAN ADOPTION	14
ED044	CITY OF ALBANY PARKING AND PARKING FACILITIES	21
	(AMENDMENT) LOCAL LAW 2012-AIRPORT METERED PARKING	
ED045	HOST BID 2017 WA REGIONAL TOURISM CONFERENCE	27
ED046	ALBANY REGIONAL AIRPORT-RETIREMENT OF INSTRUMENT	33
	LANDING SYSTEM (ILS)	
CS	Community Services Committee Nil	
PD	Planning and Development Committee	
PD128	PROPOSED HOME BUSINESS AND FILL-LOT 355, 307-321 EMU	36
		36
	PROPOSED HOME BUSINESS AND FILL-LOT 355, 307-321 EMU POINT DRIVE, COLLINGWOOD PARK RECONSIDERATION OF, AND RESPONSE TO, PROPOSED	36 44
PD128	PROPOSED HOME BUSINESS AND FILL-LOT 355, 307-321 EMU POINT DRIVE, COLLINGWOOD PARK RECONSIDERATION OF, AND RESPONSE TO, PROPOSED STATE HERITAGE REGISTRATION AOF ALBANY STATE	
PD128 PD143	PROPOSED HOME BUSINESS AND FILL-LOT 355, 307-321 EMU POINT DRIVE, COLLINGWOOD PARK RECONSIDERATION OF, AND RESPONSE TO, PROPOSED STATE HERITAGE REGISTRATION AOF ALBANY STATE SCHOOL GROUP (FMR) – 117-121 SERPENTINE ROAD, ALBANY	44
PD128	PROPOSED HOME BUSINESS AND FILL-LOT 355, 307-321 EMU POINT DRIVE, COLLINGWOOD PARK RECONSIDERATION OF, AND RESPONSE TO, PROPOSED STATE HERITAGE REGISTRATION AOF ALBANY STATE SCHOOL GROUP (FMR) – 117-121 SERPENTINE ROAD, ALBANY DEVELOPMENT APPLICATION-TELECOMMUNICATIONS	
PD128 PD143 PD149	PROPOSED HOME BUSINESS AND FILL-LOT 355, 307-321 EMU POINT DRIVE, COLLINGWOOD PARK RECONSIDERATION OF, AND RESPONSE TO, PROPOSED STATE HERITAGE REGISTRATION AOF ALBANY STATE SCHOOL GROUP (FMR) – 117-121 SERPENTINE ROAD, ALBANY DEVELOPMENT APPLICATION-TELECOMMUNICATIONS INFRASTRUCTURE-LOT 14, 43 BOTTLBRUSH ROAD, GLEDHOW	44 50
PD128 PD143	PROPOSED HOME BUSINESS AND FILL-LOT 355, 307-321 EMU POINT DRIVE, COLLINGWOOD PARK RECONSIDERATION OF, AND RESPONSE TO, PROPOSED STATE HERITAGE REGISTRATION AOF ALBANY STATE SCHOOL GROUP (FMR) – 117-121 SERPENTINE ROAD, ALBANY DEVELOPMENT APPLICATION-TELECOMMUNICATIONS INFRASTRUCTURE-LOT 14, 43 BOTTLBRUSH ROAD, GLEDHOW CONSIDERATION OF ADOPTION OF LOCAL PLANNING	44
PD128 PD143 PD149	PROPOSED HOME BUSINESS AND FILL-LOT 355, 307-321 EMU POINT DRIVE, COLLINGWOOD PARK RECONSIDERATION OF, AND RESPONSE TO, PROPOSED STATE HERITAGE REGISTRATION AOF ALBANY STATE SCHOOL GROUP (FMR) – 117-121 SERPENTINE ROAD, ALBANY DEVELOPMENT APPLICATION-TELECOMMUNICATIONS INFRASTRUCTURE-LOT 14, 43 BOTTLBRUSH ROAD, GLEDHOW CONSIDERATION OF ADOPTION OF LOCAL PLANNING SCHEME AMENDMENT-LOTS 16, 17 AND 541 MERCER ROAD	44 50
PD128 PD143 PD149 PD150	PROPOSED HOME BUSINESS AND FILL-LOT 355, 307-321 EMU POINT DRIVE, COLLINGWOOD PARK RECONSIDERATION OF, AND RESPONSE TO, PROPOSED STATE HERITAGE REGISTRATION AOF ALBANY STATE SCHOOL GROUP (FMR) – 117-121 SERPENTINE ROAD, ALBANY DEVELOPMENT APPLICATION-TELECOMMUNICATIONS INFRASTRUCTURE-LOT 14, 43 BOTTLBRUSH ROAD, GLEDHOW CONSIDERATION OF ADOPTION OF LOCAL PLANNING SCHEME AMENDMENT-LOTS 16, 17 AND 541 MERCER ROAD AND LOTS 38, 371 AND 372 CATALINA ROAD, LANGE	44 50 60
PD128 PD143 PD149 PD150 PD151	PROPOSED HOME BUSINESS AND FILL-LOT 355, 307-321 EMU POINT DRIVE, COLLINGWOOD PARK RECONSIDERATION OF, AND RESPONSE TO, PROPOSED STATE HERITAGE REGISTRATION AOF ALBANY STATE SCHOOL GROUP (FMR) – 117-121 SERPENTINE ROAD, ALBANY DEVELOPMENT APPLICATION-TELECOMMUNICATIONS INFRASTRUCTURE-LOT 14, 43 BOTTLBRUSH ROAD, GLEDHOW CONSIDERATION OF ADOPTION OF LOCAL PLANNING SCHEME AMENDMENT-LOTS 16, 17 AND 541 MERCER ROAD AND LOTS 38, 371 AND 372 CATALINA ROAD, LANGE PLANNING AND BUILDING REPORTS NOVEMBER 2016	44 50
PD128 PD143 PD149 PD150 PD151 BFAC	PROPOSED HOME BUSINESS AND FILL-LOT 355, 307-321 EMU POINT DRIVE, COLLINGWOOD PARK RECONSIDERATION OF, AND RESPONSE TO, PROPOSED STATE HERITAGE REGISTRATION AOF ALBANY STATE SCHOOL GROUP (FMR) – 117-121 SERPENTINE ROAD, ALBANY DEVELOPMENT APPLICATION-TELECOMMUNICATIONS INFRASTRUCTURE-LOT 14, 43 BOTTLBRUSH ROAD, GLEDHOW CONSIDERATION OF ADOPTION OF LOCAL PLANNING SCHEME AMENDMENT-LOTS 16, 17 AND 541 MERCER ROAD AND LOTS 38, 371 AND 372 CATALINA ROAD, LANGE PLANNING AND BUILDING REPORTS NOVEMBER 2016 Bush Fire Advisory Committee	44 50 60 66
PD128 PD143 PD149 PD150 PD151	PROPOSED HOME BUSINESS AND FILL-LOT 355, 307-321 EMU POINT DRIVE, COLLINGWOOD PARK RECONSIDERATION OF, AND RESPONSE TO, PROPOSED STATE HERITAGE REGISTRATION AOF ALBANY STATE SCHOOL GROUP (FMR) – 117-121 SERPENTINE ROAD, ALBANY DEVELOPMENT APPLICATION-TELECOMMUNICATIONS INFRASTRUCTURE-LOT 14, 43 BOTTLBRUSH ROAD, GLEDHOW CONSIDERATION OF ADOPTION OF LOCAL PLANNING SCHEME AMENDMENT-LOTS 16, 17 AND 541 MERCER ROAD AND LOTS 38, 371 AND 372 CATALINA ROAD, LANGE PLANNING AND BUILDING REPORTS NOVEMBER 2016 <b>Bush Fire Advisory Committee</b> RECEIVE THE MINUTES OF THE BFAC COMMITTEE MEETING	44 50 60
PD128 PD143 PD149 PD150 PD151 <b>BFAC</b> BFAC005	PROPOSED HOME BUSINESS AND FILL-LOT 355, 307-321 EMU POINT DRIVE, COLLINGWOOD PARK RECONSIDERATION OF, AND RESPONSE TO, PROPOSED STATE HERITAGE REGISTRATION AOF ALBANY STATE SCHOOL GROUP (FMR) – 117-121 SERPENTINE ROAD, ALBANY DEVELOPMENT APPLICATION-TELECOMMUNICATIONS INFRASTRUCTURE-LOT 14, 43 BOTTLBRUSH ROAD, GLEDHOW CONSIDERATION OF ADOPTION OF LOCAL PLANNING SCHEME AMENDMENT-LOTS 16, 17 AND 541 MERCER ROAD AND LOTS 38, 371 AND 372 CATALINA ROAD, LANGE PLANNING AND BUILDING REPORTS NOVEMBER 2016 <b>Bush Fire Advisory Committee</b> RECEIVE THE MINUTES OF THE BFAC COMMITTEE MEETING HELD ON 24 NOVEMBER 2016	44 50 60 66
PD128 PD143 PD149 PD150 PD151 <b>BFAC</b> BFAC005	PROPOSED HOME BUSINESS AND FILL-LOT 355, 307-321 EMU POINT DRIVE, COLLINGWOOD PARK RECONSIDERATION OF, AND RESPONSE TO, PROPOSED STATE HERITAGE REGISTRATION AOF ALBANY STATE SCHOOL GROUP (FMR) – 117-121 SERPENTINE ROAD, ALBANY DEVELOPMENT APPLICATION-TELECOMMUNICATIONS INFRASTRUCTURE-LOT 14, 43 BOTTLBRUSH ROAD, GLEDHOW CONSIDERATION OF ADOPTION OF LOCAL PLANNING SCHEME AMENDMENT-LOTS 16, 17 AND 541 MERCER ROAD AND LOTS 38, 371 AND 372 CATALINA ROAD, LANGE PLANNING AND BUILDING REPORTS NOVEMBER 2016 <b>Bush Fire Advisory Committee</b> RECEIVE THE MINUTES OF THE BFAC COMMITTEE MEETING HELD ON 24 NOVEMBER 2016 <b>Corporate Services and Finance Committee</b>	44 50 60 66 67
PD128 PD143 PD149 PD150 PD151 <b>BFAC</b> BFAC005 <b>CSF</b> 283	PROPOSED HOME BUSINESS AND FILL-LOT 355, 307-321 EMU POINT DRIVE, COLLINGWOOD PARK RECONSIDERATION OF, AND RESPONSE TO, PROPOSED STATE HERITAGE REGISTRATION AOF ALBANY STATE SCHOOL GROUP (FMR) – 117-121 SERPENTINE ROAD, ALBANY DEVELOPMENT APPLICATION-TELECOMMUNICATIONS INFRASTRUCTURE-LOT 14, 43 BOTTLBRUSH ROAD, GLEDHOW CONSIDERATION OF ADOPTION OF LOCAL PLANNING SCHEME AMENDMENT-LOTS 16, 17 AND 541 MERCER ROAD AND LOTS 38, 371 AND 372 CATALINA ROAD, LANGE PLANNING AND BUILDING REPORTS NOVEMBER 2016 <b>Bush Fire Advisory Committee</b> RECEIVE THE MINUTES OF THE BFAC COMMITTEE MEETING HELD ON 24 NOVEMBER 2016 <b>Corporate Services and Finance Committee</b> FINANCIAL ACTIVITY STATEMENT-OCTOBER 2016	44 50 60 66 67 68
PD128 PD143 PD149 PD150 PD151 <b>BFAC</b> BFAC005 <b>CSF</b> 283 CSF284	PROPOSED HOME BUSINESS AND FILL-LOT 355, 307-321 EMU POINT DRIVE, COLLINGWOOD PARK RECONSIDERATION OF, AND RESPONSE TO, PROPOSED STATE HERITAGE REGISTRATION AOF ALBANY STATE SCHOOL GROUP (FMR) – 117-121 SERPENTINE ROAD, ALBANY DEVELOPMENT APPLICATION-TELECOMMUNICATIONS INFRASTRUCTURE-LOT 14, 43 BOTTLBRUSH ROAD, GLEDHOW CONSIDERATION OF ADOPTION OF LOCAL PLANNING SCHEME AMENDMENT-LOTS 16, 17 AND 541 MERCER ROAD AND LOTS 38, 371 AND 372 CATALINA ROAD, LANGE PLANNING AND BUILDING REPORTS NOVEMBER 2016 <b>Bush Fire Advisory Committee</b> RECEIVE THE MINUTES OF THE BFAC COMMITTEE MEETING HELD ON 24 NOVEMBER 2016 <b>Corporate Services and Finance Committee</b> FINANCIAL ACTIVITY STATEMENT-OCTOBER 2016 LIST OF ACCOUNTS FOR PAYMENT-NOVEMBER 2016	44 50 60 66 67 67 68 70
PD128 PD143 PD149 PD150 PD151 <b>BFAC</b> BFAC005 <b>CSF</b> 283 CSF284 CSF285	PROPOSED HOME BUSINESS AND FILL-LOT 355, 307-321 EMU POINT DRIVE, COLLINGWOOD PARK RECONSIDERATION OF, AND RESPONSE TO, PROPOSED STATE HERITAGE REGISTRATION AOF ALBANY STATE SCHOOL GROUP (FMR) – 117-121 SERPENTINE ROAD, ALBANY DEVELOPMENT APPLICATION-TELECOMMUNICATIONS INFRASTRUCTURE-LOT 14, 43 BOTTLBRUSH ROAD, GLEDHOW CONSIDERATION OF ADOPTION OF LOCAL PLANNING SCHEME AMENDMENT-LOTS 16, 17 AND 541 MERCER ROAD AND LOTS 38, 371 AND 372 CATALINA ROAD, LANGE PLANNING AND BUILDING REPORTS NOVEMBER 2016 <b>Bush Fire Advisory Committee</b> RECEIVE THE MINUTES OF THE BFAC COMMITTEE MEETING HELD ON 24 NOVEMBER 2016 <b>Corporate Services and Finance Committee</b> FINANCIAL ACTIVITY STATEMENT-OCTOBER 2016 LIST OF ACCOUNTS FOR PAYMENT-NOVEMBER 2016 DELEGATED AUTHORITY REPORTS	44 50 60 66 67 67 68 70 72
PD128 PD143 PD149 PD150 PD151 <b>BFAC</b> BFAC005 <b>CSF</b> 283 CSF284	PROPOSED HOME BUSINESS AND FILL-LOT 355, 307-321 EMU POINT DRIVE, COLLINGWOOD PARK RECONSIDERATION OF, AND RESPONSE TO, PROPOSED STATE HERITAGE REGISTRATION AOF ALBANY STATE SCHOOL GROUP (FMR) – 117-121 SERPENTINE ROAD, ALBANY DEVELOPMENT APPLICATION-TELECOMMUNICATIONS INFRASTRUCTURE-LOT 14, 43 BOTTLBRUSH ROAD, GLEDHOW CONSIDERATION OF ADOPTION OF LOCAL PLANNING SCHEME AMENDMENT-LOTS 16, 17 AND 541 MERCER ROAD AND LOTS 38, 371 AND 372 CATALINA ROAD, LANGE PLANNING AND BUILDING REPORTS NOVEMBER 2016 <b>Bush Fire Advisory Committee</b> RECEIVE THE MINUTES OF THE BFAC COMMITTEE MEETING HELD ON 24 NOVEMBER 2016 <b>Corporate Services and Finance Committee</b> FINANCIAL ACTIVITY STATEMENT-OCTOBER 2016 LIST OF ACCOUNTS FOR PAYMENT-NOVEMBER 2016 DELEGATED AUTHORITY REPORTS TRANSFER OF LAND TENURE-ALBANY ENTERTAINMENT	44 50 60 66 67 67 68 70
PD128 PD143 PD149 PD150 PD151 <b>BFAC</b> BFAC005 <b>CSF</b> 283 CSF284 CSF285 CSF285 CSF286	PROPOSED HOME BUSINESS AND FILL-LOT 355, 307-321 EMU POINT DRIVE, COLLINGWOOD PARK RECONSIDERATION OF, AND RESPONSE TO, PROPOSED STATE HERITAGE REGISTRATION AOF ALBANY STATE SCHOOL GROUP (FMR) – 117-121 SERPENTINE ROAD, ALBANY DEVELOPMENT APPLICATION-TELECOMMUNICATIONS INFRASTRUCTURE-LOT 14, 43 BOTTLBRUSH ROAD, GLEDHOW CONSIDERATION OF ADOPTION OF LOCAL PLANNING SCHEME AMENDMENT-LOTS 16, 17 AND 541 MERCER ROAD AND LOTS 38, 371 AND 372 CATALINA ROAD, LANGE PLANNING AND BUILDING REPORTS NOVEMBER 2016 <b>Bush Fire Advisory Committee</b> RECEIVE THE MINUTES OF THE BFAC COMMITTEE MEETING HELD ON 24 NOVEMBER 2016 <b>Corporate Services and Finance Committee</b> FINANCIAL ACTIVITY STATEMENT-OCTOBER 2016 LIST OF ACCOUNTS FOR PAYMENT-NOVEMBER 2016 DELEGATED AUTHORITY REPORTS TRANSFER OF LAND TENURE-ALBANY ENTERTAINMENT CENTRE	44 50 60 66 67 68 70 72 73
PD128 PD143 PD149 PD150 PD151 <b>BFAC</b> BFAC005 <b>CSF</b> 283 CSF284 CSF285	PROPOSED HOME BUSINESS AND FILL-LOT 355, 307-321 EMU POINT DRIVE, COLLINGWOOD PARK RECONSIDERATION OF, AND RESPONSE TO, PROPOSED STATE HERITAGE REGISTRATION AOF ALBANY STATE SCHOOL GROUP (FMR) – 117-121 SERPENTINE ROAD, ALBANY DEVELOPMENT APPLICATION-TELECOMMUNICATIONS INFRASTRUCTURE-LOT 14, 43 BOTTLBRUSH ROAD, GLEDHOW CONSIDERATION OF ADOPTION OF LOCAL PLANNING SCHEME AMENDMENT-LOTS 16, 17 AND 541 MERCER ROAD AND LOTS 38, 371 AND 372 CATALINA ROAD, LANGE PLANNING AND BUILDING REPORTS NOVEMBER 2016 <b>Bush Fire Advisory Committee</b> RECEIVE THE MINUTES OF THE BFAC COMMITTEE MEETING HELD ON 24 NOVEMBER 2016 <b>Corporate Services and Finance Committee</b> FINANCIAL ACTIVITY STATEMENT-OCTOBER 2016 LIST OF ACCOUNTS FOR PAYMENT-NOVEMBER 2016 DELEGATED AUTHORITY REPORTS TRANSFER OF LAND TENURE-ALBANY ENTERTAINMENT CENTRE NEW LEASE-TREVOR WHEATCROFT-CHEYNE ROAD, CHEYNE	44 50 60 66 67 67 68 70 72
PD128 PD143 PD149 PD150 PD151 <b>BFAC</b> BFAC005 <b>CSF</b> 283 CSF283 CSF284 CSF285 CSF285 CSF286	PROPOSED HOME BUSINESS AND FILL-LOT 355, 307-321 EMU POINT DRIVE, COLLINGWOOD PARK RECONSIDERATION OF, AND RESPONSE TO, PROPOSED STATE HERITAGE REGISTRATION AOF ALBANY STATE SCHOOL GROUP (FMR) – 117-121 SERPENTINE ROAD, ALBANY DEVELOPMENT APPLICATION-TELECOMMUNICATIONS INFRASTRUCTURE-LOT 14, 43 BOTTLBRUSH ROAD, GLEDHOW CONSIDERATION OF ADOPTION OF LOCAL PLANNING SCHEME AMENDMENT-LOTS 16, 17 AND 541 MERCER ROAD AND LOTS 38, 371 AND 372 CATALINA ROAD, LANGE PLANNING AND BUILDING REPORTS NOVEMBER 2016 <b>Bush Fire Advisory Committee</b> RECEIVE THE MINUTES OF THE BFAC COMMITTEE MEETING HELD ON 24 NOVEMBER 2016 <b>Corporate Services and Finance Committee</b> FINANCIAL ACTIVITY STATEMENT-OCTOBER 2016 LIST OF ACCOUNTS FOR PAYMENT-NOVEMBER 2016 DELEGATED AUTHORITY REPORTS TRANSFER OF LAND TENURE-ALBANY ENTERTAINMENT CENTRE NEW LEASE-TREVOR WHEATCROFT-CHEYNE ROAD, CHEYNE BEACH	44 50 60 66 67 67 68 70 72 73 78
PD128 PD143 PD149 PD150 PD151 <b>BFAC</b> BFAC005 <b>CSF</b> 283 CSF284 CSF285 CSF285 CSF286	PROPOSED HOME BUSINESS AND FILL-LOT 355, 307-321 EMU POINT DRIVE, COLLINGWOOD PARK RECONSIDERATION OF, AND RESPONSE TO, PROPOSED STATE HERITAGE REGISTRATION AOF ALBANY STATE SCHOOL GROUP (FMR) – 117-121 SERPENTINE ROAD, ALBANY DEVELOPMENT APPLICATION-TELECOMMUNICATIONS INFRASTRUCTURE-LOT 14, 43 BOTTLBRUSH ROAD, GLEDHOW CONSIDERATION OF ADOPTION OF LOCAL PLANNING SCHEME AMENDMENT-LOTS 16, 17 AND 541 MERCER ROAD AND LOTS 38, 371 AND 372 CATALINA ROAD, LANGE PLANNING AND BUILDING REPORTS NOVEMBER 2016 <b>Bush Fire Advisory Committee</b> RECEIVE THE MINUTES OF THE BFAC COMMITTEE MEETING HELD ON 24 NOVEMBER 2016 <b>Corporate Services and Finance Committee</b> FINANCIAL ACTIVITY STATEMENT-OCTOBER 2016 LIST OF ACCOUNTS FOR PAYMENT-NOVEMBER 2016 DELEGATED AUTHORITY REPORTS TRANSFER OF LAND TENURE-ALBANY ENTERTAINMENT CENTRE NEW LEASE-TREVOR WHEATCROFT-CHEYNE ROAD, CHEYNE BEACH PROPOSED RENAMING OF RESERVES 24616 AND 32688 CLIFF	44 50 60 66 67 68 70 72 73
PD128 PD143 PD149 PD150 PD151 <b>BFAC</b> BFAC005 <b>CSF</b> 283 CSF284 CSF285 CSF286 CSF286 CSF287 CSF288	PROPOSED HOME BUSINESS AND FILL-LOT 355, 307-321 EMU POINT DRIVE, COLLINGWOOD PARK RECONSIDERATION OF, AND RESPONSE TO, PROPOSED STATE HERITAGE REGISTRATION AOF ALBANY STATE SCHOOL GROUP (FMR) – 117-121 SERPENTINE ROAD, ALBANY DEVELOPMENT APPLICATION-TELECOMMUNICATIONS INFRASTRUCTURE-LOT 14, 43 BOTTLBRUSH ROAD, GLEDHOW CONSIDERATION OF ADOPTION OF LOCAL PLANNING SCHEME AMENDMENT-LOTS 16, 17 AND 541 MERCER ROAD AND LOTS 38, 371 AND 372 CATALINA ROAD, LANGE PLANNING AND BUILDING REPORTS NOVEMBER 2016 <b>Bush Fire Advisory Committee</b> RECEIVE THE MINUTES OF THE BFAC COMMITTEE MEETING HELD ON 24 NOVEMBER 2016 <b>Corporate Services and Finance Committee</b> FINANCIAL ACTIVITY STATEMENT-OCTOBER 2016 LIST OF ACCOUNTS FOR PAYMENT-NOVEMBER 2016 DELEGATED AUTHORITY REPORTS TRANSFER OF LAND TENURE-ALBANY ENTERTAINMENT CENTRE NEW LEASE-TREVOR WHEATCROFT-CHEYNE ROAD, CHEYNE BEACH PROPOSED RENAMING OF RESERVES 24616 AND 32688 CLIFF AND VIEW STREETS, KNOWN AS "COOINDA PARK"	44 50 60 66 67 67 68 70 72 73 73 78 85
PD128 PD143 PD149 PD150 PD151 <b>BFAC</b> BFAC005 <b>CSF</b> 283 CSF283 CSF284 CSF285 CSF286 CSF287	PROPOSED HOME BUSINESS AND FILL-LOT 355, 307-321 EMU POINT DRIVE, COLLINGWOOD PARK RECONSIDERATION OF, AND RESPONSE TO, PROPOSED STATE HERITAGE REGISTRATION AOF ALBANY STATE SCHOOL GROUP (FMR) – 117-121 SERPENTINE ROAD, ALBANY DEVELOPMENT APPLICATION-TELECOMMUNICATIONS INFRASTRUCTURE-LOT 14, 43 BOTTLBRUSH ROAD, GLEDHOW CONSIDERATION OF ADOPTION OF LOCAL PLANNING SCHEME AMENDMENT-LOTS 16, 17 AND 541 MERCER ROAD AND LOTS 38, 371 AND 372 CATALINA ROAD, LANGE PLANNING AND BUILDING REPORTS NOVEMBER 2016 <b>Bush Fire Advisory Committee</b> RECEIVE THE MINUTES OF THE BFAC COMMITTEE MEETING HELD ON 24 NOVEMBER 2016 <b>Corporate Services and Finance Committee</b> FINANCIAL ACTIVITY STATEMENT-OCTOBER 2016 LIST OF ACCOUNTS FOR PAYMENT-NOVEMBER 2016 DELEGATED AUTHORITY REPORTS TRANSFER OF LAND TENURE-ALBANY ENTERTAINMENT CENTRE NEW LEASE-TREVOR WHEATCROFT-CHEYNE ROAD, CHEYNE BEACH PROPOSED RENAMING OF RESERVES 24616 AND 32688 CLIFF AND VIEW STREETS, KNOWN AS "COOINDA PARK" ORDINARY COUNCIL MEETING DATES AND COMMITTEE	44 50 60 66 67 67 68 70 72 73 78
PD128 PD143 PD149 PD150 PD151 <b>BFAC</b> BFAC005 <b>CSF</b> 283 CSF284 CSF285 CSF286 CSF286 CSF287 CSF288	PROPOSED HOME BUSINESS AND FILL-LOT 355, 307-321 EMU POINT DRIVE, COLLINGWOOD PARK RECONSIDERATION OF, AND RESPONSE TO, PROPOSED STATE HERITAGE REGISTRATION AOF ALBANY STATE SCHOOL GROUP (FMR) – 117-121 SERPENTINE ROAD, ALBANY DEVELOPMENT APPLICATION-TELECOMMUNICATIONS INFRASTRUCTURE-LOT 14, 43 BOTTLBRUSH ROAD, GLEDHOW CONSIDERATION OF ADOPTION OF LOCAL PLANNING SCHEME AMENDMENT-LOTS 16, 17 AND 541 MERCER ROAD AND LOTS 38, 371 AND 372 CATALINA ROAD, LANGE PLANNING AND BUILDING REPORTS NOVEMBER 2016 <b>Bush Fire Advisory Committee</b> RECEIVE THE MINUTES OF THE BFAC COMMITTEE MEETING HELD ON 24 NOVEMBER 2016 <b>Corporate Services and Finance Committee</b> FINANCIAL ACTIVITY STATEMENT-OCTOBER 2016 LIST OF ACCOUNTS FOR PAYMENT-NOVEMBER 2016 DELEGATED AUTHORITY REPORTS TRANSFER OF LAND TENURE-ALBANY ENTERTAINMENT CENTRE NEW LEASE-TREVOR WHEATCROFT-CHEYNE ROAD, CHEYNE BEACH PROPOSED RENAMING OF RESERVES 24616 AND 32688 CLIFF AND VIEW STREETS, KNOWN AS "COOINDA PARK"	44 50 60 66 67 67 68 70 72 73 73 78 85

CSF291	PARTIAL SURRENDER, EXTENSION AND VARIATION OF LEASE	99
	AND CONSENT DEEDS-ELECTRICITY GENERATION AND	
	RETAIL CORPORATION T/A SYNERGY-ALBANY AND	
	GRASMERE WIND FARM LEASES	
CSF292	ELECTED MEMBER ATTENDANCE AT INTERSTATE	108
	CONFERENCE-CITIES 4.0 SUMMIT	
CSF293	APPOINTMENT OF EXECUTIVE DIRECTOR DEVELOPMENT	110
	SERVICES	
AR	Audit & Risk Committee	
AR023	AR023: CRIME AND CORRUPTION COMMISSION – SHIRE OF	114
AI\025	DOWERIN REPORT	
AR028	AR028: ANNUAL REPORT 2015/2016, AUDITORS REPORT FOR	118
	THE YEAR ENDING 30 JUNE 2016 & ANNUAL GENERAL	
	MEETING OF ELECTORS	
WS	Works and Services Committee	
WS119	BULK WASTE COLLECTION 2016-17	123
00119	BUER WASTE COLLECTION 2010-17	125
14/04/00		407
WS120	C16023 MUELLER STREET RECONSTRUCTION TENDER	127
WS120 <b>14</b> .	C16023 MUELLER STREET RECONSTRUCTION TENDER	127 132
	NEW BUSINESS OF AN URGENT NATURE INTRODUCED BY	
14.	NEW BUSINESS OF AN URGENT NATURE INTRODUCED BY DECISION OF COUNCIL Nil	
14. 15.	NEW BUSINESS OF AN URGENT NATURE INTRODUCED BY DECISION OF COUNCIL Nil MOTIONS OF WHICH PREVIOUS NOTICE HAS BEEN GIVEN	132
<b>14.</b> <b>15.</b> 15.1	NEW BUSINESS OF AN URGENT NATURE INTRODUCED BYDECISION OF COUNCIL NilMOTIONS OF WHICH PREVIOUS NOTICE HAS BEEN GIVENNOTICE OF MOTION BY COUNCILLOR PRICE	132 132
<b>14.</b> <b>15.</b> 15.1 <b>16.</b>	NEW BUSINESS OF AN URGENT NATURE INTRODUCED BY         DECISION OF COUNCIL Nil         MOTIONS OF WHICH PREVIOUS NOTICE HAS BEEN GIVEN         NOTICE OF MOTION BY COUNCILLOR PRICE         REPORTS OF CITY OFFICERS Nil	132 132 132 135
14.         15.         15.1         16.         17.	NEW BUSINESS OF AN URGENT NATURE INTRODUCED BY         DECISION OF COUNCIL Nil         MOTIONS OF WHICH PREVIOUS NOTICE HAS BEEN GIVEN         NOTICE OF MOTION BY COUNCILLOR PRICE         REPORTS OF CITY OFFICERS Nil         MEETING CLOSED TO PUBLIC	132 132 132 135
14.         15.         15.1         16.         17.	NEW BUSINESS OF AN URGENT NATURE INTRODUCED BY         DECISION OF COUNCIL Nil         MOTIONS OF WHICH PREVIOUS NOTICE HAS BEEN GIVEN         NOTICE OF MOTION BY COUNCILLOR PRICE         REPORTS OF CITY OFFICERS Nil         MEETING CLOSED TO PUBLIC         HOST BID 2017 WA REGIONAL TOURISM CONFERENCE -	132 132 132 135
14.         15.1         16.         17.         ED045	NEW BUSINESS OF AN URGENT NATURE INTRODUCED BY         DECISION OF COUNCIL Nil         MOTIONS OF WHICH PREVIOUS NOTICE HAS BEEN GIVEN         NOTICE OF MOTION BY COUNCILLOR PRICE         REPORTS OF CITY OFFICERS Nil         MEETING CLOSED TO PUBLIC         HOST BID 2017 WA REGIONAL TOURISM CONFERENCE -         CONFIDENTIAL	132 132 132 135
14.         15.1         16.         17.         ED045	NEW BUSINESS OF AN URGENT NATURE INTRODUCED BY DECISION OF COUNCIL NilMOTIONS OF WHICH PREVIOUS NOTICE HAS BEEN GIVENNOTICE OF MOTION BY COUNCILLOR PRICEREPORTS OF CITY OFFICERS NilMEETING CLOSED TO PUBLICHOST BID 2017 WA REGIONAL TOURISM CONFERENCE - CONFIDENTIALPARTIAL SURRENDER, EXTENSION AND VARIATION OF LEASE	132 132 132 135
14.         15.1         16.         17.         ED045	NEW BUSINESS OF AN URGENT NATURE INTRODUCED BY DECISION OF COUNCIL Nil         MOTIONS OF WHICH PREVIOUS NOTICE HAS BEEN GIVEN         NOTICE OF MOTION BY COUNCILLOR PRICE         REPORTS OF CITY OFFICERS Nil         MEETING CLOSED TO PUBLIC         HOST BID 2017 WA REGIONAL TOURISM CONFERENCE - CONFIDENTIAL         PARTIAL SURRENDER, EXTENSION AND VARIATION OF LEASE AND CONSENT DEEDS-ELECTRICITY GENERATION AND	132 132 132 135
14.         15.1         16.         17.         ED045	NEW BUSINESS OF AN URGENT NATURE INTRODUCED BY         DECISION OF COUNCIL Nil         MOTIONS OF WHICH PREVIOUS NOTICE HAS BEEN GIVEN         NOTICE OF MOTION BY COUNCILLOR PRICE         REPORTS OF CITY OFFICERS Nil         MEETING CLOSED TO PUBLIC         HOST BID 2017 WA REGIONAL TOURISM CONFERENCE -         CONFIDENTIAL         PARTIAL SURRENDER, EXTENSION AND VARIATION OF LEASE         AND CONSENT DEEDS-ELECTRICITY GENERATION AND         RETAIL CORPORATION T/A SYNERGY-ALBANY AND	132 132 132 135
14. 15. 15.1 16. 17. ED045 CSF291	NEW BUSINESS OF AN URGENT NATURE INTRODUCED BY         DECISION OF COUNCIL Nil         MOTIONS OF WHICH PREVIOUS NOTICE HAS BEEN GIVEN         NOTICE OF MOTION BY COUNCILLOR PRICE         REPORTS OF CITY OFFICERS Nil         MEETING CLOSED TO PUBLIC         HOST BID 2017 WA REGIONAL TOURISM CONFERENCE -         CONFIDENTIAL         PARTIAL SURRENDER, EXTENSION AND VARIATION OF LEASE         AND CONSENT DEEDS-ELECTRICITY GENERATION AND         RETAIL CORPORATION T/A SYNERGY-ALBANY AND         GRASMERE WIND FARM LEASES - CONFIDENTIAL	132 132 132 135
14. 15. 15.1 16. 17. ED045 CSF291	NEW BUSINESS OF AN URGENT NATURE INTRODUCED BY DECISION OF COUNCIL NilMOTIONS OF WHICH PREVIOUS NOTICE HAS BEEN GIVENNOTICE OF MOTION BY COUNCILLOR PRICEREPORTS OF CITY OFFICERS NilMEETING CLOSED TO PUBLICHOST BID 2017 WA REGIONAL TOURISM CONFERENCE - CONFIDENTIALPARTIAL SURRENDER, EXTENSION AND VARIATION OF LEASE AND CONSENT DEEDS-ELECTRICITY GENERATION AND RETAIL CORPORATION T/A SYNERGY-ALBANY AND GRASMERE WIND FARM LEASES - CONFIDENTIALAPPOINTMENT OF EXECUTIVE DIRECTOR DEVELOPMENT	132 132 132 135

#### 1. DECLARATION OF OPENING

<u>6:00:06 PM</u> The Mayor declared the meeting open.

#### 2. PRAYER AND ACKNOWLEDGEMENT OF TRADITIONAL LAND OWNERS

"Heavenly Father, we thank you for the peace and beauty of this area. Direct and prosper the deliberations of this Council for the advancement of the City and the welfare of its people. Amen."

*"We would like to acknowledge the Noongar people who are the Traditional Custodians of the Land.* 

We would also like to pay respect to Elders both past and present".

#### 3. RECORD OF APOLOGIES AND LEAVE OF ABSENCE

Mayor	D Wellington
Councillors:	
Breaksea Ward	R Hammond
Breaksea Ward	P Terry
Frederickstown Ward	G Stocks
Frederickstown Ward	C Dowling
Kalgan Ward	J Price
Kalgan Ward	B Hollingworth
Vancouver Ward	J Shanhun
Vancouver Ward	N Mulcahy
West Ward	A Goode JP
West Ward	S Smith
Yakamia Ward	A Moir
Yakamia Ward	R Sutton
Staff:	
Chief Executive Officer	A Sharpe
Executive Director Corporate Services	M Cole
Acting Executive Director Development	
Services	P Camins
Executive Director Commercial Services	C Woods
Executive Director Works and	
Services	M Thomson
Executive Manager Community Services	A Cousins
Meeting Secretary	J Williamson
Apologies: Nil.	

#### 4. DISCLOSURES OF INTEREST

Name	Report Item Number	Nature of Interest
Councillor Terry	ED043	<b>Impartiality.</b> The nature of the interest being that Councillor Terry is a member of the Albany Mountain Bike Club. Councillor Terry remained in the Chamber and participated in the discussion and vote for this item.
Councillor Terry	CSF292	<b>Financial.</b> The nature of the interest being that Councillor Terry is the elected member to which the item relates. Councillor Terry left the Chamber and was not present during the discussion and vote for this item.

#### 5. **REPORTS OF MEMBERS**

#### 6:01:42 PM Councillor Sutton

Summary of key points:

• Councillor Sutton congratulated staff and Councillors on a busy and successful year, and wished all a Merry Christmas and Happy New Year.

### 6:02:27 PM Councillor Mulcahy

Summary of key points:

- Stated that the Mayor and all Councillors were entitled to share their personal opinions on matters of public interest.
- Thanked her children for their love and support over the past year.

#### <u>6:05:03 PM</u> Councillor Price Summary of key points:

• Thanked the Kalgan ward community for their ongoing support.

#### 6:05:35 PM Councillor Terry Summary of key points:

- Expressed concern over the number of road fatalities in the region in 2016.
- Important that more funding for regional roads and road trauma was essential, and extra policing on our roads.

#### <u>6:06:55 PM</u> Councillor Hammond Summary of key points:

• Pleased to serve on a strong and cohesive Council and looked forward to 2017.

#### <u>6:07:25 PM</u> Mayor's Report

The Mayor gave a brief summary of engagements undertaken on behalf of Council since the November Ordinary Council Meeting.

#### 6. RESPONSE TO PREVIOUS PUBLIC QUESTIONS TAKEN ON NOTICE Nil

#### 7. PUBLIC QUESTION TIME

# <u>6:09:11 PM</u> Ms Tammy Stone, 88 Hillman Street, Albany Summary of key points:

• Ms Stone addressed Council in support of ED043: Albany Heritage Park Trails Concept Plan Adoption.

# <u>6:12:22 PM</u> Mr David Marshall, 35 Wakefield Crescent, Albany Summary of key points:

• Mr Marshall addressed Council in support of ED043: Albany Heritage Park Trails Concept Plan Adoption.

#### <u>6:15:44 PM</u> Ms Mavis Jones, 8 Warden Place, Spencer Park Summary of key points:

• Ms Jones addressed Council regarding the Centennial Park Sporting Precinct redevelopment. Ms Jones tabled address is detailed at Appendix A.

#### <u>6:19:04 PM</u> Ms Harriet Paterson, 47 Innes Street, Albany Summary of key points:

- Ms Paterson addressed Council regarding ED043: Albany Heritage Park Trails Concept Plan Adoption. Ms Paterson also asked the following questions which were taken on notice:
  - How will parking be managed given the small amount of parking currently available at the beginning of the trails, and how will this affect surrounding residents?
  - With an increased number of people visiting the mounts and parking around the entry points will the crime rate increase?
  - Can the City guarantee the safety of walkers on the dual use paths?
  - $\circ$   $\:$  If a walker is hit by a cyclist who is going to be responsible for the medical bills?
  - Will this increase public liability premiums for the City and will this be passed on to the ratepayers?
  - If cyclists are injured will this increase the premiums?
  - Who will bear the cost of repairing erosion and damage to the tracks?
- A response will be provided to Ms Paterson and that response will be included in the agenda for the February 2017 Ordinary Council Meeting.

#### <u>6:23:25 PM</u> Mr Stephen Hopper, 23 La Perouse Court, Goode Beach Summary of key points:

- Mr Hopper addressed Council regarding ED043: Albany Heritage Park Trails Concept Plan Adoption. Heritage Trails.
- Mr Hopper requested that Council defer adopting the concept plan to allow further investigation and consultation to be undertaken.

#### <u>6:26:52 PM</u> Mr Bede Harold, 315 Emu Point Drive, Collingwood Park Summary of key points:

• Mr Harold addressed Council regarding PD128: Proposed Home Business and Fill-Lot 355, 307-321 Emu Point Drive, Collingwood Park.

#### 6:29:39 PM Ms Maureen Cremin, Willyung Summary of key points:

- Ms Cremin addressed Council regarding ED043: Albany Heritage Park Trails Concept Plan Adoption.
- Ms Cremin's tabled address is detailed at Appendix A. This tabled address contained a number of questions which were taken on notice. Responses to these questions will be included in the agenda for the February 2017 Ordinary Council Meeting.

#### 6:33:08 PM Mr Don Dufty, 6 Lunar Rise, McKail

#### Summary of key points:

- Mr Dufty addressed Council in support for Ms Mavis Jones' comments regarding the Centennial Park Sporting Precinct redevelopment.
- In addition, Mr Dufty suggested to Council that it reinstate a Seniors Committee to discuss issues relevant to a growing number of seniors resident in Albany.

#### 6:37:25 PM Ms Jessica Waldron, Little Grove Summary of key points:

• Ms Waldron addressed Council in support of ED043: Albany Heritage Park Trails Concept Plan Adoption.

#### <u>6:41:28 PM</u> Mr Chris Idle, Mount Melville, on behalf of Mountain Bike Club (President) Summary of key points:

• Mr Idle addressed Council in support of ED043: Albany Heritage Park Trails Concept Plan Adoption.

#### <u>6:45:19 PM</u> Mr Frank Liva, 307-321 Emu Point Drive, Collingwood Park Summary of key points:

 Mr Liva addressed Council regarding PD128: Proposed Home Business and Fill-Lot 355, 307-321 Emu Point Drive, Collingwood Park.

#### <u>6:48:52 PM</u> Mrs Kelly Liva, 307-321 Emu Point Drive, Collingwood Park Summary of key points:

- Mrs Liva addressed Council regarding PD128: Proposed Home Business and Fill-Lot 355, 307-321 Emu Point Drive, Collingwood Park.
- Mrs Liva expressed to Council the personal distress her family had suffered due to comments and behaviours by members of the community as a result of the subject application.

# 6:52:33 PM Ms Sophie Adeline 73a Minor Road, Orana Summary of key points:

• Ms Adeline addressed Council in support of ED043: Albany Heritage Park Trails Concept Plan Adoption.

#### <u>6:53:29 PM</u> Ms Terri Strong, Parade Street, Albany Summary of key points:

- Addressed Council regarding CSF288: Proposed Renaming of Reserves 24616 and 32688 Cliff and View Streets, Known as "Cooinda Park".
- Ms Strong requested that should the park be renamed that the City return the original name sign to her as the sign was constructed by her son.

<u>6:54:29 PM</u> There being no further speakers the Mayor declared Public Question Time Closed.

#### 8. APPLICATIONS FOR LEAVE OF ABSENCE Nil.

#### 9. PETITIONS AND DEPUTATIONS Nil

#### 10. CONFIRMATION OF MINUTES

#### RESOLUTION

VOTING REQUIREMENT: SIMPLE MAJORITY

MOVED: COUNCILLOR STOCKS SECONDED: COUNCILLOR SMITH

THAT the minutes of the Ordinary Council Meeting held on 24 October 2016, as previously distributed, be CONFIRMED as a true and accurate record of proceedings.

CARRIED 13-0

#### RESOLUTION VOTING REQUIREMENT: SIMPLE MAJORITY

MOVED: COUNCILLOR MOIR SECONDED: COUNCILLOR HOLLINGWORTH

THAT the minutes of the Special Council Meeting held on 29 November 2016, as previously distributed, be CONFIRMED as a true and accurate record of proceedings. CARRIED 13-0

#### 11. **PRESENTATIONS** Nil

#### 12. UNRESOLVED BUSINESS FROM PREVIOUS MEETINGS

### ED042: REGIONAL EVENTS SPONSORSHIP - 2017

Proponent :	City of Albany
Report Prepared By :	Events Team Leader (A Leahy)
Responsible Officer(s) :	Executive Manager Community Services (A Cousins)
	A 1

**Responsible Officer's Signature:** 

U. lacenn

#### STRATEGIC IMPLICATIONS

- 1. This strategy directly relates to the following elements from the Community Strategic Plan Albany 2023 and the Corporate Business Plan 2014-2018.
  - a. **Key Theme:** 1. Smart Prosperous and Growing.
  - b. Strategic Objectives:
    - 1.2 To strengthen our region's economic base.
    - 1.3 To develop and promote Albany as a unique and sought after destination.

#### c. Strategies:

- 1.2.2. Economic Diversity
- 1.3.1. Events Management
- 1.3.2. Tourism Destination

#### In Brief:

• Review and endorse the proposed Regional Event Sponsorship Assessment Panel recommendations.

#### RECOMMENDATION

ED042: RESOLUTION VOTING REQUIREMENT: SIMPLE MAJORITY

MOVED: COUNCILLOR SUTTON SECONDED: COUNCILLOR GOODE

That Council ENDORSE the Regional Event Sponsorship Assessment Panel recommendations as outlined in Paragraph 16 – Table 1 of this report.

CARRIED 13-0

ED042: COMMITTEE RECOMMENDATION

MOVED: COUNCILLOR GOODE SECONDED: MAYOR WELLINGTON

That the Responsible Officer Recommendation be ADOPTED.

CARRIED 7-0

#### ED042: RESPONSIBLE OFFICER RECOMMENDATION

That Council ENDORSE the Regional Event Sponsorship Assessment Panel recommendations as outlined in Paragraph 16 – Table 1 of this report.

#### BACKGROUND

- 2. The City of Albany's Regional Events Sponsorship program is designed to attract and support the staging of Regional Events that are Regional economic drivers for the Albany destination.
- 3. A Regional Special Event is defined as possessing the capability to attract significant numbers of visitors from outside the region and is more than just a local festival; it must possess substantial drawing power.
- 4. Council allocated \$65,000 in its 2016-2017 Budget for the Regional Events Sponsorship program.
- 5. Council also allocated \$10,000 in its 2016-2017 Budget for Taste Great Southern run by Denmark Tourism Inc. Denmark Tourism Inc. were invited to apply for funding through the Regional Events Sponsorship program.

#### DISCUSSION

#### Program Overview

- 6. The Regional Events Sponsorship Program 2016 objectives include:
  - a. Generate additional tourism income by increasing visitor expenditure in the Albany region (economic impact);
  - b. Involve and inspire the local community (social benefits);
  - c. Attract media coverage that will help to raise the profile of Albany as a visitor destination (media impact).
- 7. The Regional Event Sponsorship program is a competitive funding application process. The sponsorship criteria and application processes follow a similar format to the State Government's Regional Events Scheme Program administered by Tourism Western Australia. Applicants are encouraged to also apply for Tourism Western Australia RES funding.
- 8. Events must be held between 1 January 2017 and 31 December 2017. Applications for Regional Events Sponsorship were open between August 2016 and October 2016.
- 9. Events that are funded by Council are required to enter into a Contractual Agreement with the City inclusive of post-event acquittals, project reports and milestone payments where relevant.

#### <u>Assessment</u>

- 10. Applicants for Regional Events Sponsorship were asked to discuss their proposals with relevant City Officers before applying. This assisted applicants to shape their proposed activities to the funding and event sponsorship criteria, and gave guidance to applicants who did not meet the eligibility criteria.
- 11. Applications were evaluated by City Officers using an event assessment tool developed to measure an event's potential impact across economic value, destination promotion, timing, strategic fit with City objectives, sustainability, growth, administrative capacity, social and community benefits.
- 12. The assessment tool scored each event across nine variables based on the written applications submitted with a total maximum score of 132 points. The assessment tool used inputs as supplied by each applicant via the written submissions. These inputs have been assumed correct for the purposes of assessment. Each applicant will be required to provide evidence post-event to substantiate the respective claims and this will influence future funding applications.
- 13. A Regional Events Sponsorship Assessment panel then reviewed all applications. The assessment panel comprised Mayor Wellington, Councillor Goode, Councillor Hollingworth and Councillor Shanhun.

- 14. A total of seven (7) applications for Regional Events Sponsorship were received for funding requests totalling \$122,000 with \$65,000 available for allocation. Noting that:
  - a. An additional \$10,000 is allocated in the Budget for Taste Great Southern;
  - b. Cycling Eventures, organisers of the Amazing Albany Bike Race submitted a variation to their original 15/16 RES application which resulted in their funding being split over the 15/16 and 16/17 financial years. \$10,000 of the \$20,000 they were paid was refunded in the current financial year and will be carried forward and redistributed to them for the 16/17 Amazing Albany Bike Race. As a result, they have not applied for funding through the 16/17 sponsorship program.
- 15. The panel recommended supporting seven (7) of the seven (7) applications.

#### Panel Recommendations

16. A summary of applications recommended for funding is outlined in Table 1.

	Event	Event Type	Panel Comments	Amount Requested	Panel Recommendation
1	Albany Mountain Bike Club: Southern MTB	Extreme Sports Event: Mountain biking Mountain bike event. Revision of Urban Down Hill.	Supported subject to provision of documents required through the events approval process - commencing six months prior to the event (inclusive of community engagement plan).	\$20,000	\$20,000
2.	Taste Great Southern	Culture Event Four week series of culinary events, highlighting local produce.	Supported subject to provision of documents required through the events approval process (inclusive of community engagement plan), and a program plan demonstrating vendors and suppliers secured for the event.	\$20,000	\$20,000
3.	Albany Speedway Club: Australian Super Sedan Title	Motorsport Event National speedway event.	Supported contingent on a sponsorship benefits package articulating City naming rights allocation.	\$20,000	\$10,000
4.	ArtsSouth WA: Southern Art and Craft Trail	Arts/Culture Event Art and Craft trail across Great Southern.	Supported contingent on a sponsorship benefits package articulating higher profile recognition than previous years.	\$12,000	\$8,000
5.	Adventurethon Australia: Adventurethon Albany	Extreme Sports Event Multisport Adventure Race.	Supported subject to provision of documents required through the events approval process - commencing six months prior to the event (inclusive of community engagement plan).	\$20,000	\$3,000
6.	Albany Kart Club WA State Open Kart Championships	Motorsport Event Statewide karting event.	Supported, and request naming rights in line with club's sponsorship package if available.	\$20,000	\$5,000
7.	Albany & Denmark Hinterland Orienteering Club: Albany Trail Run	Community Sport Event Trail running event.	Supported subject to provision of documents required through the events approval process - commencing six months prior to the event (inclusive of community engagement plan)	\$10,000	\$5,000
			Totals	\$122,000	\$71,000

#### Table 1 - Regional Events Sponsorship – Assessment Panel Recommendations

17. The Albany Mountain Bike Club and Taste Great Southern have requested in-kind support over and above their cash sponsorship applications. All in-kind requests will be addressed within final Contract Agreements and subject to Council endorsed operational budgets.

#### **GOVERNMENT & PUBLIC CONSULTATION**

18. Not applicable.

#### STATUTORY IMPLICATIONS

19. Nil.

#### POLICY IMPLICATIONS

20. Approval of Regional Events Sponsorship funding recommendations is required by Council.

#### **RISK IDENTIFICATION & MITIGATION**

21. The risk identification and categorisation relies on the City's Enterprise Risk & Opportunity Management Framework.

Risk	Likelihood	Consequence	Risk Analysis	Mitigation
<b><u>Reputation:</u></b> Funding recommendations not endorsed may result in negative feedback from the community and/or applicants.	Unlikely	Minor	Low	A Rigorous application and assessment process has been applied to ensure Council has confidence in assessment panel funding recommendations.
Reputation: Negative feedback from applicants declined for funding	Possible	Minor	Medium	Communicate the justification and reasoning to unsuccessful applicants.

#### FINANCIAL IMPLICATIONS

- 22. Management and oversight of funding and event sponsorship is undertaken using existing staff resources within the Community Services Team, within existing allocated budgets.
- 23. Council has allocated \$65,000.00 for Regional Events Sponsorship in 2016/17.
- 24. Council has allocated \$10,000.00 for Taste Great Southern in 2016/2017.

#### LEGAL IMPLICATIONS

25. Nil.

#### **ENVIRONMENTAL CONSIDERATIONS**

26. Nil.

#### ALTERNATE OPTIONS

27. Council could make alternative recommendations for funding including substitute dollar amounts for recommended applicants.

#### SUMMARY CONCLUSION

- 28. The process for Regional Event Sponsorship Application Assessment is considered transparent and equitable.
- 29. It is recommended that the Responsible Officers recommendation be endorsed.

Consulted References	:-	Local Government Act 1995	
		Council adopted budget 2016/2017 Resolution CSF255	
File Number (Name of Ward)	:	(All Wards)	
Previous Reference	•••	OCM 24/11/2015 Resolution ED025	

### ED043: ALBANY HERITAGE PARK TRAILS CONCEPT PLAN ADOPTION

-	City of Albany Draft Albany Heritage Park Trails Concept Plan Albany Heritage Park Trails Concept Plan Community Engagement report Combined written public submissions Online submission results
Report Prepared By: Responsible Officer: :	Travel Smart Officer (C Beck)
Responsible Officer's Signature:	Elaab.

#### STRATEGIC IMPLICATIONS

1. The rationalization, consolidation and construction of new trails in the Albany Heritage Park (AHP), was identified as the priority project in the City of Albany's Trail Hub Strategy adopted in 2015 after significant community consultation.

The project is linked to key strategic documents as follows:

#### Community Strategic Plan Albany 2023

- a. Key Theme: Smart, Prosperous & Growing
  - **Strategic Objective:** 1.3 To develop and promote Albany as a unique and sought after visitor destination.
  - **Strategic Initiative:** 1.3.1 Encourage, support and deliver significant events that promote our region
  - **Strategic Initiative:** 1.3.2 Promote the Albany region as a south after and iconic tourism destination.
- b. Key Theme: 4. A Sense of Community
  - **Strategic Objective:** 4.2 To create interesting places, spaces and events that reflect our community's identity, diversity and heritage
  - **Strategic Objective:** 4.3 To develop and support a healthy inclusive and accessible community.

#### City of Albany Economic Development Strategy

- a. **Strategic Objective 3:** To develop and promote Albany as a unique and sought after visitor destination.
  - **Tourism Infrastructure Strategy 3.2:** Complete the Trails and Cycle Strategies and commence the development of infrastructure to a level that the City becomes a nationally and internationally recognized Cycle City and Trails destination capable of hosting events and attracting visitors.
  - **Strategy Focus:** The City of Albany to develop effective Cycling and Trails Strategies

In Brief:

• To seek Council endorsement of the Albany Heritage Park Trails Concept Plan

ED043

#### RECOMMENDATION

## 7:01:47 PMCouncillor Price left the Chamber7:03:05 PMCouncillor Price returned to the Chamber

#### ED043: RESOLUTION VOTING REQUIREMENT: SIMPLE MAJORITY

MOVED: COUNCILLOR TERRY SECONDED: COUNCILLOR SMITH

That Council ADOPT the Albany Heritage Park Trails Concept Plan subject to:

- 1. Acknowledging the community submissions and working closely with the respondents during the detailed design phase.
- 2. Consideration of the recommendations of the Albany Natural Reserves Strategy during the detailed design phase for each trail.
- 3. Consideration of the recommendations of the AHP Aboriginal Heritage Survey during the detailed design phase for each trail.

CARRIED 11-2

#### **Record of Vote**

Against the Motion: Councillors Price and Hammond

ED043: COMMITTEE RECOMMENDATION

MOVED: COUNCILLOR TERRY SECONDED: MAYOR WELLINGTON

That the Responsible Officer Recommendation be ADOPTED.

CARRIED 7-0

#### ED043: RESPONSIBLE OFFICER RECOMMENDATION

That Council ADOPT the Albany Heritage Park Trails Concept Plan subject to:

- 1. Acknowledging the community submissions and working closely with the respondents during the detailed design phase.
- 2. Consideration of the recommendations of the Albany Natural Reserves Strategy during the detailed design phase for each trail.
- 3. Consideration of the recommendations of the AHP Aboriginal Heritage Survey during the detailed design phase for each trail.

#### BACKGROUND

- 2. In 2015, after approximately 2 years of significant community consultation, Council adopted the City of Albany Trails Hub Strategy 2015-2016 with the vision:
  - to allow Albany to become one of Australia's primary trails destinations; and
  - for Albany to become a World Class Trails Tourism Hub situated around high quality trail systems, supported by a complete package of hospitality and visitor services set within our unique natural landscape.
- 3. The strategy identified seven key projects for the City to work towards developing Albany as a Trails Tourism Hub.
- 4. The highest priority of these projects was determined to be the rationalization, consolidation and construction of new trails in the Albany Heritage Park (AHP), located at Mt Clarence and Mt Adelaide, based on the sites proximity to the City Centre, good opportunities for multiple user groups, and high deliverability (minimum constraints around land tenue, multiple land managers etc.).

- 5. Based on the above vision and priorities Consultants, Common Ground Trails, were commissioned in 2015 to develop a draft concept plan for the area that included:
  - Identify, where logical, separate trails for different user groups;
  - Purpose designed single track and single direction trails to guide users to their appropriate trail;
  - Alignments that are based on the ground conditions, not necessarily the current trail alignments;
  - Multiple access points to the trail system;
  - Trail connections focused on connecting the City Centre and Albany Harbour path;
  - Mountain bike trails (20-25km) circumnavigating Mt Adelaide and Mt Clarence ensuring they do not conflict with heritage areas and interpretive trails;
  - Walking based trails focused on Mt Clarence capitalizing on the unique landform and connection to the city; and
  - Interpretive walking trails around the National ANZAC Centre, Royal Princess Fortress and Lower Forts enhancing the heritage theme of the area.
- 6. To achieve the desired outcome the Consultants with support from the City have undertaken extensive community consultation with key Government Agencies (Dept. of Parks & Wildlife etc.), community interest groups and interested individuals. In addition, three community forums were held, an online survey to gain input in the initial stages received over 250 submissions and the most recent community comment period again received over 250 submissions.
- 7. The draft concept plan has now been completed and is presented to Council for consideration.

#### DISCUSSION

- 8. The rationalization, consolidation and construction of new trails in the Albany Heritage Park (AHP), was identified as the priority project in the City of Albany's Trail Hub Strategy adopted in 2015 after significant community consultation.
- 9. Adopting a Concept Plan for the development of recreational trails in the AHP is an important step in ensuring the development of a well-planned trails network that will provide for a wide range of different community members and visitors while ensuring the protection of the areas environmental and heritage values.
- 10. Trails tourism is one of the fastest growing tourism markets worldwide with emerging outdoor recreational activities such as Trail Running and Mountain Biking also experiencing rapid growth. (Both are rapidly growing in Albany).
- 11. Event tourism is another rapidly growing sector with Albany set to host a number of events such as Adventurethon & Sufferfest planned for early next year. The trails network proposed in the concept plan has been designed to be suitable as a venue for a wide range of future outdoor recreation events/activities.
- 12. After initial community input in July 2016 the consultant presented a draft plan that closely met the objective of 20-25km of Mountain Bike trails. However due to further consultation identifying the granite outcrops at the north west of the area as having significant Noongar Cultural values and an area on the north side of the AHP between Hay & Sussex St's being of higher importance as habitat for Western Ringtail Possums the two "blue" mountain bike loop trails in these areas were removed.

- 13. This has resulted in the final plan being presented not meeting the initial target (20-25km) for mountain bike only trails but providing a balanced plan that provides approximately 1.5 hours of walk only trail (5.8km), 1 hours riding on single use mountain bike trail (12.6km) and 20.4km of shared use trail.
- 14. Prior to any on ground construction of trails in the AHP, the City will need to undertake detailed planning of each trail including conducting a number of targeted environmental (flora & fauna) and cultural heritage (Noongar) surveys to secure appropriate approvals such as clearing permits.
- 15. The City is currently developing its Natural Reserves Strategy and many of the internal staff involved have contributed to both this document and the AHP Trails Concept Plan to ensure the two documents are well linked and complimentary. The current draft of the Natural Reserves Strategy (which is likely to be presented to Council in February) is supportive of a well-designed, constructed and maintained network of trails in the AHP.
- 16. Although numerous community members have raised concerns regarding new trails spreading Phytophthora Dieback, a survey by a qualified Dieback Interpreter has found that due to high levels of previous recreational use and management access during all weather conditions, the AHP is already highly infected with Dieback. Further, any small areas of un-infested native vegetation are categorised as 'unprotectable' due to the large number of uncontrollable spread via human use (walkers, vehicles and riders). This has been confirmed through verbal consultation with other Dieback experts and confirmed by DPaW in their submission, in which the Department recommends the area be used to educate visitors about this significant ecological threat and how it is spread.
- 17. Adopting the AHP Trails Concept Plan will allow the City to approach a range of funding bodies to secure funds for the implementation of the trails network.
- 18. Development of a well designed and constructed trails network in the AHP will assist in addressing some current issues such as visitor safety associated with different user groups using the same trails that are not designed or constructed to standards appropriate for shared use and the ongoing issue of illegal trail construction resulting from the trails not meeting the requirements of current users.
- 19. Once constructed the City will look to engage with interested groups such as the Albany Mountain Bike Club to implement trail maintenance strategies similar to those used by the Kalamunda Mountain Bike Collective to maintain the trails in that location to reduce ongoing maintenance costs and burden to the community.

#### **GOVERNMENT & PUBLIC CONSULTATION**

20. See attached Community Consultation Report.

#### STATUTORY IMPLICATIONS

21. Nil

#### POLICY IMPLICATIONS

22. The development of the AHP Trails Concept Plan is the highest priority project in the City of Albany Trails Hub Strategy adopted by Council in 2015.

#### **RISK & OPPORUNITY DENTIFICATION & MITIGATION**

23. The risk identification and categorisation relies on the City's Enterprise Risk & Opportunities Management Framework.

Risk	Likelihood	Consequence	Risk Analysis	Mitigation
<b>Environment</b> – small amounts of environmental impacts will occur during trail construction/maintenance	Almost certain	Minor	High	All appropriate environmental surveys to be undertaken during the detailed design stage to minimise disturbance to the most significant environmental values (DRF etc.) Trail alignments to avoid known or identified significant environmental values. Approvals from DER etc. to be secured. Trails no longer required to be
<b>Peoples Health and</b> <b>Safety</b> – Failure to implement a well- designed trail network will lead to ongoing possibility of collision between Mountain Bike riders and walkers due to current trails not meeting appropriate standards	Possible	Major	High	rehabilitated. Implement the well designed and constructed trails recommended in the concept plan to reduce the likelihood of collision.
<b>Reputational</b> Failure to implement the Trails Hub Strategy to address the current environmental impacts of the poorly designed, constructed and maintained trails network – regular complaints are currently received.	Almost certain	Minor	High	Implement the well designed and constructed trails recommended in the concept plan to provide a more sustainable trails network that reduces current environmental impacts.
Lost Opportunity Failure to implement projects to develop & upgrade trails will impact on the COA ability to attract and retain a range of outdoor activity events that utilise trails. Therefore failing to add to the diversity of recreation and tourism options available in Albany	Almost certain	Moderate	High	Continue to implement the upgrading and establishment of a trails network suitable to assist in attracting and retaining a range of events in Albany.

#### FINANCIAL IMPLICATIONS

- 24. There are no financial implications relating to adopting the AHP Trails Concept Plan. However, without adopting the AHP Trails Concept Plan, the City will be ineligible to seek funds for the rationalization, consolidation and construction of new trails in the Albany.
- 25. Future implementation of the plan will be subject to securing of external funds and allocation of funds in the City's future budgets.
- 26. Implementation of well designed and constructed trails as well as engagement with community groups utilising the trails to provide volunteer assistance is predicted to reduce future maintenance costs on the trails.

#### LEGAL IMPLICATIONS

#### 27. Nil

#### ENVIRONMENTAL CONSIDERATIONS

- 28. A number of environmental concerns were raised by the community during the community consultation process and have been or will be addressed as follows:
  - Phytophthora Dieback a survey by a qualified Dieback Interpreter has found that due to the high level of previous recreational use and management access during all weather conditions the AHP is already highly infected with Dieback and any small areas of un-infested native vegetation are categorised as "unprotectable" due to the large number of uncontrollable human spread vectors (walkers, vehicles and riders). This has been confirmed through verbal consultation with other Dieback experts and confirmed by DPaW in their submission where they recommend the area be used to educate visitors about this major ecological threatening process.
  - Carnaby, Baudin's Black Cockatoo & Red-tailed Black Cockatoo DPaW's advice is that it is unlikely that the trails will have an impact on cockatoos roosting or foraging habitat and that DPaW is happy to see that there will be large areas retained without trails that these species can move to if disturbed.
  - Western Ring-tailed Possum (WRP) There is no known research indicating trails will
    impact on this species which although the area has had significant recreational use
    over many years is found over much of the AHP. DPaW has recommended that a WRP
    monitoring program is established as part of the construction of the Demonstration
    Mountain Bike Trail (currently under construction) to help guide the implementation of
    future trails. The City has engaged a suitable consultant and this monitoring trial has
    commenced in early November 2016.
  - Rare Flora According to the DPaW data sets and advice that has been used as an underlying principle for the development of the proposed trails there is only one species of threatened flora (*Caladenia harringtoneae*) in the AHP along with a number of other priority flora species. To secure the appropriate clearing permits during the detailed design phase of the project a qualified Botanist will need to be engaged to do a targeted flora survey of the final proposed trail alignments. Where threatened or priority flora is identified through this process trail alignments will be modified to minimise impacts on the flora.

#### ALTERNATE OPTIONS

- 29. Council could determine to not adopt the concept plan and not modify the current use of the AHP trails by the wide range of community groups. This would result in:
  - ongoing visitor risk issues and possible injury to AHP visitors associated with walkers, Trail Runners and Mountain Bike riders all using trails that have not be constructed to suitable standards for shared use.
  - Ongoing environmental impacts such as erosion associated with Mountain Bikers (and walkers) using trails that are too steep and do not have appropriate water management incorporated in to the trail design.
  - Ongoing issues with trying to identify suitable courses for outdoor recreation events that do not impact significantly on other park users.
- 30. Adopt a modified Concept Plan that would stage the construction of trails in the AHP adopt a Stage 1 Plan including Trails 1, 2, 3 and 4.

#### SUMMARY CONCLUSION

- 31. The AHP Trails Concept Plan is consistent with the Albany Trails Hub Strategy Adopted in 2015 and meets the key criteria identified in the plan and provide to the Consultant in the project brief.
- 32. The AHP Trails Concept Plan has been developed with significant community consultation.
- 33. If adopted, the AHP Trails Concept Plan will see the project move into the detailed design phase at which time a range of detailed targeted environmental and cultural heritage surveys will be undertaken to ensure significant values are protected and further community consultation will be undertaken at this time
- 34. Implementation of the AHP Trails Concept Plan will be subject to securing external fund and funds via City of Albany future budgets.

Consulted References	:	
File Number (Name of Ward)	:	(All Wards)
Previous Reference	•••	

# ED044: CITY OF ALBANY PARKING & PARKING FACILITIES (AMENDMENT) LOCAL LAW 2012 – AIRPORT METERED PARKING

Land Description	:	Assess No: A160418, A160404, A64802 Albany Regional Airport Drome WA 6330
Proponent	:	City of Albany
Owner	:	City of Albany
Report Prepared by	:	Manager Governance & Risk (S Jamieson)
		Manager Tourism Development and Services (M Bird)
Responsible Officer	:	Executive Director Commercial Services (C Woods)
Responsible Officer's Signature:	:	Elizado,

#### STRATEGIC IMPLICATIONS

- 1. This item relates to the following elements of the City of Albany Strategic Community Plan 2023 and Corporate Business Plan 2014-2018:
  - a. **Key Themes**: 5 Civic Leadership.
  - b. **Strategic Objectives**: 5.1 To establish and maintain sound business and governance structures.
  - c. **Strategic Initiative**: 5.1.2 Develop informed and transparent decision making processes that meet our legal obligations.

#### In Brief:

• Make a determination under the City of Albany Parking & Parking Facilities Local Law 2012 (as amended), which will result in a determination of metered parking at the Albany Regional Airport.

#### Purpose & Effect:

- **Purpose**: Provide metered paid parking at the Albany Regional Airport.
- Effect: Parking at the Albany Regional Airport will now be subject to parking fees.

#### Prescribed Metered Parking Zone:

• Follows this report.

#### RECOMMENDATION

#### ED044: RESOLUTION VOTING REQUIREMENT: ABSOLUTE MAJORITY

MOVED: COUNCILLOR MULCAHY SECONDED: COUNCILLOR DOWLING

THAT Council:

(1) APPROVE the following determination under the City of Albany Parking & Parking Facilities Local Law 2012:

Determination: Metered Parking Zone – Albany Regional Airport

- (i) A person is prohibited from parking a motor vehicle (which includes motorcycles) from parking in the Albany Regional Airport without a valid ticket.
- (ii) Persons must park in the designated prescribed area (as detailed in the report).
- (iii) This determination will come into effect 1 January 2017.
- (2) AUTHORISES the Chief Executive Officer to authorise persons to administer the Albany Regional Metered Parking Zone and immediate surrounds under the Parking and Parking Facilities Local Law 2012.
- (3) NOTE that Council adopted in the 2016/2017 Annual Financial Budget the following fees and charges:
  - Long term parking (first 4 hours free) vehicles, motorcycles per day or part thereof \$8.80 per day (GST inclusive); and
  - Lost parking validation parking ticket: \$49.50

CARRIED 13-0 ABSOLUTE MAJORITY

ED044: COMMITTEE RECOMMENDATION

MOVED: COUNCILLOR HAMMOND SECONDED: COUNCILLOR TERRY

THAT the Responsible Officer Recommendation be ADOPTED.

CARRIED 7-0

#### ED044: RESPONSIBLE OFFICER RECOMMENDATION

THAT Council:

(1) APPROVE the following determination under the City of Albany Parking & Parking Facilities Local Law 2012:

Determination: Metered Parking Zone – Albany Regional Airport

- i. A person is prohibited from parking a motor vehicle (which includes motorcycles) from parking in the Albany Regional Airport without a valid ticket.
- ii. Persons must park in the designated prescribed area (as detailed in the report).
- iii. This determination will come into effect 1 January 2017.
- (2) AUTHORISES the Chief Executive Officer to authorise persons to administer the Albany Regional Metered Parking Zone and immediate surrounds under the Parking and Parking Facilities Local Law 2012.
- (3) NOTE that Council adopted in the 2016/2017 Annual Financial Budget the following fees and charges:
  - Long term parking (first 4 hours free) vehicles, motorcycles per day or part thereof \$8.80 per day (GST inclusive); and
  - Lost parking validation parking ticket: \$49.50

#### BACKGROUND

- 2. Currently parking at the airport is free and unlimited.
- 3. Council may by resolution constitute, determine and vary and also indicate by signs metered spaces and metered parking zones in accordance with the City's Parking and Parking Facilities Local Law 2012.

#### DISCUSSION

- 4. It is standard practice for airports to charge for long term parking.
- 5. The intent is to charge patrons who leave vehicles in the carpark for extended periods.

#### Fees & Charges:

- 6. The first four hours is free to encourage patrons to be dropped off and greeted.
- 7. Daily charge rates of \$8.80 (including GST).

#### Ticketing:

- 8. The car park will operate as a park and display.
- 9. The car park fees will be used to improve the car park facilities (CCTV, security patrols etc.).
- 10. The airport is an expensive asset to maintain and a user pays approach is considered the best approach to ensure long term upkeep with least financial impact on ratepayers.
- 11. The current free parking and no time limitations is placing pressure on the availability of public parking spaces and often forces some travellers to park their vehicles on grass verges.
- 12. Paid parking will dampen parking demand and allow better management of the public parking areas while avoiding the need to undertake significant additional capital cost to expand the parking infrastructure.
- 13. The \$8.80 day rate is one of the cheapest paid parking rates of Western Australia's regional airports.

#### **GOVERNMENT & PUBLIC CONSULTATION**

- 14. Airport user and stakeholder were informed prior to the City of Albany's budget adoption.
- 15. The determination will be published in local media and will come into effect from 1 January 2017.

#### STATUTORY IMPLICATIONS

- 16. Clause 6.1 of the City's Local Government Parking & Parking Facilities Local Law 2012 (as amended) stipulates inter alia:
  - *"6.1 Determination of metered zones*
  - (1) The local government may by resolution constitute, determine and vary and also indicate by signs, metered spaces and metered zones.
  - (2) In respect of metered spaces and metered zones the local government may by resolution determine, and may indicate by signs—
    - (a) permitted times and conditions of parking depending on and varying with the locality;
    - (b) classes of vehicles which are permitted to park;
    - (c) the amount payable for parking; and
    - (d) the manner of parking."
- 17. Local Government Act 1995, section 5.42 states, in part:

"5.42 Delegations of some powers and duties to CEO (1) ...a local government may delegate\* to the CEO the exercise of any of its powers or the discharge of any of its duties"

18. Voting Requirement: Absolute Majority.

#### POLICY IMPLICATIONS

- 19. There is no specific Council policy position.
- 20. Current instrument of delegation being:

2016:044 - PARKING, TRAFFIC MANAGEMENT, BUS SHELTERS & SEATS (Amendments to Parking Schemes)

does not extend to metered parking.

#### **RISK IDENTIFICATION & MITIGATION**

21. The risk identification and categorisation relies on the City's Enterprise Risk Management Framework.

Risk	Likelihoo	Consequenc	Risk	Mitigation
	d	е	Analysis	
Business Operation: Indiscriminate long term parking at the airport will result in current parking facilities requiring to be expanded	Almost certain	Moderate	High	Proceed with recommended determination under the City's Local Law, to allow Council Officers to provide public education and enforcement if necessary.
1	ortunity to offse	et cost of providin	g and improv	ving long term car parking at airport.

#### FINANCIAL IMPLICATIONS

- 22. Costs for installation of signage and closing of access to the water using physical barriers will be funded, as required per site, within the airport reserves budget.
- 23. Any signage installed will be placed on the City's register for capital maintenance and replacement.
- 24. Council approved metered parking at the Albany Regional Airport as part of the Annual Budget Adoption in 2015/2016.

#### LEGAL IMPLICATIONS

25. Determinations under the Local Government Parking and Parking Local Law 2012 (as amended) is prescribed at clause 6.1.

#### ENVIRONMENTAL CONSIDERATIONS

26. Not applicable to this report.

#### ALTERNATE OPTIONS

- 27. Council may resolve to:
  - Not support the determination; or
  - Support the determination with modification.

#### SUMMARY CONCLUSION

28. Support of the proposed determination under the local law will allow staff implement metered parking at the Albany Regional Airport.

Consulted References	:	City of Albany Local Government Parking and Parking
		Facilities Local Law 2012 (as amended).
File Number (Name of Ward)	:	(All Wards) – Albany Regional Airport
Previous Reference	:	Budget Adoption 2016/2017 and 2015/2016.



#### **AIRPORT PARKING PLAN (SCHEME)**

MINUTES - 13/12/2016

ED044

### ED045: HOST BID 2017 WA REGIONAL TOURISM CONFERENCE

- : City of Albany
  - Host Town Expression of Interest
- : Manager Tourism Development Services (M Bird)
- : Executive Director Commercial Services (C Woods)

Responsible Officer's Signature:

Doch

#### CONFIDENTIAL

It is recommended that if discussion is required in regards to details contained within the Confidential Report, that the matters are discussed behind closed doors, in accordance with section 5.23(2)(c) & (e)(ii) of the Local Government Act 1995, being: a contract which may be entered into and information that has commercial value.

#### STRATEGIC IMPLICATIONS

- 1. This strategy directly relates to the following elements from the Community Strategic Plan Albany 2023 and the Corporate Business Plan 2014-2018.
  - a. Key Theme: 1. Smart Prosperous and Growing.
  - b. Strategic Objectives:
    - **1.2** To strengthen our region's economic base.
    - **1.3** To develop and promote Albany as a unique and sought after destination.
  - c. Strategies:
    - **1.2.2.** Strengthen our economy by support by supporting business innovation and diversity
    - **1.3.1.** Encourage, support and deliver significant events that promote our region.
    - **1.3.2.** Promote the Albany region as a sough after and iconic tourism destination.

#### In Brief:

- The City has the opportunity to bid to host the 2017 WA Regional Tourism Conference to be held in regional Western Australia in September 2017.
- Officers are seeking Council endorsement to submit a host destination bid.

<u>8:34:06 PM</u>

#### RESOLUTION VOTING REQUIREMENT: SIMPLE MAJORITY

MOVED: COUNCILLOR SUTTON SECONDED: COUNCILLOR DOWLING

THAT the meeting move behind closed doors to discuss the following items:

ED045: Host Bid 2017 WA Regional Tourism Conference. CSF293: Appointment of Executive Director

CARRIED 13-0

#### <u>9:03:11 PM</u>

#### RESOLUTION VOTING REQUIREMENT: SIMPLE MAJORITY

#### MOVED: COUNCILLOR STOCKS SECONDED: COUNCILLOR GOODE

THAT the meeting come out from behind closed doors.

CARRIED 13-0

#### RECOMMENDATION

Following discussion regarding the actual contribution amount from the City of Albany to the Host Bid, it was agreed that while the total contribution from the Lower Great Southern Economic Alliance would be \$15,000, the City would only be required to contribute \$10,000. The remaining \$5,000 would be contributed by Shire of Plantagenet and Shire of Denmark.

The Committee Recommendation was amended accordingly.

ED045: RESOLUTION VOTING REQUIREMENT: ABSOLUTE MAJORITY

MOVED: COUNCILLOR SMITH SECONDED: COUNCILLOR SUTTON THAT Council:

- (1) NOTE that the Lower Great Southern Economic Alliance will submit a bid for Albany to Host the 2017 WA Regional Tourism Conference.
- (2) APPROVE the Chief Executive Officer to secure partner funding and other contributions in support of the competitive host bid proposal and APPROVE the City of Albany contribution up to \$10,000 (ex GST).

CARRIED 11-2 ABSOLUTE MAJORITY

#### Record of Vote

Against the Motion: Councillors Goode and Price

ED045: COMMITTEE RECOMMENDATION

MOVED: COUNCILLOR TERRY SECONDED: COUNCILLOR STOCKS

THAT the Responsible Officer Recommendation be ADOPTED.

CARRIED 6-1

#### Record of Vote

Against the Motion: Councillor Goode

ED045: RESPONSIBLE OFFICER RECOMMENDATION

THAT Council:

- (1) NOTE that the Lower Great Southern Economic Alliance will submit a bid for Albany to Host the 2017 WA Regional Tourism Conference.
- (2) APPROVE the Chief Executive Officer to secure partner funding and other contributions in support of the competitive host bid proposal and APPROVE the City of Albany contribution up to \$15,000 (ex GST).

ED045

#### BACKGROUND

- 2. The WA Tourism Conference has been held successfully in Perth for the past two years as a collaboration between Tourism Council WA, Caravan Industry Association WA and Visitor Centres WA.
- 3. The 2016 event held in Perth attracted more than 400 conference delegates.
- 4. In 2017 the WA Tourism Conference will be held in regional WA providing the host destination the opportunity to showcase the region to members of the state wide tourism industry.
- 5. The 2017 conference program is held over 3 days and is tentatively planned for 11-13 September 2017.
- 6. Conference organisers Tourism Council WA are now seeking Expressions of Interest to host the 2017 WA Regional Tourism Conference, through a competitive bid process.
- 7. City officers are seeking endorsement from Council to submit a host destination bid.

#### DISCUSSION

- 8. The Host Town Expression of Interest document outlines the host town requirements. As a minimum the host destination is required to supply;
  - a. \$20,000 cash sponsorship,
  - b. All costs covered for the Welcome Function hosted by the City Council,
  - c. Free of charge venue hire plus approximately \$5,000 in-kind sponsorship,
  - d. A letter showing support and commitments from City Council,
  - e. Assistance with approaching suitable accommodation providers,
  - f. Assistance with coordinating local sponsorships,
  - g. Arrangement of local familiarisation for delegates to showcase the region, and
  - h. Assistance with transfers.
- 9. A preliminary host bid budget is included under Financial Implications section of this report and in order to meet the minimum host destination requirements will cost an estimated \$46,109.
- 10. In return the host town will receive a range of benefits including platinum level sponsorship to attend the conference and other benefits. (*See attachment for full listing*).
- 11. Business events have been identified as a major opportunity for growth for the region as part of the Tourism Development Strategy currently being finalised for the Lower Great Southern Economic Alliance.
- 12. Business event visitors are estimated to spend \$564 per person per night in a destination when attending events such as conferences. This is twice the average spend estimate for both holiday and leisure and sports event visitors (source: Perth Convention Bureau). Business event visitors are considered a high yield market segment to target and can provide a strong ROI for a host destination.
- 13. The Host Town Expression of Interest (EOI) document estimates hosting this business event could be worth in excess of \$500,000 to the local economy.
- 14. The Economic Alliance partners are supportive of this host bid opportunity and it is proposed the City of Albany will submit the host destination proposal on behalf of the Lower Great Southern Economic Alliance.
- 15. The City recently partnered with regional stakeholders to host the 2016 Sustainable Economic Growth in Regional Australia (SEGRA) conference in Albany in October 2016. The local SEGRA planning committee included representatives from the City of Albany, Great Southern Development Commission, Regional Development Australia Great Southern, Albany Chamber of Commerce and Industry, and neighbouring Shires including Denmark and Plantagenet. This event attracted 350 delegates and is a similar size event to the proposed WA Regional Tourism Conference.

#### ED045

- 16. It is proposed to use the same local SEGRA committee planning framework as part of the bid proposal to host the 2017 WA Regional Tourism Conference and partners have endorsed this approach.
- 17. Funding to host the event will be sourced from the Lower Great Southern Economic Alliance members, other regional partners and leftover funds from the SEGRA event local committee.
- 18. Bid documents must be submitted no later than 2 December 2016 and due to this short lead time not all partner funding commitments can be confirmed prior to submitting the application.
- 19. This paper recommends that the City of Albany financial contribution not exceed \$15,000.

#### **GOVERNMENT & PUBLIC CONSULTATION**

20. The City of Albany partnered with a large number of local agencies as part of the local planning committee for the 2016 SEGRA event. This committee supports the proposed bid, has agreed to allocate leftover funds and to use a similar governance structure for this host event bid.

#### STATUTORY IMPLICATIONS

21. Nil.

#### POLICY IMPLICATIONS

22. Nil

#### **RISK IDENTIFICATION & MITIGATION**

23. The risk identification and categorisation relies on the City's <u>Enterprise Risk & Opportunity</u> <u>Management Framework</u>.

Risk	Likelihood	Consequence	Risk Analysis	Mitigation
<i>Financial.</i> The final financial commitment required to host the 2017 event could exceed the City's initial expectations.	Possible	Moderate	Medium	<ul> <li>Council to limit financial exposure to a maximum of \$15,000.</li> <li>City officers to seek alternative funding bodies.</li> </ul>
<b>Reputational.</b> Public and business sector criticism may result if the City of Albany does not attempt to secure host rights for 2017 event.	Likely	Moderate	High	• City to submit a host bid for the 2017 event.
<b>Reputational –</b> City fails to secure 2017 host rights.	Possible	Moderate	Medium	<ul> <li>City of Albany to submit a competitive and value for money host bid proposal.</li> </ul>

#### FINANCIAL IMPLICATIONS

24. City staff have prepared a preliminary host event budget based on the minimum requirements as outlined in the Host Town Expression of Interest.

Requested

15,000.00

20,000.00

\$

\$

MEETING		
Income	Conf	irmed
Lower Great Southern Economic Alliance	\$	-
Partner contributions (GSDC, ACCI, RDAGS, others)	\$	-
Leftover partner funds SEGRA	\$	-
Total	\$	-

	· ·		· ·	-,		
Leftover partner funds SEGRA	\$	-	\$	12,000.00		
						Total
Total	\$	-	\$	47,000.00	\$	47,000.00
Expenses	C	onfirmed	U	nconfirmed		
Host cash sponsorship	\$	20,000.00	\$	-		
Welcome function - assume 150 pax	\$	6,750.00	\$	-		
Venue hire AEC 3 days @ \$2953	\$	8,859.00	\$	-		
Venue inkind sponsorship (catering, AV, transport)	\$	5,000.00	\$	-		
Local transfers	\$	-	\$	3,500.00		
Local famil tours coordination	\$	-	\$	500.00		
PCO pre-confernece site visit - travel and accommodation	\$	-	\$	1,500.00		
						Total
Total	\$	40,609.00	\$	5,500.00	\$	46,109.00
IOtal	Ş	40,009.00	Ş	5,500.00	Ş	40,109.

- 25. If approved, the City's financial commitment (maximum level of \$15,000) to be allocated in the 2017/18 financial year. At this stage no requested partner funding has been confirmed.
- 26. Management and oversight of funding and event contractual deliverables for the 2017 event would be undertaken using existing staff resources within the Commercial Services Directorate and normal operational budgets.

#### LEGAL IMPLICATIONS

27. Nil.

#### ENVIRONMENTAL CONSIDERATIONS

28. Nil.

#### ALTERNATE OPTIONS

**Option 1:** Submit a host event bid proposal that is less than the minimum requirements as stated in the Host Town Expression of Interest document.

**<u>Comment</u>**: This will reduce the potential hosting cost for the event however is highly likely that host rights will not accepted as part of the competitive bid process.

**Option 2:** Enter into negotiations for 2017 host based on a greater amount than the stated minimum requirements and prepare a stronger bid proposal.

<u>Comment</u>: This is a higher cost option to Council however a value judgment must be made with regard to what is an appropriate contribution of Council resources to host this event.

#### SUMMARY CONCLUSION

- 29. Securing the host town rights got the 2017 WA Regional Tourism Conference will achieve a City strategic deliverable to identify iconic events that provide community and economic benefits.
- 30. It is recommended Council make a provisional allocation of up to \$15,000 in the 2017/18 budget as its maximum cash contribution to be offered to Tourism Council WA as part of its host rights bid submission.
- 31. This amount will be used to underwrite a total bid package based on partner contributions still to be confirmed.
- 32. If other partner contributions are not achieved, the City will scale back the proposed additional event components.

Consulted References	:	City of Albany Major and Regional Events Strategy 2014-17
File Number (Name of Ward)	•••	All Wards
Previous Reference	•••	Nil

### ED046: ALBANY REGIONAL AIRPORT – RETIREMENT OF INSTRUMENT LANDING SYSTEM (ILS)

Responsible Officer's Signatu	re:	E Darb,
Responsible Officer	:	Executive Director Commercial Services (C Woods)
Report Prepared by	:	Manager Tourism Development and Services (M Bird)
Owner	:	City of Albany
Proponent	:	City of Albany
Land Description	:	Albany Regional Airport Drome WA 6330

#### STRATEGIC IMPLICATIONS

- 1. This item relates to the following elements of the City of Albany Strategic Community Plan 2023 and Corporate Business Plan 2014-2018:
  - a. **Key Themes**: 2. Clean, Green & Sustainable
  - b. **Strategic Objectives**: 2.2 To maintain and renew city assets in a sustainable manner.
  - c. **Strategic Initiative**: 2.2.1 The maintenance, servicing and renewal of City's assets are environmentally and financially sustainable.

#### In Brief:

• City officers are seeking Council endorsement to authorise the retirement of the Instrument Landing System (ILS) at Albany Regional Airport.

#### RECOMMENDATION

ED046: RESOLUTION VOTING REQUIREMENT: SIMPLE MAJORITY

MOVED: COUNCILLOR HAMMOND SECONDED: COUNCILLOR SUTTON

THAT Council NOTE:

- (1) That the Instrument Landing System (ILS) at Albany Regional Airport is unserviceable and will be decommissioned.
- (2) That this capability is currently not required at the Albany Regional Airport; however new navigations aids will be implemented following consultation with airport users and other key stakeholders.

CARRIED 13-0

#### ED046: COMMITTEE RECOMMENDATION

MOVED: COUNCILLOR STOCKS SECONDED: COUNCILLOR HAMMOND

THAT the Responsible Officer Recommendation be ADOPTED.

CARRIED 7-0

#### ED046: RESPONSIBLE OFFICER RECOMMENDATION

THAT Council NOTE:

- (1) That the Instrument Landing System (ILS) at Albany Regional Airport is unserviceable and will be decommissioned.
- (2) That this capability is currently not required at the Albany Regional Airport; however new navigations aids will be implemented following consultation with airport users and other key stakeholders.

#### BACKGROUND

- 2. The Instrument Landing System (ILS) is an internationally normalized system for navigation of aircrafts upon the final approach for landing in conditions of limited or reduced visibility (i.e. heavy rain and/or very low cloud).
- 3. In short, aircraft require a visual sighting of the runway before attempting to land and the ILS allows aircraft a lower ceiling level to gain visibility of the airstrip, 280ft versus 500ft thereby improving the chance of landing in poor weather. An ILS will not guarantee a landing in all weather.
- 4. The initial installation of the ILS at Albany Regional Airport was in year 2001.
- 5. There are only two ILS in WA, Perth Airport and Albany Regional Airport.
- 6. The current system has reached the end of its design life, is currently not working and requires an estimated \$160,000 to repair.
- 7. The annual maintenance costs for the ILS are \$200,000 and this has been increasing as the equipment continues to age.
- 8. The City commissioned 2 reports for the replacement of the current ILS system. The first report "ILS Assessment for Albany Airport" was prepared by the current equipment maintenance provider Air Services Australia and estimated a \$3.3m cost to replace the current system with a new ILS version. The second report "ILS Feasibility Analysis" prepared by Keston Technologies and outlined the cost benefits for maintaining and eventually replacing the ILS at Albany Regional Airport.

#### DISCUSSION

- 9. The main benefits of the ILS are improved safety and reliability via increasing the ability of aircraft to land at Albany Airport during poor weather conditions.
- 10. The Keston report estimates that 155 aircraft per year use the system to aid in landing at Albany Airport.
- 11. There is very limited information on actual ILS use and the real economic benefit to be delivered so difficult to evaluate a serious cost-benefit.
- 12. Landing fee income from flying schools using Albany predominantly for the ILS has fallen significantly over the past 3 years.
- 13. The justification for retention of the ILS is largely from a safety perspective however a range of new and cheaper navigation aids are now available and considered better alternatives.
- 14. Annual maintenance costs for the past 5 years range from \$173k to \$205k pa with \$213k allocated for 16/17.
- 15. The current RPT provider Regional Express (Rex) has provided written feedback that the ILS is not required for their services at Albany Regional Airport.
- 16. The Royal Flying Doctor Service (RFDS) has provided written feedback advising that they support the City's decision to retire the current ILS and to not replace.
- 17. The City has advised ILS maintenance service provider Air Services Australia not to repair the current ILS.

#### **GOVERNMENT & PUBLIC CONSULTATION**

18. The City consulted with Regional Express, the Royal Flying Doctor Service, charter flight operators, Perth based flying schools, Air services Australia, and the WA State Government Aviation section of the Department of Transport. All of the above support the City's recommendation to retire the ILS at Albany Airport.

#### STATUTORY IMPLICATIONS

19. Nil

#### POLICY IMPLICATIONS

20. Nil

#### **RISK IDENTIFICATION & MITIGATION**

- 21. The risk identification and categorisation relies on the City's Enterprise Risk & Opportunity Management Framework.
- 22. No immediate risks in regards to this report have been identified.

Risk	Likelihood	Consequence	Risk	Mitigation
			Analysis	
Reputation. Negative	Possible	Moderate	Medium	Clearly communicate the
public safety perception may result if new				rational. Note: Both Royal Flying Doctor
navigations aids are not				Service and Rex have advised
procured to replace the				that the capability is not
current system.				required at this time.

#### FINANCIAL IMPLICATIONS

- 23. Annual maintenance costs for ILS over the past 5 years range from \$173k to \$205k pa with \$213k allocated for 16/17.
- 24. The ILS is currently not working and if repaired would cost in the order of \$160,000.
- 25. Council approving the retirement of the ILS will avoid these annual maintenance, immediate repair and the future \$3.3m replacement costs.

#### LEGAL IMPLICATIONS

26. Nil

#### ENVIRONMENTAL CONSIDERATIONS

27. Nil

#### ALTERNATE OPTIONS

28. Not applicable. Noting the purpose of this report is to inform Council on the rationale of an operational business decision.

#### SUMMARY CONCLUSION

- 29. The ILS at Albany Regional Airport has reached the end of its design life.
- 30. Current users and airport stakeholders support the City's recommendation to retire the current system.
- 31. Retirement of the ILS will avoid significant, immediate repair and ongoing costs.

Consulted References	:	ILS Assessment for Albany Airport – Air Services Australia
		ILS Feasibility Analysis – Keston Technologies
File Number (Name of Ward)	:	(All Wards) – Albany Regional Airport
Previous Reference	:	

# PD128: PROPOSED HOME BUSINESS AND FILL – LOT 355, 307-321 EMU POINT DRIVE, COLLINGWOOD PARK

Land Description Proponent Owner Business Entity Name	:	Lot 355, 307-321 Emu Point Drive, Collingwood Park F G Liva F G Liva and K J Liva N/A
Directors Attachments	:	<ol> <li>Area Plan</li> <li>Site Plan</li> <li>Farthworka Plan</li> </ol>
Supplementary Information & Councillor Workstation	:	<ol> <li>Earthworks Plan</li> <li>Schedule of submissions</li> <li>Copy of submissions</li> </ol>
Report Prepared by Responsible Officer	:	Senior Planning Officer (A Bott) Executive Director Development Services (D Putland)
Responsible Officer's Signature	):	Pai

## STRATEGIC IMPLICATIONS

- 1. Council is required to exercise its quasi-judicial function in this matter.
- 2. When exercising its discretion in relation to planning matters, the pertinent strategic document is the *Albany Local Planning Strategy*.
- 3. The proposal is consistent with the strategic directions identified in the *Albany Local Planning Strategy*.



Maps and Diagrams:

## In Brief:

- Council is asked to consider a development application for a Home Business and Fill at Lot 355, 307-321 Emu Point Drive, Collingwood Park.
- The application was advertised for public comment and referred to surrounding landowners in writing.
- Thirteen letters of objection have been received from nearby residents. The objections primary relate to concerns over traffic, amenity impacts and environmental impacts.
- The application was originally deferred at the June Planning Committee and was consequently withdrawn from the agenda pending a review of the application.
- The originally proposed dam has consequently been removed from the application. The proponent has also engaged an engineer and prepared an earthworks plan for the subject lot.
- Staff recommend that Council approve the proposed development, subject to conditions.

## RECOMMENDATION

PD128: RESOLUTION (ALTERNATE MOTION BY COUNCILLOR HOLLINGWORTH) VOTING REQUIREMENT: SIMPLE MAJORITY

MOVED: COUNCILLOR HOLLINGWORTH SECONDED: COUNCILLOR MULCAHY

THAT Council resolves to ISSUE a notice of determination granting development approval, subject to the following conditions, for a Home Business and Fill at Lot 355, 307-321 Emu Point Drive, Collingwood Park:

Conditions:

(1) Prior to occupancy of use, unless varied by a condition of approval or a minor amendment to the satisfaction of the City of Albany, all development shall occur in accordance with the stamped, approved plans as amended via conditions 9-12.

(2) Earthworks and management of stormwater drainage shall be undertaken in accordance with the earthworks plan, including proposed levels.

(3) Surface water management shall be undertaken to ensure that the vehicle storage area is suitably drained and sealed.

(4) All vehicle wash-downs shall be undertaken off-site at the appropriate commercial facilities and there shall be no direct discharges from the vehicle storage area.

(5) No servicing of vehicles shall be undertaken on the premises.

(6) A landscaping plan detailing the size, species and location of trees/shrubs shall be submitted for approval in writing and implemented to the satisfaction of the City of Albany.
(7) All landscaped areas shall be maintained as per the approved landscaping plan(s) to the satisfaction of the City of Albany.

(8) Crossover(s) shall be constructed to the specifications, levels and satisfaction of the City of Albany.

(9) The existing Crossover to the north east shall be used for passenger vehicles and all vehicle movements associated with the approved Home Business use, with any required modifications to the existing crossover construction modified to the specifications of the City of Albany.

(10) The crossover to the south west of Lot 4 shall have use restricted to passenger vehicles and residential uses only.

(11) The crossover and driveway to the south west shall be constructed at least 6 metres away from lot 4 and this 6m area shall be appropriately landscaped in accordance with Condition 7 above.

(12) Truck parking and other equipment associated with the Home Business use shall be restricted to the North Eastern rear corner of Lot 355 outside the 10m exclusion and battered area.

Advice:

A 'Permit for Vehicle Crossover Construction' from the City of Albany is required prior to any work being carried out within the road reserve, which shall be in accordance with drawing nos. 97024 1/3 – 97024 3/3 (refer to the City of Albany's Subdivision and Development Guidelines).

(13) The level of noise emanating from the premises shall not exceed that prescribed in the Environmental Protection Act 1986, and the Environmental Protection (Noise) Regulations 1997.

(14) The development hereby approved shall not prejudicially affect the amenity of the neighbourhood by, but not limited to, the emission of noise, vibration, smell, smoke or dust.

(15) No preparation of bitumen shall be undertaken on the premises.

(16) Prior to the commencement of development, the developer must complete an "acid sulphate soils self-assessment form"; if required as a result of the self-assessment, an acid sulphate soils report and an acid sulphate soils management plan shall be submitted to the Department of Environment Regulation (DER) for the assessment.

\*Advice: DER may determine that an acid sulphate soils management plan is required to be submitted for their approval and implemented accordingly.

(17) There shall be no storage of construction materials or dumping of construction waste (including asphalt) on the premises; materials associated with the Home Business Use, being sand, gravel, stone, or other natural materials must not exceed 3 cubic metres in volume and must be bunded.

Record of Vote

Against the Motion: Councillors Sutton, Shanhun, Smith, Dowling and Terry.

## **Councillor Reason:**

- The City of Albany seeks to encourage small business enterprise.
- This use can be permitted by the City in this zone under certain conditions and those conditions must be complied with by the small business operator.
- In order to protect the amenity of lot 4, conditions 9-12 have been introduced.

## **Officer Comment:**

The proposed conditions will reduce the impact on the residents of lot 4. Staff consider this to be a good compromise, allowing the development and the use, but reducing the impact on the neighbour's amenity.

PD128: COMMITTEE RECOMMENDATION VOTING REQUIREMENT: SIMPLE MAJORITY

That Council resolves to REFUSE the development application for a Home Business and Fill at Lot 355, 307-321 Emu Point Drive, Collingwood Park.

CARRIED 8-5

## PD128: RESOLUTION (ALTERNATE MOTION BY COUNCILLOR SUTTON) MOVED: COUNCILLOR SUTTON

SECONDED: COUNCILLOR GOODE

That Council resolves to REFUSE the development application for a Home Business and Fill at Lot 355, 307-321 Emu Point Drive, Collingwood Park.

CARRIED:5-0

**Reason:** Compatibility of the development in the area and the significant effect on the amenity of the area.

PD128: RESPONSIBLE OFFICER RECOMMENDATION

THAT Council resolves to ISSUE a notice of determination granting development approval, subject to the following conditions, for a Home Business and Fill at Lot 355, 307-321 Emu Point Drive, Collingwood Park:

Conditions:

- (1) Prior to occupancy of use, unless varied by a condition of approval or a minor amendment to the satisfaction of the City of Albany, all development shall occur in accordance with the stamped, approved plans dated (*\*insert date\**).
- (2) Earthworks and management of stormwater drainage shall be undertaken in accordance with the earthworks plan, including proposed levels
- (3) Surface water management shall be undertaken to ensure that the vehicle storage area is suitably drained and sealed.
- (4) All vehicle wash-downs shall be undertaken off-site at the appropriate commercial facilities and there shall be no direct discharges from the vehicle storage area.
- (5) No servicing of vehicles shall be undertaken on the premises.
- (6) A landscaping plan detailing the size, species and location of trees/shrubs shall be submitted for approval in writing and implemented to the satisfaction of the City of Albany.
- (7) All landscaped areas shall be maintained as per the approved landscaping plan(s) to the satisfaction of the City of Albany.
- (8) The new crossover(s) shall be constructed to the specifications, levels and satisfaction of the City of Albany.

Advice:

A 'Permit for Vehicle Crossover Construction' from the City of Albany is required prior to any work being carried out within the road reserve, which shall be in accordance with drawing nos. 97024 1/3 – 97024 3/3 (refer to the City of Albany's Subdivision and Development Guidelines).

- (9) The level of noise emanating from the premises shall not exceed that prescribed in the Environmental Protection Act 1986, and the Environmental Protection (Noise) Regulations 1997.
- (10) The development hereby approved shall not prejudicially affect the amenity of the neighbourhood by, but not limited to, the emission of noise, vibration, smell, smoke or dust.
- (11) No preparation of bitumen shall be undertaken on the premises.
- (12) There shall be no storage of construction materials or dumping of construction waste (including asphalt) on the premises.

## BACKGROUND

- 4. Local Planning Scheme No. 1 was gazetted on 28 April 2014 and consists of the Scheme Text and the Scheme Maps. The Scheme divides the Local Government district into zones to identify areas for particular uses and identifies land reserved for public purposes. Most importantly, the Scheme controls the types of uses and development allowed in different zones. There are particular controls included for heritage and special control areas. The Scheme Text also sets out the requirements for planning approval, enforcement of the Scheme provisions and nonconforming uses.
- 5. The subject lot lies to the north side of Emu Point Drive, approximately five kilometres northeast of Albany city centre. The lot has an area of approximately 1.44 hectares and is zoned 'General Agriculture' under *City of Albany Local Planning Scheme No. 1*.
- 6. The land to the south is zoned 'Future Urban' and is bounded by 'Parks and Recreation' local scheme reserve. The land to the north and west is zoned 'General Agriculture', while the land to the east is covered by the 'Parks and Recreation' local scheme reserve.
- 7. The application was advertised for public comment, in accordance with Schedule 2, clause 64 of the *Planning and Development (Local Planning Schemes) Regulations 2015* and clause 9.4 of *Local Planning Scheme No. 1*. Surrounding landowners were directly notified in writing. A total of 13 submissions were received, all of which objected to, or raised concerns around the proposal.
- 8. The proponent was granted a clearing permit by the Department of Environmental Regulation on 29 May, 2014. The permit granted clearing of an area of vegetation within the north-western quadrant of the property. Clearing has occurred, and all vegetation within the clearing area removed.
- 9. The application was originally laid on the table at the June Planning Committee meeting and was consequently withdrawn from the June Ordinary Council meeting pending a review of the application.
- 10. The application has subsequently been amended by the proponent, with an earthworks plan developed and the originally proposed dam removed from the proposal.
- 11. Council is now requested to consider whether to grant development approval.

#### DISCUSSION

- 12. The proposal now consists of the two elements, being earthworks and truck parking/ storage.
- 13. The truck and equipment storage is associated with the proponent's bitumen spraying business, which has operated within Albany for the past ten years.
- 14. The proponent does not propose to mix bitumen material on the site and the current zoning does not allow the City of Albany to approve this use on the site.
- 15. As outlined above, a total of 13 letters of submission were received during the public advertising period, all of which raised concerns around the proposal.

The main concerns that have been raised and the proposed mitigation measures are addressed as follows:

<u>Traffic</u>

- 16. A number of submissions have raised concerns regarding the truck movements from the site.
- 17. The proponent has stated in the application that at most, two trucks would leave and return to the premises on a daily basis. The business will be run by the landowners, with no additional employees. All business is undertaken off site and there are no customers attending the premises.
- 18. In terms of restricting the use of Emu Point Drive, the City of Albany does not have the statutory authority to control the direction of vehicles which are classified as 'as of right' vehicles by Main Roads WA. An 'as of right' vehicle is defined as any vehicle that is not a Restricted Access

Vehicle. Rigid trucks and semi-trailers are not classed as Restricted Access Vehicles and do not require any permits or exemptions from regulatory requirements.

#### Amenity

- 19. Impact on amenity is a concern consistently raised in the submissions. Concerns primarily relate to noise generated from the proposed development and impacts on visual amenity.
- 20. With regard to noise issues: Any operations would be subject to ongoing compliance with the *Environmental Protection (Noise) Regulations 1997.* All work will be undertaken off the premises, including the cleaning and servicing of vehicles and machinery, and the preparation of bitumen. Therefore, the only noise generated would be from vehicles travelling to and from the premises.
- 21. In terms of mitigating visual impact, the location of the storage area has been proposed at the rear of the premises.
- 22. There is also a 70 metre section of established screening vegetation which runs east from the crossover along Emu Point Drive, which will also reduce the visual impact from public vantage points.
- 23. In addition to the above, the proponent has submitted a landscaping plan for the lot. The proponent has proposed to plant peppermint trees and Melaleucas along the road verge, adjoining property and storage areas.
- 24. It is considered that the landscaping, in conjunction with the stated scale of the operation, will assist in mitigating amenity issues. However, it is recommended that the implementation and ongoing maintenance of the landscaping and rehabilitation planting be stipulated as a condition of development approval.

#### **Environment**

- 25. Concerns regarding environmental impacts were consistently raised in the submissions.
- 26. The proposed dam on the original proposal was the subject to a number of concerns raised in submissions. The dam has now been removed from the application.
- 27. The Department of Water was consulted and has advised the City that standard water control conditions are applicable to the proposal, which includes surface water management being undertaken by the developer. It is recommended that water management measures are applied as condition of development approval.
- 28. City of Albany engineers have reviewed the proponent's engineers plan request to fill sections of the lot. The proposed plan will allow fill to be undertaken to expand the useable area of the land, while maintaining the natural floodplain and drainage functions of the area. Compliance with the submitted earthworks plan is recommended as a condition of development approval.
- 29. A number of submissions have also raised the issue of clearing of native vegetation. It is apparent from these submission that there is a level of misunderstanding within the community regarding the approval of the clearing that has taken place. Some members of the community believe that the City of Albany had granted approval for clearing. To clarify, the Department of Environmental Regulation is the statutory authority for clearing permits within Western Australia and has issued approval for clearing within the north-western quadrant of the subject lot.
- 30. The proponent has submitted a landscaping details for the planting of additional native vegetation. The planting and ongoing maintenance is recommended as a condition of consent.

## **GOVERNMENT & PUBLIC CONSULTATION**

- 31. The proposal was advertised for public comment for a period of 21 days, in accordance with Schedule 2, clause 64 of the *Planning and Development (Local Planning Schemes) Regulations* 2015 and clause 9.4 Advertising of Applications within Local Planning Scheme No. 1. Surrounding landowners were directly notified in writing.
- 32. A total 13 submissions were received during the public advertising period. All 13 submissions objected or raised concerns around the proposal. Staff comments are provided in the attached schedule of submissions, while the broad issues are discussed above.

## STATUTORY IMPLICATIONS

- 33. A 'Home Business' is classified as a 'D' use within the 'General Agriculture' zone under *Local Planning Scheme No. 1*, meaning that the use is not permitted, unless the local government has exercised its discretion by granting planning approval.
- 34. Voting requirement is a **Simple Majority**.

## POLICY IMPLICATIONS

- 35. The site is within the City of Albany's *Development in Flood Prone Areas Policy*. In the context of this application, the primary objectives of the policy are to ensure that there are no interruptions to the natural drainage system of the area.
- 36. The proposed earthworks plan relating to fill have been developed in consultation with City of Albany engineers. The plan has the with the intention of allowing the proponent to increase the levels on the site and subsequent useability of the site, while maintaining the natural drainage function of the area. It is recommended a condition be applied requiring compliance with the approved earthworks plan.

## **RISK IDENTIFICATION & MITIGATION**

37. The risk identification and categorisation relies on the City's <u>Enterprise Risk & Opportunity</u> <u>Management Framework</u>.

Risk	Likelihood	Consequence	<b>Risk Analysis</b>	Mitigation
Organisational Operations and Reputation The proposed use could give rise to unacceptable detrimental impacts on the environment and or amenity of the area.	Possible	Moderate	Medium	Mitigation of impacts to be achieved through adoption and enforcement of appropriate planning conditions.

## FINANCIAL IMPLICATIONS

- 38. All costs associated with the development will be borne by the proponent.
- 39. Should the proponents seek a review of Council's decision or any attached conditions through the State Administrative Tribunal, the City could be liable for costs associated with defending the decision at a State Administrative Tribunal hearing.

#### LEGAL IMPLICATIONS

- 40. Council may use its discretion to approve or refuse the proposal. An proponent aggrieved by a decision or condition may apply for a review to the State Administrative Tribunal, in accordance with Section 252 of the *Planning and Development Act 2005.*
- 41. The proponent has the right to seek a review of the Council's decision, including any conditions attached to an approval. The City of Albany may be required to defend the decision at a State Administrative Tribunal hearing.

## ENVIRONMENTAL CONSIDERATIONS

42. The subject lot is largely cleared and slopes downward from Emu Point Drive towards the northwest. The lot was subject to a clearing permit issued by the Department of Environment Regulation. The permit was fulfilled and has now expired.

## ALTERNATE OPTIONS

- 43. Council may consider alternate options in relation to this item, such as:
  - To determine that the proposed use is unacceptable and to resolve to refuse the application; or
  - To alter, amend, remove or add conditions to the approval to address potential impacts from the development.

### SUMMARY CONCLUSION

- 44. The matters raised in the submissions received during the public advertising period have been broadly addressed and can be mitigated through the application of appropriate planning conditions.
- 45. It is therefore recommended that Council approve the proposed development, subject to the conditions provided.

Consulted References	:	<ol> <li>Local Planning Scheme No. 1</li> <li>Albany Local Planning Strategy 2010</li> <li>City of Albany Development in Flood Prone Areas local planning policy</li> </ol>
File Number (Name of Ward)	:	A145789 (Breaksea Ward)
Previous Reference	:	O.C.M. 28/06/2016 – Item PD128 (withdrawn by proponent)

# PD143: RECONSIDERATION OF, AND RESPONSE TO, PROPOSED STATE HERITAGE REGISTRATION OF ALBANY STATE SCHOOL GROUP (fmr) – 117-121 SERPENTINE ROAD, ALBANY

Land Description	<ul> <li>117-121 (Lot 1376) Serpentine Road and 239-259 (Lot 1374) York Street</li> </ul>
Proponent	Heritage Council of WA
Owner	<ul> <li>State of WA – Management Orders to Minster for Education &amp; City of Albany</li> </ul>
Business Entity Name	Regional Education Offices for Department of Education
Attachments	<ul> <li>Draft Assessment Documentation of the Place for Entry in the Register of Heritage Places</li> </ul>
Supplementary Information & Councillor Workstation	: Summary and overview relating to Alison Hartman Gardens
Report Prepared by	Senior Planning Officer (T Wenbourne)
Responsible Officers	Manager Planning Services (J Van Der Mescht) Acting Executive Director Development Services (P Camins)
Responsible Officer's Signature:	Pa

## STRATEGIC IMPLICATIONS

- 1. This item relates to the following elements of the City of Albany Strategic Community Plan 2023:
  - a. Key Theme: 3. A Connected Built Environment
  - b. **Strategic Objective**: 3.3. To develop vibrant neighbourhoods which retain our local character and heritage.
  - c. **Strategy:** By protecting heritage buildings, and ensuring new developments respect the heritage and character of streetscapes.

#### Maps and Diagrams



## In Brief:

- Following the briefing from State Heritage Office representatives in reply to Council's previous resolution on Item PD143; this report is presented for Council to reconsider its previous decision.
- A consultation request has been received by the City seeking comments on the proposed State Heritage Registration of the Albany State School Group (fmr), which includes Alison Hartman Gardens.
- The heritage significance of this site is already recognised at the local level. This proposed registration is considering the significance of the place at the State level.
- The City's views are sought in relation to Alison Hartman Gardens, which is identified as a zone of secondary significance.
- Council is requested to support the proposed registration and provide comments.

RECOMMENDATION

#### PD143: RESOLUTION VOTING REQUIREMENT: SIMPLE MAJORITY

MOVED: COUNCILLOR DOWLING SECONDED: COUNCILLOR MOIR

THAT:

(1) Council RECONSIDER its previous decision and resolve to APPROVE the Original Responsible Officer Recommendation, noting the content of the State Heritage Office briefing which addressed Council's concerns regarding the proposed student accommodation and possible future uses of Alison Hartman Gardens.

ORIGINAL RESPONSIBLE OFFICER RECOMMENDATION:

- (2) Council SUPPORTS the proposed State Heritage Registration of the Albany State School Group (fmr) NOTING the following comments in regards to known and possible future use and development of the subject area:
  - (a) The City of Albany (City) has plans to redevelop and extend the public library located to the south of Alison Hartman Gardens. As part of this redevelopment the City may seek to use part of Alison Hartman Gardens as a set down/working area. If this need eventuates the City will prepare a construction management plan detailing among other things; measures to protect the Norfolk Island Pine and the Oak tree; recognising the significance of the alignment of the path to the Headmaster's House (fmr); and a reinstatement plan for any of the lawn or garden areas that may need to be attended to once these temporary works have been completed.
  - (b) The Albany Central Area Masterplan 2010 identifies the potential for fringe development along the north portion of Alison Hartman Gardens to enhance and activate this space. Although the City has no plans to pursue this at the current time, this may eventuate in the longer term. The City seeks to make the Heritage Council aware of this future possibility as part of their consideration of this registration.
  - (c) The City is aware that funding has been granted for a student accommodation development in the current car park area behind the Regional Education Offices. The City has not yet received the development application and has not received design or footprint detail for this development, but understands an application is likely in the very near future. The City seeks to make the Heritage Council aware of this proposed development as part of their consideration of this registration.

- (3) Other stakeholders be advised of the City's position on State Heritage Registration of the subject area;
- (4) The State Heritage Office be notified that the City will send a representative to attend the Heritage Council meeting during which the registration will be considered.

## CARRIED 13-0

### BACKGROUND

- 2. This matter is returning to Council following the resolution on item PD143 at the October Ordinary Council Meeting. Council's decision was communicated to the State Heritage Office, including the request for a meeting regarding this matter.
- 3. Council has now received information through a briefing from the State Heritage Office (briefing session held on 1/12/2016) and as requested by State Heritage and Council, this matter is now referred to Council for reconsideration of the Original Responsible Officer Recommendation.
- 4. The Heritage Council is considering the Albany State School Group (fmr) for entry in the State Register of Heritage Places. This Group listing covers much of the area to the south of Serpentine Road between York Street and Collie Street and north of the library. It includes the following:
  - Albany Primary School building;
  - Infants School building;
  - The Headmaster's House & Stables;
  - Shelter Shed, Lunchroom & Toilet Block; and
  - Alison Hartman Gardens.
- 5. As a stakeholder and custodian (through management order) of an affected parcel of land subject of this proposed registration (Alison Hartman Gardens), the City has been asked for its written comments.

#### DISCUSSION

- 6. The significance of Alison Hartman Gardens is detailed in the draft assessment documentation of the place for entry in the register of heritage places. This has been prepared by and on behalf of the State Heritage Office.
- 7. The school buildings represent the first purpose built school buildings in Albany and date from 1895.
- 8. The inclusion of Alison Hartman Gardens in this proposed registration stems from its associations with the development of the school. First being a domestic garden for what became the Headmaster's House, then as the School garden/playing field.
- 9. The importance of this to the Albany community is recognised in the 1979 naming of the space as Alison Hartman Gardens in honour of Edith Alison Hartman, who was Headmistress of the School for over 30 years.
- 10. The Heritage value of the site is already recognised at a local level through inclusion in the Heritage List under Local Planning Scheme No.1. It was previously included in the Schedule of Places of Heritage Value in Town Planning Scheme 1A dating back to 1983. In addition, Alison Hartman Gardens is included in the Municipal Heritage Inventory with a detailed description and assessment of local importance.

- 11. Although included in the overall registration, Alison Hartman Gardens is identified as being part of a secondary zone of significance. However, the Norfolk Island Pine tree and Oak tree are specifically mentioned as well as the old retaining wall supporting what is now the Regional Education Offices car park. Also, the central path leading to the Headmaster's House is an original alignment of access to/from York Street. Although the surface treatment of the path has changed over time, the straight alignment has been retained and should be maintained going forward.
- 12. Alison Hartman Gardens is a State reserve vested with the City of Albany for management purposes. The purpose of this reserve is for parks and garden. The current use and any future use must accord with this purpose or any variation of the vested purpose that may occur.
- 13. Continuation of the current use of Alison Hartman Gardens as a civic garden and space for events, functions and activities is unaffected by the proposed registration. Any alternate use or development within Alison Hartman Gardens needs careful consideration against current recognised community and heritage values of the place. If the proposed registration progresses, additional consideration will have to be given on the impact on the association with the School and the context of this wider setting.
- 14. Any development within Alison Hartman Gardens currently requires development approval and would be assessed against the parks and garden vesting of this reserve. If the entry on the State Register of Heritage Places progresses, any development application will have to be referred to State Heritage for consultation comment.
- 15. As part of the redevelopment at the Library, the City may wish to use part of Alison Hartman Gardens as a set down yard for the temporary period of the redevelopment works. Such a use would have to be carefully considered to avoid potentially detrimental impacts on the specific identified heritage interests (Oak Tree, Norfolk Island Pine Tree and the path). A construction management plan and schedule for reinstatement of Alison Hartman Gardens would be required if this were envisaged. The potential temporary use should be raised with State Heritage as part of the City's response to this consultation request.
- 16. The Albany Central Area Masterplan 2010 supports keeping Alison Hartman Gardens as a City centre park and important Public Open Space, but considers some fringing development to enhance this space. If such development were ever envisaged, the vesting and purpose for the reserve would need to be varied to facilitate this. As part of the City's feedback on this consultation, the potential of this development being pursued in the future should be raised.
- 17. The City is also aware of funding having been allocated for the development of student accommodation on the car park area behind the Regional Education Offices. Although the City has not seen detailed design for the accommodation as yet, this should also be raised in the City's comments back to the State Heritage Office.
- 18. Overall, this proposed registration will not have a greater impact on the City's use of this reserve compared to the current heritage recognition. One advantage that this registration would bring is additional funding avenues that are only open to state heritage recognised sites, so this could be explored further in the future.
- 19. As part of the response submission, the City has three response choices on the proposed registration:
  - Support and provide comment;
  - Have no comment; or
  - Not support and provide comment.

- 20. The City is requested to inform if it agrees for other stakeholders to be advised of its position on the registration.
- 21. Furthermore, in addition to the specific response on the registration, the City has the opportunity for someone to attend the Heritage Council meeting during which the registration will be considered.
- 22. If the City nominates an attendee, they become a voting member of the Register Committee for that item. The nominee will also be requested to present the views of the City on the proposed registration.
- 23. It is recommended that the City nominate an officer (ideally the Manager for Planning services) to attend the Heritage Council meeting.

## **GOVERNMENT & PUBLIC CONSULTATION**

- 24. Community consultation was conducted during the formulation of the Community Strategic Plan (see paragraph 1). The purpose of this item is to seek Council's endorsement of the Responsible Officer's prepared response.
- 25. Elected Members received a presentation at the October 2016, Planning & Development Committee.

## STATUTORY IMPLICATIONS

- 26. There are no statutory implications for the City directly relating to this item.
- 27. Voting requirement for this item is **SIMPLE MAJORITY**

## POLICY IMPLICATIONS

28. There are no policy implications directly relating to this item.

#### **RISK IDENTIFICATION & MITIGATION**

29. The risk identification and categorisation relies on the City's Enterprise Risk & Opportunity Management Framework.

Risk	Likelihood	Consequence	Risk Analysis	Mitigation
<b>Reputation:</b> A decision not consistent with community views, as reflected in the Community Strategic Plan 2023, may result in reputational loss.	Possible	Minor	Medium	Recommendation based on information available that reflects the Community's values placed on its heritage assets. Communicate that view to the State Heritage Council.
<b>Opportunity:</b> Communicate the City's future plans to the State Heritage Council.				

#### FINANCIAL IMPLICATIONS

- 30. Travel cost to Perth should the City choose to send a member of staff or Council to represent the City at the Heritage Council meeting.
- 31. If the registration proceeds, new funding avenues maybe available for interpretation and maintenance of Alison Hartman Gardens.

## LEGAL IMPLICATIONS

32. There are no legal implications directly relating to this item.

## ENVIRONMENTAL CONSIDERATIONS

- 33. The City will continue to maintain Alison Hartman Gardens as a civic garden and city centre public open space.
- 34. As such there are no environmental considerations directly relating to this item.

## ALTERNATE OPTIONS

- 35. Council may consider alternate options in relation to this item, such as:
  - To resolve to have no comment on the proposed registration; or
  - To resolve to not support the proposed registration with or without comments.
- 36. However, should Council resolve to not support the proposed registration, this decision could send an inconsistent message to the community regarding the City's approach to and treatment of our heritage places and spaces. The heritage value is already recognised at the local level and as such, the current use as public open space is protected. Its significance and importance at the State level is now being considered.
- 37. With Albany looking to promote heritage as a point of difference, such opportunities should be considered in the context of advancing and promoting Albany's overall significance as a heritage destination.
- 38. Council may also consider alternate options of the other recommendations in this item, such as:
  - Not agreeing to other stakeholders being advised of its position on the registration;
  - Wishing not to send a representative to attend the Heritage Council meeting to represent the City's views on the proposed registration of the Albany State School Group (fmr); or
  - Making further comment.

#### SUMMARY CONCLUSION

39. It is recommended that Council support the proposed registration and offer comments as outlined in this report to advise of the possible temporary use during library redevelopment and longer term potential aspirations for Alison Hartman Gardens. Mention should also be made of the student housing proposal for the car park area to the rear of the buildings which are the main focus of the registration being considered.

Consulted References	:	1. Local Planning Scheme No. 1	
		2. Town Planning Scheme No. 1A	
		3. City of Albany Strategic Community Plan 2023	
File Number (Name of Ward)	•	A106616 & A106599 (Frederickstown Ward)	
Previous Reference	:	Planning & Development Committee – Presentation:	
		Summary and Overview of Alison Hartman Gardens,	
		October 2016.	
		PD143 – OCM – 24/10/2016	

# PD149: DEVELOPMENT APPLICATION – TELECOMMUNICATIONS INFRASTRUCTURE – LOT 14, 43 BOTTLEBRUSH ROAD, GLEDHOW

Land Description Proponent Owner Business Entity Name Attachments	<ul> <li>Lot 14, 43 Bottlebrush Road, Gledhow</li> <li>Daly International</li> <li>D P &amp; C A Meade</li> <li>Optus Pty Ltd</li> <li>1. Copy of Development Application (DA)</li> <li>2. Copy of photomontages</li> </ul>
Supplementary Information & Councillor Workstation	<ol> <li>State Planning Policy 5.2 – Telecommunications</li> <li>Infrastructure</li> <li>Western Australian Planning Commission Guidelines for the location, siting and design of telecommunications infrastructure</li> <li>Australian Radiation Protection and Nuclear Safety Agency Mobile Phone Base Stations and Health fact sheet</li> <li>Copy of submissions</li> <li>Proponent's response to submissions</li> </ol>
Report Prepared By	: Senior Planning Officer – Strategic Planning (A Nicoll)
Responsible Officers:	: Acting Executive Director Development Services (P Camins)
Responsible Officer's Signature	e: P Ca

## STRATEGIC IMPLICATIONS

- 1. Council is required to exercise its quasi-judicial function in this matter.
- 2. When exercising its discretion in relation to planning matters, the pertinent strategic document is the *Albany Local Planning Strategy*.
- 3. The proposal is consistent with the following Strategic Objective of the *Albany Local Planning Strategy 2010* (ALPS):

6.4.4 Telecommunications

"To encourage the extension and maintenance of high quality telecommunications for the whole Albany district"

# Maps and Diagrams:

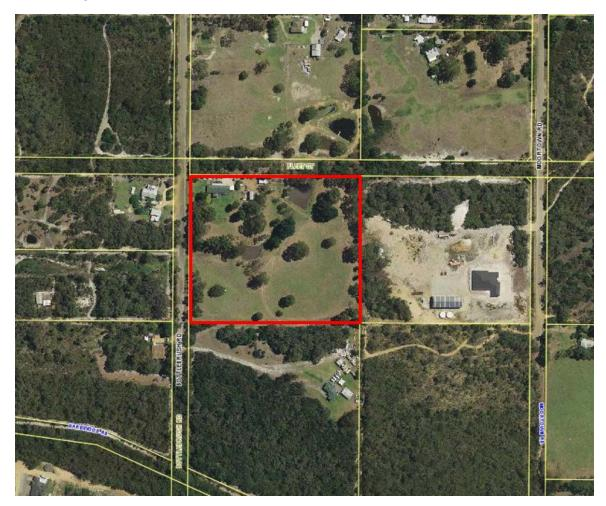


Figure 1: Location plan

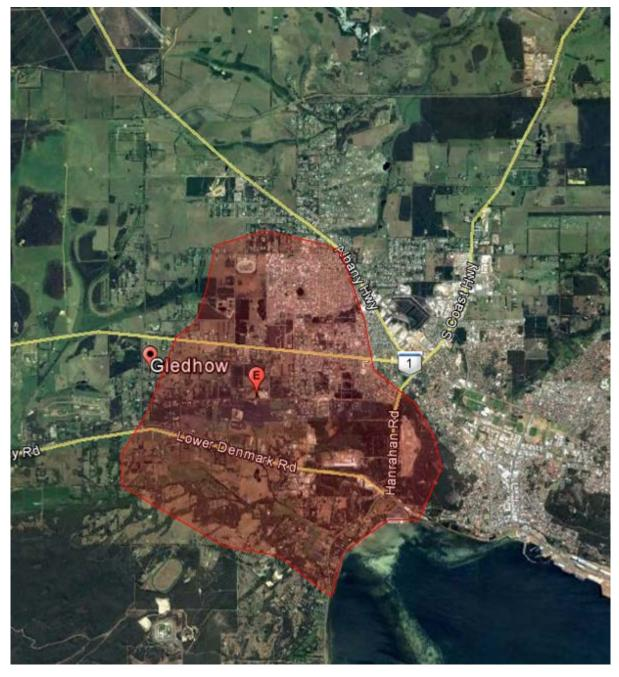


Figure 2: Expected service area

## In Brief:

- Council is asked to consider a Development Application (DA) for the installation of a new 35 metre tall monopole telecommunications mast and associated equipment at Lot 14, 43 Bottlebrush Road, Gledhow.
- The application was referred to surrounding landowners in writing for a period of 14 days.
- Eight submissions were received, each raising objections to the proposed development. One submission included a petition with 33 signatories

52

• Staff recommend that Council approve the proposal, subject to conditions.

### RECOMMENDATION

7:51:38 PMCouncillor Price Left Chamber7:53:31 PMCouncillor Price Returned To Chamber

## PD149: RESOLUTION

## VOTING REQUIREMENT: SIMPLE MAJORITY

MOVED: COUNCILLOR HAMMOND SECONDED: COUNCILLOR HOLLINGWORTH

THAT Council resolves to ISSUE a notice of determination granting development approval, with conditions for Telecommunication Infrastructure at Lot 14, 43 Bottlebrush Road, Gledhow, subject to the following conditions:

- (1) Prior to commencement of development, unless varied by a condition of approval or a minor amendment to the satisfaction of the City of Albany, all development shall occur in accordance with the stamped, approved plans.
- (2) Prior to commencement of development, a schedule of materials and colours to be used on the structures hereby approved shall be submitted for the approval in writing of the City of Albany.

Advice:

Colours shall be selected to minimise the visual impact of the structure against its predominant background.

(3) Lighting devices are to be positioned and shielded so as not to cause any direct, reflected or incidental light to encroach beyond the property boundaries, in accordance with Australian Standard AS4282/1997.

CARRIED 11-2

#### Record of Vote

Against the Motion: Councillors Sutton and Mulcahy

PD149:COMMITTEE RECOMMENDATION

MOVED: COUNCILLOR HAMMOND SECONDED: COUNCILLOR STOCKS

THAT the Responsible Officer Recommendation be ADOPTED

CARRIED 5-0

## PD149: RESPONSIBLE OFFICER RECOMMENDATION

THAT Council resolves to ISSUE a notice of determination granting development approval, with conditions for Telecommunication Infrastructure at Lot 14, 43 Bottlebrush Road, Gledhow, subject to the following conditions:

- (1) Prior to commencement of development, unless varied by a condition of approval or a minor amendment to the satisfaction of the City of Albany, all development shall occur in accordance with the stamped, approved plans.
- (2) Prior to commencement of development, a schedule of materials and colours to be used on the structures hereby approved shall be submitted for the approval in writing of the City of Albany.

Advice:

Colours shall be selected to minimise the visual impact of the structure against its predominant background.

(3) Lighting devices are to be positioned and shielded so as not to cause any direct, reflected or incidental light to encroach beyond the property boundaries, in accordance with Australian Standard AS4282/1997.

## BACKGROUND

- 4. Local Planning Scheme No. 1 was gazetted on 28 April 2014 and consists of the Scheme Text and the Scheme Maps. The Scheme divides the Local Government district into zones to identify areas for particular uses and identifies land reserved for public purposes. Most importantly, the Scheme controls the types of uses and development allowed in different zones. There are particular controls included for heritage and special control areas. The Scheme Text also sets out the requirements for planning approval, enforcement of the Scheme provisions and non-conforming uses.
- 5. The subject lot lies to the eastern side of Bottlebrush Road, approximately 4.7 kilometres west-north-west of Albany city centre. The lot has an area of approximately 3.8 hectares and is zoned 'General Agriculture' under *Local Planning Scheme No. 1*. It is predominately covered by cleared pasture, with mature trees scattered across its extent. The land slopes downward from the north and a high point in the south-east corner of the lot toward the west, where a slight valley begins to form. A single house and associated outbuildings have been developed toward the north-western corner of the lot.
- 6. Surrounding lots to the north, east, south and south-west are also zoned 'General Agriculture' and are largely cleared through the north and east. The lots to the south and south-west are largely covered by remnant vegetation, as is the 'Parks and Recreation' local scheme reserve that lies to the south-east of the subject lot. The two lots to the west of the subject lot are zoned 'Rural Residential' and are largely covered by remnant vegetation. A 'Public Use' local scheme reserve for the purpose of 'Conservation of Flora and Fauna' lies to the north-west of the subject lot and is covered by remnant vegetation. A single house and associated outbuildings has been developed on each of the surrounding 'General Agriculture' and 'Rural Residential' zoned lots. These houses are located between approximately 110 and 300 metres from the proposed site of the telecommunications infrastructure.
- 7. Optus has advised the City of Albany that they have undertaken analysis of their mobile network in the Gledhow area and identified that coverage and network quality needs to be improved. They have concluded that upgrading their existing infrastructure would not provide sufficient coverage for the target area due to distance and so it is necessary to install a new monopole telecommunications mast. Optus have stated that if this infrastructure is not installed, users may have difficulty connecting to the mobile network or their calls may drop out and they may experience reduced data transfer speeds, longer download times and poor network performance at busy times of the day.
- 8. Before deciding on a suitable location for new infrastructure, Optus examined a range of possible locations in the Gledhow area, taking into account the availability of a cleared site, the willingness of a landowner to lease their land for the location of infrastructure and the improvements to coverage and network performance that would be gained.
- 9. The subject lot was considered to be a suitable location due to a number of factors. The lot is largely cleared of native vegetation and is elevated in the south-east, which is conducive to good network coverage and performance. The location of the lot will minimise development costs associated with the provision of utilities and the owners are willing to lease a portion of their land. Furthermore, the surrounding lots contain large stands of remnant vegetation that will help to screen the installation from surrounding residences and public vantage points.

- 10. The application was directly referred to nearby landowners for comment, in accordance with Schedule 2, clause 64 of the *Planning and Development (Local Planning Schemes) Regulations 2015* and clause 9.4 of *Local Planning Scheme No. 1*.
- 11. Eight written submissions were received in response to the referral, with each raising objections.
- 12. These matters were discussed with the proponent, who has provided additional information in an attempt to mitigate the concerns raised.
- 13. Council is now requested to consider whether to grant development approval.

## DISCUSSION

- 14. City of Albany Local Planning Scheme No. 1 defines Telecommunications Infrastructure as "land used to accommodate any part of the infrastructure of a telecommunications network and includes any line, equipment, apparatus, tower, antenna, tunnel, duct, hole, pit or any other structure used, or for use in or in connection with a telecommunications network".
- 15. The proposed works will involve the installation of a 35 metre tall monopole fitted with a single parabolic transmission antenna at 25 metres and topped by a triangular headframe carrying three 12 port panel antennas, giving the structure an overall height of 36 metres. This will be accompanied by a 7.5m<sup>2</sup> equipment cabin and an elevated cable ladder connecting it to the mast. The complete installation will be located within a 77.52m<sup>2</sup> leased compound enclosed by a 2.4 metre tall chain link security fence. Power will be supplied to the installation from the nearest transformer, located on Bottlebrush Road, by means of an underground cable.
- 16. Following referral of the application to nearby landowners, the City received eight submissions raising objections to the proposal. One submission included a petition with 33 signatories.
- 17. The main concerns raised and responses to these matters from the proponent and City staff are as follows:
- 18. The need for additional infrastructure

One submission stated that the Optus network currently receives a strong signal in the locality and questions the need for the installation of new infrastructure.

The proponent has advised that additional base stations are required where surrounding facilities cannot provide sufficient coverage to a target area or connection speeds slow due to the number of users accessing the network. The proponent has claimed that new infrastructure is needed in the Gledhow locality to improve connection speeds and reduce the occurrence of drop-outs from the network.

The proponent has also provided a diagram showing the geographical area that they expect to be serviced by the proposed installation (see *Figure 2: Expected service area* above).

19. <u>Electromagnetic emissions</u>

Seven submissions claim that telecommunications infrastructure emits unknown levels of radiation which may impact on public health.

All mobile communications facilities across Australia are required to operate within strict operational standards set by the Australian Communications and Media Authority (ACMA) and Australian Radiation Protection and Nuclear Safety Agency (ARPANSA).

The Federally established Australian Radiation Protection and Nuclear Safety Agency enforce the Radiation Protection Standard for maximum exposure levels to radiofrequency fields – 3kHz to 300GHz. The electromagnetic energy report submitted by the proponent states that the maximum calculated electromagnetic energy level from the proposed installation would be 0.47% of the public exposure limit (updated from 0.27%), or over 200 times lower than the maximum safe levels mandated by the Federal Government.

ARPANSA's fact sheet *Mobile Phone Base Stations and Health* states that health authorities around the world, including the World Health Organization and ARPANSA themselves, have examined the scientific evidence regarding possible health effects from base stations. Current research indicates that there are no established health effects from the low exposure to the radiofrequency field electromagnetic energy emitted from mobile phone base station antennas. Furthermore, no adverse health effects are expected from continuous exposure to this radiofrequency field electromagnetic energy.

#### 20. Suitability of a rural setting for the installation of telecommunications infrastructure

Four submissions question why the installation of telecommunications infrastructure is being considered in a rural area, indicating that it would be more appropriate in an industrial area.

*Local Planning Scheme No. 1* makes provision for telecommunications infrastructure to be considered as a discretionary land use in most zones, including the 'General Agriculture' zone.

The Western Australian Planning Commission *Guidelines for the location, siting and design of telecommunications infrastructure* states that *"telecommunications towers should be located within commercial, business, industrial and rural areas and areas outside identified conservation areas".* 

The proponent has also advised that infrastructure must be located close to the area it is intended to serve in order to be effective.

21. Visual Amenity

Three submissions state that the proposed installation will be detrimental to the visual amenity of the area, with one submission describing it as a "blight" on the landscape.

It is acknowledged that the proposed installation will be visible from some neighbouring properties and public vantage points in the surrounding area. However, due to the screening provided by surrounding trees, only the top of the tower will be visible from most locations. The proponent has provided a number of photomontages showing the visual impact of the proposed installation from a number of locations around the site (see attachment two).

Mobile phone base stations must be located in close proximity to the communities they are intended to serve and are relatively commonplace in today's landscape. The proposed installation is also located well away from more densely populated areas to the east, which limits its perceived visual impact.

#### 22. Devaluation of property

One submission states that the proposed installation will result in significant devaluation of property due to its visibility and the impact that it would have on views in the area. However, any effect on property value, whether negative or positive, is not a valid planning consideration and cannot be taken into account in the assessment of a development proposal.

#### **GOVERNMENT & PUBLIC CONSULTATION**

- 23. The proposal was directly referred to nearby landowners in writing, for comment for a period of 14 days, in accordance with Schedule 2, clause 64 of the *Planning and Development* (*Local Planning Schemes*) *Regulations 2015* and clause *9.4 Advertising of Applications* within *Local Planning Scheme No. 1*.
- 24. A total of eight submissions were received during the public comment period, each objecting to the proposal for various reasons. One submission included a petition with 33 signatories. Staff comments and recommendations are provided in the attached schedule, while the broad issues are discussed in paragraphs 16 22 above.

## STATUTORY IMPLICATIONS

- 25. Telecommunications Infrastructure is classified as a 'D' use within the 'General Agriculture' zone under *Local Planning Scheme No. 1*, meaning that the use is not permitted, unless the local government has exercised its discretion by granting planning approval.
- 26. Councillors are also advised that licensed telecommunications carriers must operate under the provisions of the *Telecommunications Act 1997* and the *Telecommunications Code of Practice 1997*. Section 2.11 of *The Telecommunications Code of Practice 1997* sets out the design, planning and installation requirements for carriers to ensure that the installation of facilities is in accordance with industry 'best practice'.
- 27. Voting requirement is a **Simple Majority**.

#### POLICY IMPLICATIONS

- 28. Applications for telecommunication infrastructure must be assessed against the objectives of *State Planning Policy 5.2 Telecommunications Infrastructure*, which are as follows:
  - a) Facilitate the provision of telecommunications infrastructure in an efficient and environmentally responsible manner to meet community needs;
  - b) Manage the environmental, cultural heritage, visual and social impacts of telecommunications infrastructure;
  - c) Ensure that telecommunications infrastructure is included in relevant planning processes as essential infrastructure for business, personal and emergency reasons; and
  - d) Promote a consistent approach in the preparation, assessment and determination of planning decisions for telecommunications infrastructure.
- 29. It is considered that the proposal is consistent with these objectives.
- 30. The Western Australian Planning Commission *Guidelines for the location, siting and design of telecommunications infrastructure* suggest that *"telecommunications facilities that have the potential to be visually intrusive should, where possible, be located in industrial, commercial, business or rural areas".*
- 31. The Guidelines go on to state that "visually intrusive facilities should generally not be situated within residential areas or in areas of particular environmental significance such as foreshores and Bush Forever sites. They should also not be prominently visible from significant vantage points including tourist routes and lookouts and recreation sites, in order to preserve the amenity and environmental value of these areas".
- 32. In this context, it is considered that the choice of site is appropriate, as the locality is predominately rural in character and has with no significant environmental significance. Furthermore, the site is remote from significant vantage points such as tourist routes and recreation sites.
- 33. The Guidelines suggest that "design measures need to be employed to address visual *impact*" in the case of free-standing installations, such as above-ground housing or towers. The Guidelines state that appropriate measures may include "adjustment to the overall size (height and dimension) of the facility" or "colour to match the predominant background (e.g. sky, vegetation)".
- 34. It is considered that the design of the proposed installation as a monopole minimises its bulk and subsequent visual impact as much as possible. However, in order to further minimise any visual intrusion, it is recommended that the following planning conditions are applied to any approval:

ORDINARY COUNCIL MEETING

- Prior to commencement of development, a schedule of materials and colours to be used on the structures hereby approved shall be submitted for the approval in writing of the City of Albany.
- Lighting devices are to be positioned and shielded so as not to cause any direct, reflected or incidental light to encroach beyond the property boundaries, in accordance with Australian Standard AS4282/1997.

## **RISK IDENTIFICATION & MITIGATION**

35. The risk identification and categorisation relies on the City's <u>Enterprise Risk and Opportunity</u> <u>Management Framework</u>.

Operations and Reputation       be achieved through adoption and enforcement of conditions.         The proposed infrastructure may be perceived as unacceptable by       conditions.	Risk	Likelihood	Consequence	Risk Analysis	Mitigation
the community	Operations and Reputation The proposed infrastructure may be perceived as unacceptable by some members of	Possible	Moderate	Medium	adoption and enforcement of

## FINANCIAL IMPLICATIONS

- 36. All costs associated with the development will be borne by the proponent.
- 37. Should the proponents seek a review of Council's decision or any attached conditions through the State Administrative Tribunal, the City could be liable for costs associated with defending the decision at a State Administrative Tribunal hearing.

## LEGAL IMPLICATIONS

- 38. Council may use its discretion to approve or refuse the proposal. A proponent aggrieved by a decision or condition may apply for a review to the State Administrative Tribunal, in accordance with Section 252 of the *Planning and Development Act 2005.*
- 39. The proponent has the right to seek a review of the Council's decision, including any conditions attached to an approval. The City of Albany may be required to defend the decision at a State Administrative Tribunal hearing.

#### ENVIRONMENTAL CONSIDERATIONS

40. The subject lot is predominately cleared pasture and has been developed with a single house and associated outbuildings. There are no environmental considerations relating to this proposal.

## ALTERNATE OPTIONS

- 41. Council may consider alternate options in relation to this item, such as:
  - To determine that the proposed use is unacceptable and to resolve to refuse the application; or
  - To alter, amend, remove or add conditions to the approval to address potential impacts from the development.

## CONCLUSION

- 42. The proposal is not considered to conflict with the objectives of the 'General Agriculture' zone and is consistent with the objectives of *State Planning Policy* 5.2 *Telecommunications Infrastructure*.
- 43. The matters raised in the public submissions received in response to the referral of the application to nearby landowners have been broadly addressed by the proponent. It is acknowledged that the proposed installation will be visible to some degree from some properties and public vantage points in the locality. However, it is considered that the chosen site strikes an appropriate balance between the proponent's operational requirements and likely impacts on amenity.
- 44. It is therefore recommended that Council approve the proposed development, subject to the conditions provided.

Consulted References	:	<ul> <li>Western Australian Planning Commission State Planning Policy 5.2 – Telecommunications Infrastructure</li> <li>Western Australian Planning Commission Guidelines for the location, siting and design of telecommunications infrastructure</li> <li>Local Planning Scheme No.1</li> <li>Telecommunications Act 1997</li> <li>Telecommunications Code of Practice 1997</li> <li>Radiation Protection Standard for Maximum Exposure Levels to Radiofrequency Fields</li> <li>ARPANSA Fact Sheet – Mobile Phone Base Stations and Health</li> </ul>
File Number (Name of Ward)	:	A22189 (West Ward)
Previous Reference	:	Nil

# PD150: CONSIDERATION OF ADOPTION OF LOCAL PLANNING SCHEME AMENDMENT – LOTS 16, 17 AND 541 MERCER ROAD AND LOTS 38, 371 AND 372 CATALINA ROAD, LANGE

Land Description	: Lots 16, 17 & 541 Mercer Road and Lots 38, 371 & 372 Catalina Road, Lange
Proponent	: Ayton Baesjou Planning
Owners	: T W & K O'Donnell, R & R A Tognetti, W A & C J Greay, G P Wright & C J Waugh, G M Forbes & R J Haarbjoern,
	D J, M W & D J Marwick
Business Entity Name	: Nil
Attachments	: Local Planning Scheme Amendment No. 21 report
Supplementary Information &	
Councillor Workstation:	: Nil
Report Prepared by	: Planning Officer (C McMurtrie)
Responsible Officer	: Acting Executive Director Planning and Development (P Camins)
Responsible Officer's Signature:	PC

## STRATEGIC IMPLICATIONS

- 1. Council is required to exercise its quasi-judicial function in this matter.
- 2. When exercising its discretion in relation to planning matters, the pertinent strategic document is the *Albany Local Planning Strategy*.
- 3. This proposal is consistent with the strategic direction set in the *Albany Local Planning Strategy*.



## Maps and Diagrams

#### In Brief:

- A request has been submitted for Council to adopt a local planning scheme amendment to:
  - Rezone Lots 16, 17 & 541 Mercer Road and Lots 38, 371 & 372 Catalina Road, Lange from the 'General Agriculture' zone to the 'Future Urban' zone.
- City planning Staff support the local planning scheme amendment, as it is consistent with the strategic direction set in the *Albany Local Planning Strategy* and the *Yakamia/Lange Structure Plan*.
- The proposal will facilitate the development of land between the existing urban areas at Catalina Road and Yakamia.
- Structure planning of the subject lots has already taken place as part of the *Yakamia/Lange Structure* Plan and the proposed amendment seeks to rezone the land according to this plan. Therefore, the proposal may be entertained, as it does not conflict with the current moratorium on the initiation of significant local planning scheme amendments to rezone agricultural land, or intensify adjacent sensitive land uses, other than those that promote ongoing productive use of the land.
- Council is requested to adopt the amendment for the purpose of public advertising and referral to public authorities.

8:02:05 PM Councillor Mulcahy Left Chamber

#### RECOMMENDATION

PD150: RESOLUTION VOTING REQUIREMENT: SIMPLE MAJORITY

MOVED: COUNCILLOR SUTTON SECONDED: COUNCILLOR HOLLINGWORTH

THAT Council, pursuant to section 75 of the *Planning and Development Act 2005*, resolves to:

- 1. <u>Adopt Amendment No. 21</u> to amend *City of Albany Local Planning Scheme No. 1* by:
  - (1) Rezoning Lots 16, 17 & 541 Mercer Road and Lots 38, 371 & 372 Catalina Road, Lange from the 'General Agriculture' zone to the 'Future Urban' zone.
- 2. Note that the Amendment is basic under the provisions of the *Planning and Development (Local Planning Schemes) Regulations 2015* for the following reasons:
  - It is an amendment to the scheme map that is consistent with the structure plan, activity centre plan or local development plan that has been approved under the scheme for the land to which the amendment relates if the scheme currently includes zones of all the types that are outlined in the plan.

CARRIED 12-0

PD150: COMMITTEE RECOMMENDATION MOVED: COUNCILLOR STOCKS

SECONDED: COUNCILLOR SUTTON

THAT the Responsible Officer Recommendation be ADOPTED

CARRIED 5-0

PD150: RESPONSIBLE OFFICER RECOMMENDATION

THAT Council, pursuant to section 75 of the *Planning and Development Act 2005*, resolves to:

- 1. <u>Adopt Amendment No. 21</u> to amend *City of Albany Local Planning Scheme No. 1* by:
  - (1) Rezoning Lots 16, 17 & 541 Mercer Road and Lots 38, 371 & 372 Catalina Road, Lange from the 'General Agriculture' zone to the 'Future Urban' zone.
- 2. Note that the Amendment is basic under the provisions of the *Planning and Development (Local Planning Schemes) Regulations 2015* for the following reasons:
  - It is an amendment to the scheme map that is consistent with the structure plan, activity centre plan or local development plan that has been approved under the scheme for the land to which the amendment relates if the scheme currently includes zones of all the types that are outlined in the plan.

## BACKGROUND

- 4. Local Planning Scheme No. 1 was gazetted on 28 April 2014 and consists of the Scheme Text and the Scheme Maps. The Scheme divides the Local Government district into zones to identify areas for particular uses and identifies land reserved for public purposes. Most importantly, the Scheme controls the types of uses and development allowed in different zones. There are particular controls included for heritage and special control areas. The Scheme Text also sets out the requirements for planning approval, enforcement of the Scheme provisions and non-conforming uses.
- 5. Amendment No. 21 has been prepared to:
  - Rezone Lots 16, 17 & 541 Mercer Road and Lots 38, 371 & 372 Catalina Road, Lange from the 'General Agriculture' zone to the 'Future Urban' zone.
- 6. The subject lots are located approximately 3.3 kilometres north of York Street and have a cumulative area of approximately 47.29 hectares. They are composed primarily of cleared pasture, with some parkland cleared remnant vegetation on boundaries and around dwellings, mostly in the north-eastern quarter, adjacent to Mercer Road. The land slopes downward from its western extent toward the north-east, with a low valley running through the northern half of Lots 38 and 372 Catalina Road carrying a seasonal drainage line. Each lot has been developed with a single house and associated outbuildings.
- 7. The land to the west of the subject lots is partly zoned 'Residential' and partly zoned 'Future Urban'. The 'Residential' component is partially developed with an aged persons' village, while the 'Future Urban' component is undergoing gradual subdivision and the subsequent development of a single house on each new lot created. The land to the south of the subject lots is zoned 'Future Urban' and is currently under pasture, with a single house and associated outbuildings standing on each lot. The land to the east and north of the subject lots is zoned 'General Agriculture' and has largely been cleared for pasture. Some lots have been developed with a single house and associated outbuildings. Lot 36, which lies to the south-east of the subject land is currently designated as a 'Public Use' local scheme reserve for government purposes. However, this lot is currently being rezoned to the 'Future Urban' zone by means of a separate local planning scheme amendment.
- 8. The amendment document states that:

*"Following recent local and state endorsement of the Yakamia – Lange Structure Plan (YLSP) it is proposed to rezone the northwest precinct to Future Urban.* 

The subject land comprises Lots 16, 17 & 541 Mercer Road and Lots 38, 371 & 372 Catalina Road, Lange."

"The purpose of the Future Urban zone is twofold. Firstly, the development controls of the zone protect the land from inappropriate development or development that may make the Structure Plan more difficult to implement. In addition to this, the Future Urban zone signals clearly to local and state agencies and authorities that urban subdivision and development (in accord with the YLPS) is the preferred future for the land. This also gives landowners/developers the certainty required to invest in the downstream detailed planning processes needed to fulfil the vision provided by the Structure Plan.

Transferring the land to the Future Urban zone via an amendment to Local Planning Scheme No. 1 (LPS1) is the necessary first step in implementing the objective of the Yakamia – Lange Structure Plan."

## DISCUSSION

- 9. The City's planning Staff support the rezoning of Lots 16, 17 & 541 Mercer Road and Lots 38, 371 & 372 Catalina Road, Lange from the 'General Agriculture' zone to the 'Future Urban' zone, as it is consistent with the *Albany Local Planning Strategy*.
- 10. The Albany Local Planning Strategy identifies the subject lots as 'Future Urban' with a 'Priority 2' coding. The Albany Local Planning Strategy sets a strategic objective to "support the consolidation of serviced urban areas and facilitate fully-serviced incremental-development nodes". The Albany Local Planning Strategy further states that "Priority 2 promotes the continuing expansion of the fronts in...Yakamia... Priority 2 areas have been structure-planned and/or are the subject of current subdivision applications. They can supply new lots within a short to medium development timeframe."
- 11. Structure planning of the subject lots has already taken place as part of the wider Yakamia/Lange Structure Plan and proposed amendment seeks to rezone the land according to this plan. Therefore, the proposal may be entertained, as it does not conflict with the current moratorium on the initiation of significant local planning scheme amendments to rezone agricultural land, or intensify adjacent sensitive land uses, other than those that promote ongoing productive use of the land.
- 12. The proposal is consistent with the *Albany Local Planning Strategy's* objective of supporting staged incremental development, as it will facilitate the development of land between the existing urban areas at Catalina Road and Yakamia.

## **GOVERNMENT & PUBLIC CONSULTATION**

13. The *Planning and Development (Local Planning Schemes) Regulations 2015* require that a local planning scheme amendment be adopted by a resolution of Council prior to the proposal being advertised for public comment. Consequently, no other consultation has been undertaken at this stage.

#### STATUTORY IMPLICATIONS

- 14. Scheme amendments undergo a statutory process in accordance with the *Planning and Development Act 2005* and *Planning and Development (Local Planning Schemes) Regulations 2015.*
- 15. Section 75 of the *Planning and Development Act 2005* allows a local government authority to amend its local planning scheme with the approval of the Minister for Planning. Section 81 of the Act requires a local government to refer an adopted local planning scheme amendment to the Environmental Protection Authority to determine if it should be assessed.
- 16. Regulation 35 of the *Planning and Development (Local Planning Schemes) Regulations* 2015 allows Council to adopt a standard scheme amendment for advertising and referral to relevant public authorities.

- 17. The proposal is considered to be a basic scheme amendment for the following reasons:
  - It is an amendment to the scheme map that is consistent with the structure plan, activity centre plan or local development plan that has been approved under the scheme for the land to which the amendment relates if the scheme currently includes zones of all the types that are outlined in the plan.
- 18. Voting requirement for this item is **SIMPLE MAJORITY**

#### POLICY IMPLICATIONS

19. There are no policy implications directly relating to this item.

#### **RISK IDENTIFICATION & MITIGATION**

20. The risk identification and categorisation relies on the City's <u>Enterprise Risk &</u> <u>Opportunity Management Framework</u>.

Risk	Likelihood	Consequenc	Risk	Mitigation
		e	Analysis	
Organisational Operations and Reputation The proposal may not be accepted by the Western Australian Planning Commission or the Minister for Planning.	Possible	Minor	Medium	If not supported by the WAPC or Minister, the amendment will not be progressed and the City will advise the proponent that they may submit a modified proposal.
Community, Organisational Operations and Reputation The proposal may attract objections from members of the public or other public authorities.	Possible	Minor	Medium	Widely consulting with all parties who may be affected and all relevant public authorities should mitigate any risk in this regard. If necessary, further information can be requested from the proponent as part of the amendment process.

#### FINANCIAL IMPLICATIONS

- 21. The Yakamia/Lange Structure Plan makes provision for the City to obtain a financial contribution from developers towards the upgrade and construction of roads and intersections in the vicinity of the development.
- 22. A comprehensive Road Contribution Plan was developed and appended to the Structure Plan. Western Australian Planning Commission *State Planning Policy* 3.6 *Development Contributions for Infrastructure* allows the City to implement the Road Contribution Plan, which has calculated the developer contribution on a per lot basis for each new lot created, as a condition of subdivision in accordance with *State Planning Policy* 3.6.
- 23. The 'Public Parkland' areas identified on the Structure Plan for public open space and foreshore reserves are to be ceded to the Crown and vested with the City for management purposes, at the time of subdivision. The City will incur costs associated with the ongoing maintenance of the 'Public Parkland' areas.

## LEGAL IMPLICATIONS

24. There are no legal implications directly relating to this item.

## ENVIRONMENTAL CONSIDERATIONS

- 25. The design of the Yakamia/Lange Structure Plan was informed by the Office of the Environmental Protection Authority, and seeks to provide a balanced approach to protect environmentally sensitive areas and to accommodate development.
- 26. The low-lying land and seasonal drainage line that traverses the northern half of Lots 38 and 372 Catalina Road will be transferred into a Parks and Recreation reserve at the time of subdivision.

## ALTERNATE OPTIONS

- 27. Council may consider alternate options in relation to this item, such as:
  - To resolve not to adopt the amendment to the local planning scheme.

#### SUMMARY CONCLUSION

28. It is recommended that Council adopt Local Planning Scheme Amendment No. 21, as the proposal is consistent with the current strategic direction set within the *Albany Local Planning Strategy* and will facilitate the development of land between the existing urban areas at Catalina Road and Yakamia.

Consulted References	:	<ol> <li>Local Planning Scheme No. 1</li> <li>Albany Local Planning Strategy 2010</li> <li>City of Albany Strategic Community Plan 2023</li> <li>City of Albany Corporate Business Plan 2013-2017</li> <li>Western Australian Planning Commission State Planning Policy 1 – State Planning Framework Policy (Variation No. 2)</li> </ol>
File Number (Name of Ward)	:	LAMD21 (Yakamia Ward)
Previous Reference	:	O.C.M. 15/12/15 – Item PD093

# PD151: PLANNING AND BUILDING REPORTS NOVEMBER 2016

Proponent	: City of Albany
Attachment	: Planning and Building Reports November 2016
Report Prepared By	: Administration Officer-Planning (K Smith)
	Information Officer-Development Services (J Corcoran)
Responsible Officer(s):	: A/Executive Director Development Services (P Camins)

**Responsible Officer's Signature** 

0		
P	ca	
1		

## RECOMMENDATION

PD151: RESOLUTION VOTING REQUIREMENT: SIMPLE MAJORITY

MOVED: COUNCILLOR TERRY SECONDED: COUNCILLOR MOIR

THAT Council NOTE the Planning and Building Reports for November 2016.

CARRIED 12-0

## BFAC005: RECEIVE THE MINUTES OF THE BUSH FIRE ADVISORY COMMITTEE MEETING HELD 24 NOVEMBER 2016

Proponent :	City of Albany
Attachment :	BFAC Meeting Minutes 24 November 2016
Report Prepared By :	Personal Assistant to ED Development Services (J Cobbold)
Responsible Officer(s): :	Acting Executive Director Development Services (P Camins)
Responsible Officer's Signature:	Pai

#### In Brief:

• Receive the minutes of the Bush Fire Advisory Committee meeting held on 24 November 2016.

## RECOMMENDATION

BFAC005: RESOLUTION VOTING REQUIREMENT: SIMPLE MAJORITY

MOVED: COUNCILLOR SMITH SECONDED: COUNCILLOR HOLLINGWORTH

THAT the minutes of the Bush Fire Advisory Committee meeting held on 24 November 2016 be RECEIVED.

CARRIED 12-0

# CSF283: FINANCIAL ACTIVITY STATEMENT – OCTOBER 2016

Proponent :	City of Albany
Report Prepared by :	Manager Finance (D Olde)
Responsible Officer :	Executive Director Corporate Services (M Cole)

hart ldr.

**Responsible Officer's Signature:** 

#### RECOMMENDATION

<u>8:04:10 PM</u> Councillor Mulcahy returned to the Chamber.

CSF283: RESOLUTION VOTING REQUIREMENT: SIMPLE MAJORITY

MOVED: COUNCILLOR DOWLING SECONDED: COUNCILLOR SMITH

THAT Council RECEIVE the Financial Activity Statement for the period ending 31 October 2016

CARRIED 13-0

CSF283: COMMITTEE RECOMMENDATION

MOVED: COUNCILLOR SMITH SECONDED: COUNCILLOR TERRY

THAT the Responsible Officer Recommendation be ADOPTED.

CARRIED 9-0

#### CSF283: RESPONSIBLE OFFICER RECOMMENDATION

THAT Council RECEIVE the Financial Activity Statement for the period ending 31 October 2016

#### BACKGROUND

- 1. The Statement of Financial Activity for the period ending 31 October 2016 has been prepared and is attached.
- 2. In addition to the statutory requirement to provide Council with a Statement of Financial Activity, the City provides Council with a monthly investment summary to ensure the performance of the investment portfolio is in accordance with anticipated returns and complies with the Investment of Surplus Funds Policy.

#### DISCUSSION

- 3. In accordance with section 34(1) of the *Local Government (Financial Management) Regulations 1996*, the City of Albany is required to prepare each month a Statement of Financial Activity reporting on the revenue and expenditure of the local authority.
- 4. The requirement for local governments to produce a Statement of Financial Activity was gazetted in March 2005 to provide elected members with a greater insight in relation to the ongoing financial performance of the local government.
- 5. Additionally, each year a local government is to adopt a percentage or value to be used in Statements of Financial Activity for reporting material variances. Variations in excess of \$50,000 are reported to Council.

6. These financial statements are still subject to further yearend adjustments and have not been audited by the appointed auditor.

"Please note that rounding errors may occur when whole numbers are used, as they are in the reports that follow. The 'errors' may be \$1 or \$2 when adding sets of numbers. This does not mean that the underlying figures are incorrect."

## STATUTORY IMPLICATIONS

- 7. Section 34 of the Local Government (Financial Management) Regulations 1996 provides:
  - A local government is to prepare each month a statement of financial activity reporting on the source and application of funds, as set out in the annual budget under regulation 22 (1)(d), for that month in the following detail –
    - a. annual budget estimates, taking into account any expenditure incurred for an additional purpose under section 6.8(1)(b) or (c);
    - b. budget estimates to the end of the month to which the statement relates;
    - c. actual amounts of expenditure, revenue and income to the end of the month to which the statement relate
    - d. material variances between the comparable amounts referred to in paragraphs (b) and (c); and
    - e. the net current assets at the end of the month to which the statement relates.
  - II. Each statement of financial activity is to be accompanied by documents containing
    - a. an explanation of the composition of the net current assets of the month to which the statement relates, less committed assets and restricted assets;
    - b. an explanation of each of the material variances referred to in sub regulation (1)(d); and
    - c. such other supporting information as is considered relevant by the local government.
  - III. The information in a statement of financial activity may be shown
    - a. according to nature and type classification;
    - b. by program; or
    - c. by business unit.
  - IV. A statement of financial activity, and the accompanying documents referred to in sub regulation (2), are to be
    - a. presented at an ordinary meeting of the council within 2 months after the end of the month to which the statement relates; and
    - b. recorded in the minutes of the meeting at which it is presented.

## POLICY IMPLICATIONS

- 8. The City's 2016/17 Annual Budget provides a set of parameters that guides the City's financial practices.
- 9. The Investment of Surplus Funds Policy stipulates that the status and performance of the investment portfolio is to be reported monthly to Council.

#### FINANCIAL IMPLICATIONS

- 10. Expenditure for the period ending 31 October 2016 has been incurred in accordance with the 2016/17 proposed budget parameters.
- 11. Details of any budget variation in excess of \$50,000 (year to date) follow. There are no other known events which may result in a material non recoverable financial loss or financial loss arising from an uninsured event.

File Number (Name of Ward) FM.FIR.2 - All Wards

# CSF284: LIST OF ACCOUNTS FOR PAYMENT – NOVEMBER 2016

Albany
Accounts for Payment
Accounting Officer (P Martin)
ve Director Corporate Services (M Cole)

**Responsible Officer's Signature:** 

~ Ald.

#### RECOMMENDATION

**CSF284: RESOLUTION** VOTING REQUIREMENT: SIMPLE MAJORITY

MOVED: COUNCILLOR DOWLING SECONDED: COUNCILLOR HOLLINGWORTH

That Council received the list of accounts authorised for payment under delegated authority to the Chief Executive Officer for the period ending 15 November 2016 totalling \$4,768,762.23.

CARRIED 13-0

CSF284: COMMITTEE RECOMMENDATION

MOVED COUNCILLOR DOWLING SECONDED COUNCILLOR PRICE

THAT the Responsible Officer Recommendation be ADOPTED.

CARRIED 9-0

CSF284: RESPONSIBLE OFFICER RECOMMENDATION

That Council received the list of accounts authorised for payment under delegated authority to the Chief Executive Officer for the period ending 15 November 2016 totalling \$4,768,762.23.

#### BACKGROUND

1. Council has delegated to the Chief Executive Officer the exercise of its power to make payments from the City's municipal and trust funds. In accordance with Regulation 13 of the Local Government (Financial Management) Regulations 1996, a list of accounts paid by the Chief Executive Officer is to be provided to Council.

#### DISCUSSION

2. The table below summarises the payments drawn from the municipal fund for the period ending 15 November 2016. Please refer to the Attachment to this report.

Municipal Fund	
Trust	\$27,240.00
Credit Cards	\$14,490.21
Payroll	\$1,208,356.91
Cheques	\$60,364.88
Electronic Funds Transfer	\$3,458,310.23
TOTAL	<u>\$4,768,762.23</u>

3. As at 15 November 2016, the total outstanding creditors, stands at \$1,296,158.00 and made up as follows:-

TOTAL	<u>\$1,296,158.00</u>
90 Days	\$6,269.36
60 Days	\$9,237.68
30 Days	\$806,474.58
Current	\$474,176.38

Cancelled cheques – Nil.

## STATUTORY IMPLICATIONS

- 4. Regulation 12(1)(a) of the *Local Government (Financial Management) Regulations 1996*, provides that payment may only be made from the municipal fund or a trust fund if the Local Government has delegated this function to the Chief Executive Officer or alternatively authorises payment in advance.
- 5. The Chief Executive Officer has delegated authority to make payments from the municipal and trust fund.
- 6. Regulation 13 of the *Local Government (Financial Management) Regulations* 1996 provides that if the function of authorising payments is delegated to the Chief Executive Officer, then a list of payments must be presented to Council and recorded in the minutes.

## POLICY IMPLICATIONS

7. Expenditure for the period to 15 November 2016 has been incurred in accordance with the 2016/2017 budget parameters.

#### FINANCIAL IMPLICATIONS

8. Expenditure for the period to 15 November 2016 has been incurred in accordance with the 2016/2017 budget parameters.

#### SUMMARY CONCLUSION

- 9. That list of accounts have been authorised for payment under delegated authority.
- 10. It is requested that any questions on specific payments are submitted to the Executive Director Corporate Services by 4pm of the day prior to the scheduled meeting time. All answers to submitted questions will be provided at the Committee meeting. This allows a detailed response to be given to the Committee in a timely manner.

File Number (Name of Ward)	:	FM.FIR.2 - All Wards
----------------------------	---	----------------------

# CSF285: DELEGATED AUTHORITY REPORTS

Proponent	: City of Albany
Attachments	: Executed Document and Common Seal Report
Report Prepared by	: Personal Assistant to the ED Corporate Services (H Bell)
Responsible Officer	: Chief Executive Officer (A Sharpe)

**Responsible Officer's Signature:** 

1	B
1	
0	Certin

## RECOMMENDATION

CSF285: RESOLUTION VOTING REQUIREMENT: SIMPLE MAJORITY

MOVED: COUNCILLOR DOWLING SECONDED: COUNCILLOR SUTTON

THAT Council RECEIVE the Delegated Authority Reports 16 October 2016 to 15 November 2016.

CARRIED 13-0

CSF285: COMMITTEE RECOMMENDATION

MOVED COUNCILLOR DOWLING SECONDED COUNCILLOR SMITH

THAT the Responsible Officer Recommendation be ADOPTED.

CARRIED 9-0

CSF285: RESPONSIBLE OFFICER RECOMMENDATION

THAT Council RECEIVE the Delegated Authority Reports 16 October 2016 to 15 November 2016.

# CSF286: TRANSFER OF LAND TENURE – ALBANY ENTERTAINMENT CENTRE

Land Description :	:	Lot 2 No 2 Toll Place, Albany
Proponent / Owner :	:	City of Albany
Report Prepared By :	:	Senior Lands Officer (N Crook)
Responsible Officers: :	:	Executive Director Corporate Services (M Cole)
		$\land$

**Responsible Officer's Signature:** 

in Alde

## STRATEGIC IMPLICATIONS

- 1. This item relates to the following elements of the City of Albany Strategic Community Plan 2023 and Corporate Business Plan 2014 2018:
  - **Key Theme:** 1 Smart, Prosperous & Growing.
     4 A Sense of Community
  - b. Strategic Objectives: 1.3 To develop and promote Albany as a unique and sought-after visitor location.
    4.1 To build resilient and cohesive communities with a strong sense of community spirit.
  - c. **Strategy:** 1.3.1 Encourage, support and deliver significant events that promote our region.

4.1.1 Facilitate and promote arts and cultural activities for all ages.

## Maps and Diagrams:



## In Brief:

- In April 2016, Council considered an item discussing the future management of the Albany Entertainment Centre and the operations model put forward by the Department of Culture and the Arts.
- Council resolved to give in-principle agreement for the City to transfer the land on which the AEC is built back to the State Government.
- The City has discussed this option with the Department of Lands and this Department has advised that a formal request is required under the provisions of the *Land Administration Act 1997* in order to transfer the land back to the Crown.
- It is recommended that Council request that the Minister for Lands accept the surrender of Lot 2 No 2 Toll Place held in fee simple by the City of Albany in order to create a Crown Reserve, with a future management order being granted to the Perth Theatre Trust.

## RECOMMENDATION

# CSF286: RESOLUTION VOTING REQUIREMENT: SIMPLE MAJORITY

MOVED: COUNCILLOR HAMMOND SECONDED: COUNCILLOR TERRY

THAT Council:

- (1) REQUESTS that the Minister for Lands accept, under Section 11 of the Land Administration Act 1997, the surrender of the fee simple for Lot 2 No 2 Toll Place held by the City of Albany under Certificate of Title Volume 2766 Folio 771;
- (2) REQUESTS that the Minister for Lands reserve Lot 2 No 2 Toll Place to the Crown, under Section 41 of the Land Administration Act 1997, for the purpose of Entertainment Centre (or similar purpose as may be preferred by the Department of Lands);
- (3) ADVISE the Minister for Lands of Council's support that, under Section 46 of the *Land Administration Act 1997*, the management order for this newly created reserve is placed with the Perth Theatre Trust.

CARRIED 13-0

CSF286: COMMITTEE RECOMMENDATION

MOVED COUNCILLOR HAMMOND SECONDED COUNCILLOR HOLLINGWORTH

THAT the Responsible Officer Recommendation be ADOPTED.

CARRIED 9-0

## CSF286: RESPONSIBLE OFFICER RECOMMENDATION

THAT Council:

- (1) REQUESTS that the Minister for Lands accept, under Section 11 of the *Land Administration Act 1997*, the surrender of the fee simple for Lot 2 No 2 Toll Place held by the City of Albany under Certificate of Title Volume 2766 Folio 771;
- (2) REQUESTS that the Minister for Lands reserve Lot 2 No 2 Toll Place to the Crown, under Section 41 of the Land Administration Act 1997, for the purpose of Entertainment Centre (or similar purpose as may be preferred by the Department of Lands);
- (3) ADVISE the Minister for Lands of Council's support that, under Section 46 of the *Land Administration Act 1997*, the management order for this newly created reserve is placed with the Perth Theatre Trust.

## BACKGROUND

- 2. In September 2007, the City entered into a Memorandum of Agreement with the State of Western Australia for the construction of the Albany Entertainment Centre (AEC). The City made contributions during construction, part of which was to Landcorp for buying the land.
- 3. In January 2013, the City received correspondence from Landcorp advising that the final payment for the land had been received and in accordance with the Memorandum of Agreement, the land title would be transferred to the City of Albany. This transfer was enacted in February 2013.
- 4. Since construction of the Albany Entertainment Centre (AEC) was completed in August 2010, the centre was managed firstly by AEG Ogden until 31 December 2014 and then by the Perth Theatre Trust.
- 5. In July 2015, the Minister for Planning, Culture and the Arts advised that the State Government would manage the AEC for a further five years and that the State Government would work closely with the City to develop an efficient and sustainable operating model for the AEC.
- 6. The item to Council in April 2016 discussed the management model put forward by the Department of Culture and the Arts and Council agreed to the establishment of an Operations Committee to provide immediate oversight of the operations of the AEC and prepare a business case for a new operational model.
- 7. As part of this April 2016 resolution, Council provided in-principle agreement for the City to transfer the land on which the AEC is constructed back to the State Government. This report will only deal with this aspect and does not intend on discussing the ongoing management of the AEC.

## DISCUSSION

- 8. The Department of Culture and the Arts has requested that Lot 2 No 2 Toll Place be transferred to the State Government, in favour of the Perth Theatre Trust, with effect before the end of the 2015/16 financial year. This land transfer is to reflect previous agreements that the State Government would continue to contribute towards operational costs and provide management services through the Perth Theatre Trust.
- 9. Given the Council's general preference that the State Government retain the ongoing management of the AEC, with financial contributions and involvement by the City, rather than the City assuming the full management of the facility, it is recommended that the land transfer be effected.
- 10. The land in question, Lot 2 No 2 Toll Place, is a 1.02ha lot which is designated as Special Use Zone (SU15) under the *Local Planning Scheme No 1*. This Special Use zone applies to the Albany Princess Royal Harbour Foreshore and sets use and development requirements for the different precincts in this zone. Nothing in the proposed transfer of land impacts on the requirements of the *Local Planning Scheme No 1*.
- 11. There are a number of easements, restrictive covenants and notifications on title that concern a range of matters i.e. drainage, sewer, electricity, motor vehicle parking, public access, access to Princess Royal Drive, noise impacts, Port operations, etc. These encumbrances on title will carry with the transfer of the land and should remain on title.

## **GOVERNMENT & PUBLIC CONSULTATION**

12. The City has discussed the ongoing management of the land with the Department of Culture and the Arts and other key stakeholders. The transfer of the land has also been discussed with the Department of Lands and this report responds to the concerns raised by this department.

## STATUTORY IMPLICATIONS

- 13. Section 11 of the *Land Administration Act 1997* provides for the Minister of Lands to acquire land in the public interest. This may occur through the surrender of land held in fee simple (freehold).
- 14. Section 41 of the *Land Administration Act* 1997 allows the Minister to reserve land to the Crown for one or more purposes in the public interest.
- 15. Section 46 of the *Land Administration Act 1997* allows the Minister to place the care, control and management of a reserve in an agency.
- 16. Section 3.58 of the *Local Government Act 1995* sets the requirements that must be observed to dispose of local government property. This part generally states that land must be sold via public auction or public tender, or otherwise following the public notification of the intent to dispose of land.
- 17. Regulation 30 of the *Local Government (Functions and General) Regulations 1996* states that land which is to be disposed of to the Crown in right of the State or Commonwealth or land which is disposed of to a department, agency or instrumentality of the Crown in the right of the State or Commonwealth is exempt from compliance with Section 3.58 of the Act.
- 18. In order to achieve compliance with the above, Council's resolution must reference the provisions of the *Land Administration Act 1997*, though it is noted that there are no requirements of the *Local Government Act 1995* which must be observed as part of this action.

## POLICY IMPLICATIONS

19. There are no policy implications relating to this item.

## **RISK IDENTIFICATION & MITIGATION**

20. The risk identification and categorisation relies on the City's Enterprise Risk and Opportunity Management Framework.

Risk	Likelihood	Consequence	Risk Analysis	Mitigation
<b>Reputation &amp; Financial.</b> Council rescinds its previous in-principle support to transfer the land, impacting on the existing management structures established with the State Government.	Unlikely	Major	Medium	City continue to negotiate a management agreement with the State Government that is acceptable to all parties.
<b>Reputation.</b> Public perception that the City is disposing of a valuable asset.	Possible	Minor	Medium	City make clear the financial implications to Council if this asset was retained and managed by the City into the future.

## FINANCIAL IMPLICATIONS

- 21. The City paid an amount of \$1,100,000 (including GST) to Landcorp to purchase Lot 2 No 2 Toll Place. This was part of the City's payment towards the construction of the AEC, as agreed under the 2007 Memorandum of Agreement with the State of Western Australia.
- 22. There are no financial implications associated with the transfer of the land to the State.

## LEGAL IMPLICATIONS

23. Assuming compliance with the relevant legislation is achieved, there are no other legal implications relevant to this item.

## ENVIRONMENTAL CONSIDERATIONS

24. There are no direct environmental considerations related to this item.

## ALTERNATE OPTIONS

25. Council may rescind its previous in-principle support and decide against the transfer of the land to the State Government. However, this may have implications for the ongoing management of the facility by the State Government and this presents a financial risk to the City.

## CONCLUSION

- 26. Council has previously provided in-principle support to the transfer of Lot 2 No 2 Toll Place, being the site of the Albany Entertainment Centre, to the State Government and indicated a willingness to work cooperatively with the Department of Culture and the Arts on the future management of the facility.
- 27. This item recommends that the formal processes to transfer this lot to the State be enacted. It is proposed that Council supports the creation of a Crown Reserve, with the management order being granted to the Perth Theatre Trust, as has been requested by the Department of Culture and the Arts.
- 28. This action supports the City's intent that the State Government remains actively involved with the operation and management of the Albany Entertainment Centre.

Consulted References	:	Local Government Act 1995
		Land Administration Act 1997
		Local Government (Functions and General) Regulations
File Number (Name of Ward)	:	CS.AGR.4
Previous Reference	:	OCM 27/9/2016 Item CSF021 (Confidential Item)
		OCM 26/4/2016 Item CSF237 (Confidential Item)

# CSF287: NEW LEASE – TREVOR WHEATCROFT – CHEYNE ROAD, CHEYNE BEACH

Land Description :	Portion of Crown Reserve 878 Lot 7442 on Deposited Plan 214689, the subject of Head Certificate of Title Volume LR3082 Folio 959, Cheyne Beach
Proponent :	Trevor Wheatcroft
Owner :	City of Albany
Report Prepared by :	Team Leader Property and Leasing (T Catherall)
Responsible Officer :	Executive Director Corporate Services (M Cole)
Responsible Officer's Signature:	Munt la.

## STRATEGIC IMPLICATIONS

- 1. This item relates to the following elements of the City of Albany Strategic Community Plan 2023 and Corporate Business Plan 2014-2018:
  - a. Key Theme: Civic Leadership
  - b. **Strategic Objective**: 5.1 To establish and maintain sound business and governance structures.
  - c. **Strategy**: 5.1.2 Develop informed and transparent decision making processes that meet our legal obligations

## Maps and Diagrams:



## In Brief:

- Council is requested to consider a new lease for Trevor Wheatcroft over Lot 7 Cheyne Road, for a term of 21 years in order to continue the existing use of accommodation associated with the commercial fishing industry at Cheyne Beach.
- All buildings and structrues are the liability of the lessee and the Lease is for the land only.
- The recommendation proposes that Council approve the new lease.

## RECOMMENDATION

CSF287: RESOLUTION VOTING REQUIREMENT: SIMPLE MAJORITY

MOVED: COUNCILLOR DOWLING SECONDED: COUNCILLOR HAMMOND

THAT Council APPROVE a new lease to Trevor Wheatcroft over Lot 7 Cheyne Road, Cheyne Beach, subject to:

- a) Lease purpose being "Accommodation associated with the Commercial Fishing Industry" in accordance with the Management Order for the reserve.
- b) Lease is conditional upon the lessee continuing to operate under a commercial fisherman's licence for the Cheyne Beach area issued by the Department of Fisheries Western Australia.
- c) Lease area being approximately 1876m<sup>2</sup> to be confirmed by survey.
- d) Lease rent to be determined by market valuation provided by a licensed Valuer.
- e) Rent reviews by market valuation every three years with Consumer Price Index applied for intervening years.
- f) Lease term being 21 years.
- g) Lease commencement date being 1 January 2017.
- h) All costs associated with the ongoing operations of the lease property being payable by the lessee.
- i) All costs associated with the preparation, execution and completion of the lease documentation being payable by the lessee.
- j) Pursuant to Section 18 of the *Lands Administration Act* 1997, the Minister for Lands consent being obtained.
- k) The proposed lease being advertised to comply with Section 3.58 of the *Local Government Act* 1995 requirements.
- I) Cheyne Beach Planning Policy will apply to future development approvals.
- m) Lease being consistent with Council Policy Property Management (Leases and Licences).

CARRIED 9-4

## Record of Vote

Against the Motion: Councillors Goode, Smith, Shanhun and Stocks

CSF287: COMMITTEE RECOMMENDATION

MOVED COUNCILLOR HAMMOND SECONDED COUNCILLOR DOWLING

THAT the Responsible Officer Recommendation be ADOPTED.

CARRIED 9-0

## CSF287: RESPONSIBLE OFFICER RECOMMENDATION

THAT Council APPROVE a new lease to Trevor Wheatcroft over Lot 7 Cheyne Road, Cheyne Beach, subject to:

- a) Lease purpose being "Accommodation associated with the Commercial Fishing Industry" in accordance with the Management Order for the reserve.
- b) Lease is conditional upon the lessee continuing to operate under a commercial fisherman's licence for the Cheyne Beach area issued by the Department of Fisheries Western Australia.
- c) Lease area being approximately 1876m<sup>2</sup> to be confirmed by survey.
- d) Lease rent to be determined by market valuation provided by a licensed Valuer.
- e) Rent reviews by market valuation every three years with Consumer Price Index applied for intervening years.
- f) Lease term being 21 years.
- g) Lease commencement date being 1 January 2017.
- h) All costs associated with the ongoing operations of the lease property being payable by the lessee.
- i) All costs associated with the preparation, execution and completion of the lease documentation being payable by the lessee.
- j) Pursuant to Section 18 of the *Lands Administration Act 1997*, the Minister for Lands consent being obtained.
- k) The proposed lease being advertised to comply with Section 3.58 of the *Local Government Act 1995* requirements.
- I) Cheyne Beach Planning Policy will apply to future development approvals.
- m) Lease being consistent with Council Policy Property Management (Leases and Licences).

## BACKGROUND

- 2. Crown Reserve 878 is under management order H359478 issued to the City of Albany with the power to lease, sub-lease or licence for the purpose of "Recreation, Camping, Holiday Accommodation, Accommodation Associated with the Fishing Industry and Fire Station" for any term not exceeding 21 years subject to the consent of the Minister for Lands.
- 3. Crown Reserve 878, with an area of approximately 115 hectares, is located at Cheyne Beach. The reserve is surrounded by approximately 3,500 hectares of National Park under the management of the Department of Parks and Wildlife.
- 4. The reserve currently hosts 29 holiday accommodation leases along Baxteri Road, seven leases for accommodation associated with the commercial fishing industry and one commercial fishing licence for access to the waterfront for fish loading operations, along Cheyne Road, Cheyne Beach.
- 5. In total there are 16 surveyed lots within Reserve 878 along Cheyne Road that are gazetted for the purpose of accommodation associated with the Cheyne Beach fishing industry. The City of Albany fire shed is situated on Lot 15 within this gazetted area. Only lots 2 and 3 are located on waterfront land.
- 6. The Cheyne Beach Caravan Park was originally part of Reserve 878 with this area being excised and is now freehold land adjacent to the 16 surveyed lots reserved for fishing accommodation land.

- 7. In January 1997 the former Shire of Albany entered into a lease agreement with Trevor Wheatcroft enabling him to formalise his fishing accommodation needs at Cheyne Beach.
- 8. The lease for a term of 10 years, commenced 1 January 1997 with a 10 year further term option exercised, is due to expire 31 December 2016. Current lease rental payable to the City, reviewed every second year by market valuation is \$2,500.00 plus GST per annum.
- 9. The lease granted for commercial fishing accommodation allowed the lessee to construct buildings and infrastructure on the land to support the commercial fishing activities. The lessee is responsible for providing adequate electricity supply, adequate potable water supply, an effluent disposal system and parking.
- 10. Commercial fishermen have been fishing the Cheyne Beach area in excess of 60 years and it is understood the family of the lessee have a long term association with the Cheyne Beach fishing industry.
- 11. Council in December 2015 approved new leases over lots 8, 9 and 11 Cheyne Road for accommodation associated with the commercial fishing industry for a term of 10 years with an option for a further 10 years.

## DISCUSSION

- 12. The lessee has requested a new lease for a 21 year term in order to retain the exisiting buildings on the lease site to continue his commercial fishing activities from Cheyne Beach.
- 13. A term of 21 years is consistent with other Cheyne Beach commercial fishing leases not located on waterfront land and consistent Council Policy Property Management (Leases and Licences).
- 14. A lease can be considered with commercial fishermen seeking accommodation at Cheyne Beach, provided they meet the following requirements:
  - a. the lessee is actively engaged in the fishing industry at Cheyne Beach;
  - b. the lessee holds a current commercial fishing licence issued by the Department of Fisheries Western Australia; and
  - c. the lessee will use the location for accommodation associated with the commercial industry for own or staff accommodation only.
- 15. It is noted that the lessee has provided a statutory declaration and provided a copy of the current commercial fishing licence in order to comply with the pre-conditions to lease.
- 16. In addition the lessee has met the obligations of the previous lease including payment of rent and outgoings and holding the required licences.
- 17. The proposed commercial fishing accommodation lease for Trevor Wheatcroft will have no impact on the City's Cheyne Beach Improvement Plan, as all of the proposed improvements under the Plan are outside of any existing lease area.
- 18. The proposed lease will be developed in line with Council Policy Property Management (Leases and Licences).

## **GOVERNMENT & PUBLIC CONSULTATION**

- 19. The Department of Lands will be consulted, as it is a requirement of Section 18 of the *Land Administration Act 1997* that the Minister for Land's consent is obtained.
- 20. Section 3.58 of the *Local Government Act 1995* defines the requirements for the disposal of property, including leased/licensed land and buildings. The Act requires the following:
  - a. A local government must give local public notice of the proposed lease/licence inviting submissions from the public, for a period of two weeks.
  - b. Any submissions are to be considered by Council and their decision with regard to those submissions, to be recorded in the minutes.
  - c. A local government can then proceed with the lease/licence.
- 21. The new lease will be advertised to comply with the requirements of Section 3.58 of the *Local Government Act 1995.*

## STATUTORY IMPLICATIONS

- 22. Section 18 the *Land Administration Act 1997* states that a person shall not assign, sell, transfer or otherwise deal with interests on Crown land or create or grant an interest in Crown land without the prior approval in writing of the Minister for Lands.
- 23. As this is Crown land, under Management Order held by the City, the Minister's consent will be sought.
- 24. Section 3.58 of the *Local Government Act 1995* defines the requirements for the disposal of property, including leased land and buildings including advertising requirements. The proposed lease will be advertised.
- 25. The Aboriginal Heritage Act 1972 applies to any place or object of importance to persons of Aboriginal descent and Section 17 of this Act makes it an offence to destroy, damage or alter in any way an Aboriginal site or object. This Act applies to known and unknown sites.
- 26. In past discussions with the local Noongar community regarding the Cheyne Beach area, including visits on site, it is known to staff that there are areas in this locality of significance to the Noongar community. A full Aboriginal Heritage Survey was recently undertaken to consider a range of future proposals in the Cheynes locality to manage any risk of disturbing Aboriginal cultural heritage.
- 27. Any future development needs to be considered in the context of the recommendation of the Heritage Survey.

## POLICY IMPLICATIONS

- 28. Council adopted a revised Property Management (Leases and Licences) Policy in July 2015.
- 29. The Policy aims to ensure that all requests for leases and licences will be treated in a fair and equitable manner using open and accountable methodology and in line with statutory procedures.
- 30. The recommendation is consistent with Council Policy Property Management (Leases and Licences).

## **RISK IDENTIFICATION & MITIGATION**

31. The risk identification and categorisation relies on the City's Enterprise Risk and Opportunity Management Framework.

Risk	Likelihood	Consequence	Risk Rating	Mitigation
<b>Reputation:</b> Renewal of lease not approved.	Unlikely	Moderate	Medium	Seek to negotiate terms to Council satisfaction.
Reputation:If new lease isnotapprovedaccommodationforthetheCheynes fishing industry willbe limited.	Unlikely	Moderate	Medium	Seek to negotiate terms to Council satisfaction.
<b>Reputation:</b> New lease not approved – lessee to remove buildings and make good the land – may lead to closure of fishing operations.	Possible	Moderate	Medium	City to manage lessee reaction in a measured way and ensure open communication with lessee.

## FINANCIAL IMPLICATIONS

- 32. All costs associated with the development, execution and completion of the lease documentation will be met by the lessee.
- 33. Lease rental to be determined by market valuation provided by a licensed Valuer.
- 34. The new lease rental will be placed into the Cheyne Beach Improvement Reserve for the purpose of facilitating community maintenance and enhancement projects in the Cheyne Beach locality.

## LEGAL IMPLICATIONS

35. The Deed will be prepared by City's lawyers, at lessee expense.

## **ENVIRONMENTAL CONSIDERATIONS**

36. There are no environment considerations.

## ALTERNATE OPTIONS

- 37. Council may:
  - a. Approve the proposed new lease; or
  - b. Decline the lease.
- 38. Should Council decline the lease, alternate accommodation may be sought by the lessee should they wish to reside at Cheyne Beach to undertake commercial fishing operations. This may prove difficult given limited land available for development within the reserve.
- 39. Should Council decline the lease, lessee may be required to vacate the property, demolish and remove all buildings and improvements and make good the land.

## SUMMARY CONCLUSION

- 40. The current Cheyne Beach Commercial Fishermans Accommodation lease for Trevor Wheatcroft over lot 7 Cheyne Road, Cheyne Beach is due to expire on 31 December 2016.
- 41. The lessee has requested a new lease for a term of 21 years, so he may continue his commercial fishing activities at Cheyne Beach.
- 42. The lessee is actively engaged in the commercial fishing industry at Cheyne Beach and holds the required commercial fishing licences.
- 43. It is recommended that the proposed new lease be supported.

Consulted References	:	<ul> <li>Council Policy – Property Management (Leases and Licences)</li> </ul>
		<ul> <li>Local Government Act 1995</li> <li>Land Administration Act 1997</li> </ul>
File Number (Name of Ward)	:	PRO227, A5603 (Kalgan Ward)
Previous Reference	:	OCM 14.07.2015 Item CSF181 OCM 15.12.2015 Item CSF210

# CSF288: PROPOSED RENAMING OF RESERVES 24616 AND 32688 CLIFF AND VIEW STREETS, KNOWN AS "COOINDA PARK"

Land Description	:	Reserve 24616 No 2-6 View Street, Albany Reserve 32688 No 5 Cliff Street, Albany
Proponent	:	Ms Carol Pettersen (via the Noongar Consultation Committee and via email 21 September 2016)
Owner	:	State of WA, management order with City of Albany
Attachments	:	<ol> <li>Items Attached under CONFIDENTIAL cover: Public Submissions Received in accordance with section 5.23(2)(b) of the Local Government Act 1995, being the personal affairs of any person.</li> </ol>
		<ol> <li>Supporting Information – evidence of Wandinyil Associations with Albany Region</li> </ol>
Report Prepared By	:	Senior Lands Officer (N Crook)
Responsible Officers:	:	Executive Director Corporate Services (M Cole)
Responsible Officer's Signature	<b>:</b>	And Car.

## STRATEGIC IMPLICATIONS

- 1. This item relates to the following elements of the City of Albany Strategic Community Plan 2023 and Corporate Business Plan 2014 2018:
  - a. **Key Theme**: 5 Civic Leadership
  - b. **Strategic Objective**: 5.1 To establish and maintain sound business and governance structures.

5.3 To engage effectively with our community.

c. **Strategy**: 5.1.2 Develop informed and transparent decision making processes that meet our legal obligations.

5.3.1 Develop structures and processes that engage the community

## Maps and Diagrams:



#### In Brief:

- Council has received a request to rename Reserves 24616 and 32688, both under the management of the City, from "Cooinda Park" to "Wandinyil (Tommy King) Reserve".
- It is a requirement of the Geographic Names Committee that prior to the renaming of any
  reserve, that the proposal be advertised for public comment. This public consultation
  period has been observed and 14 submissions have been received. Eight (8) submissions
  supported the proposal and six (6) submissions objected to the proposed renaming. One
  of the objections was a petition signed by 51 persons.
- One of the conditions of the Geographic Names Committee for the use of an Aboriginal name for a feature is that there must be majority support from all Indigenous groups in the area. In view of the feedback received during the public advertising period, this does not appear to have been achieved.
- It has been recommended that Council not support the proposed renaming, while reiterating its general support of dual naming actions where the requirements of the Geographic Names Committee can be achieved.

## RECOMMENDATION

#### CSF288: RESOLUTION VOTING REQUIREMENT: SIMPLE MAJORITY

MOVED: COUNCILLOR PRICE SECONDED: COUNCILLOR MOIR

THAT Council:

- 1. RESOLVE not to support the proposed renaming of "Cooinda Park", being Reserves 24616 and 32688 Cliff Street and View Street, to "Wandinyil (Tommy King) Reserve" because majority support has not been obtained and the requirements of the Geographic Names Committee cannot be achieved;
- 2. ADVISE all respondents that Council generally supports the use of Aboriginal names for features and the dual naming of significant features, provided that the requirements of the Geographic Names Committee can be achieved.

CARRIED 13-0

CSF288: COMMITTEE RECOMMENDATION

MOVED COUNCILLOR PRICE SECONDED COUNCILLOR HOLLINGWORTH

THAT the Responsible Officer Recommendation be ADOPTED.

CARRIED 9-0

CSF288: RESPONSIBLE OFFICER RECOMMENDATION

THAT Council:

- 1. RESOLVE not to support the proposed renaming of "Cooinda Park", being Reserves 24616 and 32688 Cliff Street and View Street, to "Wandinyil (Tommy King) Reserve" because majority support has not been obtained and the requirements of the Geographic Names Committee cannot be achieved;
- 2. ADVISE all respondents that Council generally supports the use of Aboriginal names for features and the dual naming of significant features, provided that the requirements of the Geographic Names Committee can be achieved.

## BACKGROUND

- 2. In 1994/95, a Friends group was formed by local residents to assist with the rehabilitation of Cooinda Park. This group worked with City officers on developing a management plan for this park, undertook weed control works and planting of native species, and hosted a naming competition for the park amongst local schools.
- 3. Council, at its meeting held on 23 May 1995, considered the names suggested in the competition and resolved to apply the name "Cooinda" to the park located between Cliff and View Streets.

- 4. The renaming of Cooinda Park was originally raised as a General Business item at the Noongar Consultation Committee held on 1 March 2016. The City undertook to report on the status of the park name at the next meeting.
- 5. At the Noongar Consultation Committee held on 15 June 2016, the City reported that Cooinda Park is not officially named by the Geographic Names Committee, though noting there is a sign on site with the name "Cooinda Park". The process for changing a park name was advised. At this meeting, the Committee asked if the name "Wandinyil (Tommy King) Reserve might be considered.

City officers were not aware of the actions from 1994/95 until this was raised in the public consultation period, as this data is not stored electronically.

- 6. City officers made further enquiries with the Geographic Names Committee on whether the alternate name might be considered and this agency advised that provided it received majority support of the Noongar community and the public consultation process was observed, it could be considered.
- 7. The proposed renaming was again raised at the Noongar Consultation Committee held on 12 September 2016, though several of the key members were not present at the meeting. It was decided to defer the matter until those members were able to be present. City officers did note that the Geographic Names Committee could accept this name with appropriate evidence of associations and following consultation with the community.
- 8. In September 2016, members of the Noongar community raised this renaming proposal directly with the City, both in favour of the proposal and objecting to the proposed name. The City decided at this time to initiate broader public consultation to seek further input on the proposed name.

## DISCUSSION

- 9. The naming of roads, parks and any topographic features is governed by the Geographic Names Committee, operating under the delegation of the Minister for Lands. At the outset of considering this request, the City contacted the Committee to determine the process to formally name this park. It was their advice that the following must occur in order for the request to be considered:
  - a. The Aboriginal name has to have majority support from all Aboriginal groups in the area;
  - b. There needs to be wider community consultation for the proposed name;
  - c. The name needs to have some verifiable evidence of its origin and source documents are mandatory;
  - d. Further input from an anthropologist / linguist who has support from the local community may be required to determine suitable pronunciation.
- 10. The proponent has submitted extensive evidence of Wandinyil's associations with Albany. This supporting information is attached to this item. It is recognised that Wandinyil (Tommy King) was a notable character in Albany's history and there appears to be sufficient evidence of his association with the Albany region.
- 11. The public consultation period for the proposed renaming commenced on 13 October 2016 and completed on 11 November 2016. Fourteen submissions were received, which included one petition with 51 signatories. The outcomes of the consultation are summarised as follows:

## In Support

- a. Eight (8) submissions supported the proposed renaming;
- b. Some of the submissions note that "Cooinda" is not an appropriate name, given that it is a casual use of an Aboriginal word which has been often used to describe a place or thing, though is not often relevant to the Aboriginal cultural beliefs and history of

the place to which it is applied. This submission notes that it is not relevant to the local Menang community, as the origins of this word are in New South Wales;

- c. One of the supporting submissions was from South Coast Natural Resource Management and it was discussed in their Aboriginal Reference Group. It could be assumed that this one submission supports the views of the people present at this meeting, given it was a resolution of this Group to make a supporting submission; and
- d. Four of the submissions specifically support the name of "Wandinyil", as a Noongar person with Menang ancestry, noting this renaming would pay respect to Noongar ancestors. Wandinyil is remembered as an entertainer, a warrior and a campaigner for Noongar rights.

## **Objections**

- e. Six (6) submissions objected to the proposed renaming, though one of these submissions is a petition signed by 51 persons, so 57 people have objected to the proposed renaming;
- f. The petition states that Tommy King is not recognised from Menang Country, as there is no history of this person's birth place. Those persons signing the petition do not recognise Tommy King's legacy and his associations with the Albany Noongar people;
- g. Three of the submissions note the work done by the Friends group in the past and the previous naming competition that occurred. The name of "Cooinda Park" was unveiled in July 1995 in a ceremony hosted by the then Mayor, Annette Knight;
- h. One submission notes that this is a well-established name in the neighbourhood, having been in place for over 20 years;
- i. One of the submissions objects to the naming of features after people, given that it has the potential to create a sense of ownership by that person's family. The submission supports the use of Menang Noongar names, though preferring the use of animal or bird names; and
- j. One objection would like to keep the name of Cooinda, whilst also supporting the use of the name Wandinyil.
- 12. While it is not possible to know the ancestry of those people having signed the petition, many have the surname of the prominent Noongar families within Albany. It could be reasonably determined that majority support of the Aboriginal groups in the area has not been obtained.
- 13. In view that majority support of the Aboriginal groups has not been obtained, it is highly unlikely that the Geographic Names Committee would support this renaming proposal. It is noted that the name of "Cooinda Park" does have associations with the local community and has previously been supported by Council.
- 14. The petition also raises concerns with the composition of the Noongar Consultation Committee. This Committee was formed in early 2015 as an interim measure for consultation with the Noongar community, pending the finalisation of the South West Settlement. The City previously referred matters to the South West Aboriginal Land and Sea Council, though in early 2015 this organisation was largely consumed with Native Title matters and was finding it difficult to also comment on the City's projects and works.
- 15. The Noongar Consultation Committee confirmed the interim status of this committee and determined the membership of the group, being all those members of the Working Party (the decision making group of the South West Aboriginal Land and Sea Council) who were resident in Albany. Both City officers and the Committee have been clear that once a Regional Body is formed, as is proposed under the South West Settlement, the City's committee will cease and the City will defer to the Regional Body.

16. City officers are aware of the concerns regarding the membership of the Committee, though use of the Working Party membership appears to be a fair approach and is consistent with past practices, given it is these members that would have been commenting on City works when matters were referred to the South West Aboriginal Land and Sea Council. City officers are reviewing this position on a regular basis and taking advice on the progress of the Native Title Settlement. It is likely that the Regional Body will be operative in mid-2017.

## **GOVERNMENT & PUBLIC CONSULTATION**

- 17. The procedure for amending the name of a park has been clarified with the Geographic Names Committee of Landgate.
- 18. A public consultation programme on the proposed renaming has been undertaken, including:
  - a. Direct mail out to adjoining and nearby residents;
  - b. Direct mail out to the members of the Noongar Consultation Committee;
  - c. Advertisements in the local newspaper; and
  - d. Signs on site (adjoining the existing Cooinda Park sign).

## STATUTORY IMPLICATIONS

19. Clause 26 (2) of the Land Administration Act 1997 allows the Minister of Lands to name, rename and cancel the name of any topographical feature, road or reserve.

## POLICY IMPLICATIONS

- 20. The Geographic Names Committee has produced a document called *Policies and Standards for Geographical Naming in Western Australia (2015)* which sets the policies to be applied to the naming of features. This requirements detailed in this document are referenced throughout this item.
- 21. There are no Council policies relating to the naming of features and the City defers to the requirements of the Geographic Names Committee, as the agency responsible for approving the naming of features.

## **RISK IDENTIFICATION & MITIGATION**

22. The risk identification and categorisation relies on the City's Enterprise Risk And Opportunity Management Framework.

Risk	Likelihood	Consequence	Risk Analysis	Mitigation
<b>Reputation.</b> Council supports the proposed renaming in light of substantial public objection.	Possible	Moderate	Medium	City indicate its support of naming actions that reflect the City's local Noongar history.
<b>Reputation.</b> Council does not support the proposed renaming and this may be perceived as a lack of support for the local Noongar community.	Likely	Minor	Medium	City must adhere to the requirements of the Geographic Names Committee and needs to convey these requirements to affected parties.

## FINANCIAL IMPLICATIONS

23. There is a sign on site at present that, in the event the park is renamed, would require replacement. The City's Reserves team has indicated that this sign is aging and would likely require replacement in the future regardless of the renaming action. This would be done as part of the Developed Reserves line item.

# **CSF288**

## LEGAL IMPLICATIONS

24. There are no legal implications related to this item.

## **ENVIRONMENTAL CONSIDERATIONS**

25. There are no direct environmental considerations related to this item.

## ALTERNATE OPTIONS

- 26. Council may:
  - a. Support the proposal to rename Cooinda Park to "Wandinyil (Tommy King) Reserve and seek approval from the Geographic Names Committee;
  - b. Support the proposal to rename Cooinda Park, though seeking an alternate Aboriginal word that is relevant to the local Noongar community and would achieve majority support; or
  - c. Not support the proposal to rename Cooinda Park given the historic associations this name has for the local community and that the requirements of the Geographic Names Committee are unlikely to be achieved.

#### CONCLUSION

- 27. The naming of Cooinda Park was determined by Council in 1995, following a competition held amongst local primary schools. Based on the submissions received, it is clear that this name has some historic associations for local residents.
- 28. The proposal to rename the park to "Wandinyil (Tommy King) Reserve" has received a substantial number of objections. As such, it is unlikely that this proposed name would meet the requirements of or be supported by the Geographic Names Committee.
- 29. Generally, the use of Aboriginal language for the naming or dual naming of features should be supported to recognise the importance of the Menang Noongar ancestry of this region, though names must receive the majority support of the Noongar community.
- 30. It is recommended that Council not support the proposed renaming action.

Consulted References	:	Land Administration Act 1997		
		Policies and Standards for Geographical Naming in Western		
		Australia (2015)		
File Number (Name of Ward)	:	PR.NAM.1		
Previous Reference	:	OCM 23 May 1995 Item 7.39.8		

# CSF289: ORDINARY COUNCIL MEETING DATES AND COMMITTEE PLANNING MEETING CALENDAR

Proponent :	City of Albany
Attachments :	Attachment 1 – Council and Committee Meeting
	Schedule 2017
	Attachment 2 – Elected Member Committee Membership
	as at 28/11/2016
:	Manager Governance and Risk (S Jamieson)
Responsible Officer :	Chief Executive Officer (A Sharpe)
Responsible Officer's Signature:	Allen

## STRATEGIC IMPLICATIONS

- 1. This item relates to the following elements of the City of Albany Strategic Community Plan 2023 and Corporate Business Plan 2014-2018:
  - a. Key Theme: 5. Civic Leadership.
  - b. **Objective:** 
    - 5.1. To establish and maintain sound business and governance structures.
    - 5.3 To engage effectively with our community.

## c. Strategy:

- 5.1.2 Develop informed and transparent decision making processes that meet our legal obligations.
- 5.3.1 Develop structures and processes that engage the community.
- 5.3.2 Improve community engagement processes and platforms.

## In Brief:

• Council is requested to adopt the proposed ordinary council meeting and committee meeting schedule for 2017.

## RECOMMENDATION

## CSF289: RESOLUTION VOTING REQUIREMENT: SIMPLE MAJORITY

MOVED: COUNCILLOR HOLLINGWORTH SECONDED: COUNCILLOR GOODE

THAT Council, for the purpose of public notice:

## (1) APPROVE the following meeting dates for Committee meetings for 2017:

Commercial, Community & Corporate Services	Development & Infrastructure Services
No Meetings Schedul	led for January 2017
Tuesday 14 February 2017	Wednesday 15 February 2017
Tuesday 14 March 2017	Wednesday 15 March 2017
Tuesday 11 April 2017	Wednesday 12 April 2017
Tuesday 9 May 2017	Wednesday 10 May 2017
Tuesday 13 June 2017	Wednesday 14 June 2017
Tuesday 11 July 2017	Wednesday 12 July 2017
Tuesday 8 August 2017	Wednesday 9 August 2017
Tuesday 12 September 2017	Wednesday 13 September 2017
Tuesday 10 October 2017	Wednesday 11 October 2017
Tuesday 14 November 2017	Wednesday 15 November 2017
Tuesday 5 December 2017	Wednesday 6 December 2017

- (2) APPROVE the proposed meeting dates for ordinary meetings of Council, for the next 12 months:
  - January 2017 (No meetings scheduled)
  - 28 February 2017
  - 28 March 2017
  - 26 April 2017 (Tuesday 25 April is ANZAC Day Public Holiday)
  - 23 May 2017
  - 27 June 2017
  - 25 July 2017
  - 22 August 2017
  - 26 September 2017
  - 24 October 2017
  - 28 November 2017
  - 19 December 2017 (third Tuesday)

(3) APPROVE the attached Council and Committee Meetings Calendar.

CARRIED 13-0

## CSF289: COMMITTEE RECOMMENDATION

MOVED COUNCILLOR SMITH SECONDED COUNCILLOR TERRY

THAT the Responsible Officer Recommendation be ADOPTED

CARRIED 9-0

## CSF289: RESPONSIBLE OFFICER RECOMMENDATION

THAT Council, for the purpose of public notice:

(1) APPROVE the following meeting dates for Committee meetings for 2017:

Commercial, Community & Corporate Services	Development & Infrastructure Services	
No Meetings Schedul	ed for January 2017	
Tuesday 14 February 2017	Wednesday 15 February 2017	
Tuesday 14 March 2017	Wednesday 15 March 2017	
Tuesday 11 April 2017	Wednesday 12 April 2017	
Tuesday 9 May 2017	Wednesday 10 May 2017	
Tuesday 13 June 2017	Wednesday 14 June 2017	
Tuesday 11 July 2017	Wednesday 12 July 2017	
Tuesday 8 August 2017	Wednesday 9 August 2017	
Tuesday 12 September 2017	Wednesday 13 September 2017	
Tuesday 10 October 2017	Wednesday 11 October 2017	
Tuesday 14 November 2017	Wednesday 15 November 2017	
Tuesday 5 December 2017	Wednesday 6 December 2017	

- (2) APPROVE the proposed meeting dates for ordinary meetings of Council, for the next 12 months:
  - January 2017 (*No meetings scheduled*)
  - 28 February 2017
  - 28 March 2017
  - 26 April 2017 (*Tuesday 25 April is ANZAC Day Public Holiday*)
  - 23 May 2017
  - 27 June 2017
  - 25 July 2017
  - 22 August 2017
  - 26 September 2017
  - 24 October 2017
  - 28 November 2017
  - 19 December 2017 (third Tuesday)
- (3) APPROVE the attached Council and Committee Meetings Calendar.

## BACKGROUND

- 2. At the Ordinary Council Meeting held on 24 February 2015, Council resolved to cease holding Agenda Briefing Sessions effective March 2015.
- 3. At the Ordinary Council Meeting held on 22 November 2016 Council dissolved the previous standing committees, with the new committee structure commencing on 1 February 2017.
- 4. The Commercial, Community and Corporate Services Committee and the Development and Infrastructure Services Committee were established and their respective Terms of Reference adopted.

## DISCUSSION

- 5. The Agenda for the Ordinary Council Meetings is comprised of reports presented to Council Committees. In order to facilitate the timely presentation of these reports to Council for decision making, Council Committee meetings are scheduled to be held prior to the ordinary council meeting.
- 6. Currently ordinary meetings of Council and committee meetings are scheduled at 6.00pm on the basis that all meetings should be held outside normal working hours to enable attendance by all Councillors and interested members of the public. However, Council may consider this is an appropriate time to review the start time of meetings.

## **GOVERNMENT & PUBLIC CONSULTATION**

- 7. The proposed date for the Ordinary Council Meeting for the month of October has been scheduled to not conflict with local government elections that are historically held on the third weekend of October.
- 8. ANZAC Day falls on Tuesday 25 April 2017, and is a Public Holiday. The Ordinary Council Meeting due to be held on that date has been rescheduled to Wednesday 26 April 2017.

## STATUTORY IMPLICATIONS

- 9. It is a statutory requirement for Council to give Local Public Notice at least once each year of when Council plans to hold Council and Committee meetings that are open to public attendance.
- 10. Local Government Act 1995, s 5.25(1)(g) and as prescribed by the Local Government (Administration) Regulations 1996, Regulation 12:

(1) At least once each year a local government is to give local public notice of the dates on which and the time and place at which —

(a) the ordinary council meetings; and

(b) the committee meetings that are required under the Act to be open to members of the public or that are proposed to be open to members of the public, are to be held in the next 12 months.

(2) A local government is to give local public notice of any change to the date, time or place of a meeting referred to in sub-regulation (1).

11. Appointment of elected members to a committee requires an Absolute Majority.

#### POLICY IMPLICATIONS

12. There are no policy implications related to this item.

## **RISK IDENTIFICATION & MITIGATION**

13. The risk identification and categorisation relies on the City's Enterprise Risk and Opportunity Management Framework.

Risk	Likelihood	Consequence	Risk	Mitigation
			Analysis	
Legal and Compliance. Local Public Notice is not given of the dates and times at which the Ordinary Council Meetings will be held.	Unlikely	Moderate	Medium	Noting date and times may be subject to change, the proposed Council and Committee Meeting times and dates are approved for the purpose of public advertising.

## FINANCIAL IMPLICATIONS

14. A budget line exists for the cost of giving public notice and advertising.

## LEGAL IMPLICATIONS

- 15. Local public notice must be given to ensure legislative compliance.
- 16. Changes to dates and times must also be advertised publically.

## ENVIRONMENTAL CONSIDERATIONS

17. There are no direct environmental considerations related to this item; however an efficient meeting schedule will reduce wasted resources (time, travel, and office consumables).

## ALTERNATE OPTIONS

18. Council may consider alternate days, dates, committee meeting order and timings.

## SUMMARY CONCLUSION

19. It is recommended that the proposed 2017 Meeting Calendar be approved, noting that dates can be changed if required.

Consulted References	:	Local Government Act 1995
File Number (Name of Ward)	•	<ul> <li>(All Wards)</li> <li>Airport Emergency Committee – ES.MEE.5</li> <li>Audit and Risk Committee - FM.MEE.3</li> <li>Bush Fire Advisory Committee – ES.MEE.1</li> <li>Local Emergency Management Committee – ES.MEE.5</li> <li>Ordinary Council Meeting - GO.COM.3</li> <li>Commercial, Community &amp; Corporate Services Committee CR.MEE.12</li> </ul>
		<ul> <li>Development and Infrastructure Services Committee CR.MEE.13</li> </ul>
Previous References	•••	OCM 15/12/2015 Report Item CSF212 OCM 22/11/2016 Report Item CSF280

# **CSF290: FINANCIAL ACTIVITY STATEMENT – NOVEMBER 2016**

Proponent :	City of Albany
Report Prepared by :	Manager Finance (D Olde)
Responsible Officer :	Executive Director Corporate Services (M Cole)
	0

**Responsible Officer's Signature:** 

#### RECOMMENDATION

CSF290: RESOLUTION VOTING REQUIREMENT: SIMPLE MAJORITY

MOVED: COUNCILLOR SUTTON SECONDED: COUNCILLOR TERRY

THAT Council RECEIVE the Financial Activity Statement for the period ending 30 November 2016

land lah.

CARRIED 13-0

CSF290: COMMITTEE RECOMMENDATION

MOVED: COUNCILLOR SMITH SECONDED: COUNCILLOR TERRY

THAT the Responsible Officer Recommendation be ADOPTED.

CARRIED 9-0

CSF290: RESPONSIBLE OFFICER RECOMMENDATION

THAT Council RECEIVE the Financial Activity Statement for the period ending 30 November 2016

## BACKGROUND

- 1. The Statement of Financial Activity for the period ending 30 November 2016 has been prepared and is attached.
- 2. In addition to the statutory requirement to provide Council with a Statement of Financial Activity, the City provides Council with a monthly investment summary to ensure the performance of the investment portfolio is in accordance with anticipated returns and complies with the Investment of Surplus Funds Policy.

#### DISCUSSION

- 3. In accordance with section 34(1) of the *Local Government (Financial Management) Regulations 1996*, the City of Albany is required to prepare each month a Statement of Financial Activity reporting on the revenue and expenditure of the local authority.
- 4. The requirement for local governments to produce a Statement of Financial Activity was gazetted in March 2005 to provide elected members with a greater insight in relation to the ongoing financial performance of the local government.
- 5. Additionally, each year a local government is to adopt a percentage or value to be used in Statements of Financial Activity for reporting material variances. Variations in excess of \$50,000 are reported to Council.
- 6. These financial statements are still subject to further yearend adjustments and have not been audited by the appointed auditor.

CSF290

"Please note that rounding errors may occur when whole numbers are used, as they are in the reports that follow. The 'errors' may be \$1 or \$2 when adding sets of numbers. This does not mean that the underlying figures are incorrect."

## STATUTORY IMPLICATIONS

- 7. Section 34 of the Local Government (Financial Management) Regulations 1996 provides:
  - I. A local government is to prepare each month a statement of financial activity reporting on the source and application of funds, as set out in the annual budget under regulation 22 (1)(d), for that month in the following detail
    - a. annual budget estimates, taking into account any expenditure incurred for an additional purpose under section 6.8(1)(b) or (c);
    - b. budget estimates to the end of the month to which the statement relates;
    - c. actual amounts of expenditure, revenue and income to the end of the month to which the statement relate
    - d. material variances between the comparable amounts referred to in paragraphs (b) and (c); and
    - e. the net current assets at the end of the month to which the statement relates.
  - II. Each statement of financial activity is to be accompanied by documents containing
    - a. an explanation of the composition of the net current assets of the month to which the statement relates, less committed assets and restricted assets;
    - b. an explanation of each of the material variances referred to in sub regulation (1)(d); and
    - c. such other supporting information as is considered relevant by the local government.
  - III. The information in a statement of financial activity may be shown
    - a. according to nature and type classification;
    - b. by program; or
    - c. by business unit.
  - IV. A statement of financial activity, and the accompanying documents referred to in sub regulation (2), are to be
    - a. presented at an ordinary meeting of the council within 2 months after the end of the month to which the statement relates; and
    - b. recorded in the minutes of the meeting at which it is presented.

## POLICY IMPLICATIONS

- 8. The City's 2016/17 Annual Budget provides a set of parameters that guides the City's financial practices.
- 9. The Investment of Surplus Funds Policy stipulates that the status and performance of the investment portfolio is to be reported monthly to Council.

## FINANCIAL IMPLICATIONS

- 10. Expenditure for the period ending 30 November 2016 has been incurred in accordance with the 2016/17 proposed budget parameters.
- 11. Details of any budget variation in excess of \$50,000 (year to date) follow. There are no other known events which may result in a material non recoverable financial loss or financial loss arising from an uninsured event.

File Number (Name of Ward) FM.FIR.2 - All Wards

# CSF291: PARTIAL SURRENDER, EXTENSION AND VARIATION OF LEASE AND CONSENT DEEDS – ELECTRICITY GENERATION AND RETAIL CORPORATION T/A SYNERGY – ALBANY AND GRASMERE WIND FARM LEASES

Land Description :	Portion of Crown Reserve 13773 Portion of Lot 501 on Deposited Plan 60582, and being Part of the land comprised in Crown Land Title Volume LR3159 Folio 806
Proponent :	Electricity Generation and Retail Corporation (ABN 58 673 830 106) trading as Synergy
Owner :	Crown
Attachments :	Copy of Council Resolution OCM 25/03/2014 Item CSF063
Report Prepared by :	Team Leader Property and Leasing (T Catherall)
Responsible Officer :	Executive Director Corporate Services (M Cole)
Responsible Officer's Signature:	Amer La.

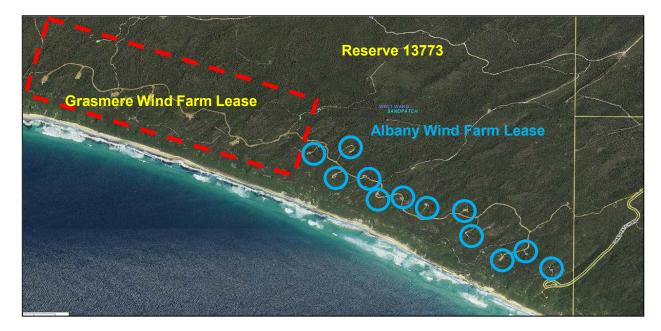
## CONFIDENTIAL

It is recommended that if discussion is required in regards to details contained within the Confidential Report, that the matters are discussed behind closed doors, in accordance with section 5.23(2)(c) & (e)(ii) of the Local Government Act 1995, being: a contract which may be entered into and information that has commercial value.

## STRATEGIC IMPLICATIONS

- 1. This item relates to the following elements of the City of Albany Strategic Community Plan 2023 and Corporate Business Plan 2014-2018:
  - a. Key Theme: Civic Leadership
  - b. **Strategic Objective**: 5.1 To establish and maintain sound business and governance structures.
  - c. **Strategy**: 5.1.2 Develop informed and transparent decision making processes that meet our legal obligations

## Maps and Diagrams:



## In Brief:

- Council is requested to consider the proposal presented by Synergy to amend the two existing leases over portion of Reserve 13773, Sand Patch for the Albany and Grasmere Wind Farms.
- The proposal seeks to extend the term of the existing leases, the ability to assign to a new entity and consent for the new entity to obtain finance to support the ongoing operations of several renewal energy assets (both existing and proposed).
- Synergy has stated that the viability of the Albany and Grasmere Wind Farms are at risk beyond 2021 without the proposed finance and some form of external investment.
- The proposal also provides the City an opportunity to negotiate the lease area to facilitate the Munda Biddi Trail realignment, which was approved by Council in 2014 and has not been finalised by Synergy.
- The Department of Lands have provided preliminary feedback supporting the Synergy proposal in-principle, subject to reviewing final documents and Council approval.
- The City's insurer LGIS has advised they do not have any concerns with the Synergy proposal, and will further review the Consent Deed once finalised.
- Synergy advise the timing is critical and require Council agreement to proceed by 14 December 2016. Synergy have also noted that due to election uncertainty it is not known if the funding and, therefore this project, will be possible post Q1 2017.
- This report does not raise any objections to the proposal presented and it is recommended that the amendments proposed by Synergy are supported.

## <u>8:26:09 PM</u>

## CSF291: RESOLUTION VOTING REQUIREMENT: SIMPLE MAJORITY

MOVED: COUNCILLOR SUTTON SECONDED: COUNCILLOR GOODE

THAT the meeting move behind closed doors to discuss CSF291: Partial Surrender, Extension and Variation of Lease and Consent Deeds-Electricity Generation and Retail Corporation T/A Synergy-Albany and Grasmere Wind Farm Leases.

CARRIED 13-0

Mr Clement Chan from Synergy addressed Council behind closed doors prior to consideration of this report by Council. Following his address, a brief question and answer session was conducted. Mr Chan then left the Chamber.

## <u>8:33:19 PM</u>

CSF291: RESOLUTION VOTING REQUIREMENT: SIMPLE MAJORITY

MOVED: COUNCILLOR SUTTON SECONDED: COUNCILLOR GOODE

THAT the meeting come out from behind closed doors to resolve CSF291: Partial Surrender, Extension and Variation of Lease and Consent Deeds-Electricity Generation and Retail Corporation T/A Synergy-Albany and Grasmere Wind Farm Leases.

CARRIED 13-0

## RECOMMENDATION

#### CSF291: RESOLUTION VOTING REQUIREMENT: SIMPLE MAJORITY

MOVED: COUNCILLOR HAMMOND SECONDED: COUNCILLOR DOWLING

That Council:

- 1. APPROVE the following lease documentation for the Albany Wind Farm Lease held by Synergy over portion of Reserve 13773:
  - a. Extension and Variation of Lease
  - b. Consent Deed
- 2. APPROVE the following lease documentation for the Grasmere Wind Farm lease held by Synergy over portion of Reserve 13773:
  - a. Partial Surrender of Lease
  - b. Extension and Variation of Lease
  - c. Consent Deed
- 3. SUBJECT TO:
  - a. All other terms of the original Albany Wind Farm Lease dated 1 May 2002 to apply.
  - b. All other terms of the original Grasmere Wind Farm Lease dated 26 October 2010 to apply.
  - c. Pursuant to Section 18 of the *Lands Administration Act 1997*, the Minister for Lands consent being obtained.
  - d. Synergy to meet costs up to a maximum amount per document of \$1,500 plus GST for the preparation, negotiation and execution of the four (4) Extension/Variation and Consent Deeds.
  - e. City to meet costs associated with the preparation, negotiation and execution of the Partial Surrender of Lease, in support of the Munda Biddi Trail Realignment project. CARRIED 13-0

BACKGROUND

- 2. Sand Patch Reserve 13773 is under Management Order H518229 issued to the City of Albany with the power to lease, sub-lease or licence for the purpose of "Conservation, Recreation, Water Supply and Wind and Wave Energy Power Generation" for any term not exceeding 30 years subject to the consent of the Minister for Lands.
- 3. Reserve 13773 is a "C" class reserve, with an area of approximately 1652 hectares, is located at Lot 501 Sand Patch Road, Sand Patch. The City currently has two lease agreements with Synergy for wind farms over the reserve.

## Albany Wind Farm Lease (Albany Lease)

- 4. Council granted a new lease to Western Power (now Synergy) over portion of Reserve 13773, Sand Patch for a term of 21 years, commencing 21 March 2002 and expiring 20 March 2023 for the purpose of Wind Power Generation.
- 5. The annual rent payable on the commencement of the lease was the equivalent to the minimum rate and subject to CPI review each year. The rent payable is currently \$574.16 (plus GST) per annum. If Synergy cease to be a statutory corporation, then every three years the rent will be subject to a market review.
- 6. Synergy lease the 12 wind turbine footprint sites only, each approximately 676m<sup>2</sup> and hold a licence to use the access track and install cables.

- 7. Synergy constructed the access track, wind farm carpark with viewing platform, information enclosure and installed 12 wind turbines and associated cabling. In addition Synergy constructed two new Bibbulmun campsites, known as Sand Patch and Mutton Bird and removed the Hidden Valley campsite due to the wind farm impact on this site.
- 8. The City constructed the public toilets with joint funding from Tourism WA and Synergy and now maintain the carpark, public toilets, viewing platform, information enclosure and access track.

## Grasmere Wind Farm Lease

- 9. Council granted a new lease to Verve Energy (now Synergy) over portion of Reserve 13773, Sand Patch for a term of 30 years, commencing 26 October 2010 and expiring 25 October 2040 for the purpose of Wind Power Generation.
- 10. The current annual rent payable is \$7,421.82 (plus GST) per annum and subject to CPI review each year.
- 11. In addition to an annual rental, Synergy paid an 'up front' amount of \$650,000 for the Grasmere Lease. \$250,000 was put towards sealing Sand Patch Road that leads to the wind farm and the balance of \$400,000 went towards the construction of the ANZAC Peace Park.
- 12. In contrast to the Albany Lease, the Grasmere Lease is currently an entire parcel of land approximately 109ha incorporating the 6 wind turbines, associated cabling and access track.
- 13. Synergy constructed the access road, six turbines and associated cabling.
- 14. The City maintains the access track with the ability to recoup these costs from Synergy, though the City has not been on costing the maintenance charges to date.

## Munda Biddi Trail Realignment

- 15. In response to community and other agencies concerns regarding the safety and amenity of the existing Munda Biddi Trail along Lower Denmark Road, the City proposed a trail realignment traversing the wind farm land leased and licensed to Synergy.
- 16. At OCM 25 March 2014 Item CSF063, Council approved a partial surrender of lease for Grasmere and variations to both the Albany and Grasmere Lases to clearly acknowledge existing public use of the access track and the new use by trail users of the access track.
- 17. Since this time the trail realignment project has been put on hold due to the Department of Parks and Wildlife being unsuccessful in securing funding to complete the works.
- 18. The City continued to pursue the finalisation of the lease documentation with Synergy in order to achieve consistency between the Albany and Grasmere Leases and to regain control of the access road for the Munda Biddi Trail realignment.
- 19. The changes to the Grasmere Lease would result in a similar arrangement to the Albany Lease whereby the lease would cover turbine footprints only with a licence to use the access track. This also makes access to the track possible, given the conversion from an exclusive occupancy to a non-exclusive right to use.
- 20. To date Synergy has not signed the amended lease documentation.

## DISCUSSION

Synergy proposes the following changes to the lease arrangements:

## 21. Extension of Lease terms

An extension of term to both the Albany (39 years in total) and Grasmere Lease (31 years in total) terms until 31 December 2041 to reflect the operating life of the assets and achieve a common expiry date.

Officer comment: These extensions are in excess of the maximum 30 year term permitted under the Management Order of Reserve 13773. The Department of Lands have advised that a lease term of up to 30 years can be approved at officer level. However a longer term would require a variation to the current Management Order through the Minister of Lands. The Department has indicated it will support the variation of the Management Order to accommodate the Synergy proposal subject to Council's approval. The Department further indicated that it will endeavour to process the required Management Order amendment for lodgement at Landgate by end of January 2017.

## 22. Assignment provisions

Synergy is currently reviewing its renewable investment strategy and would like the flexibility to assign the lease in the future, should it choose to partner with third parties with respect to its renewables portfolio. As such they have requested the ability to assign the Albany and Grasmere Leases to the new entity, if such partnerships are considered in the future, with the consent of the City and the Minister of Lands.

Officer comment: At this time, Synergy are unable to disclose whether the lease will be assigned and to what entity. However it is noted that the City will have to provide consent to any future assignment and seek the approval of the Minister for Lands in order to comply with section 18 of the Land Administration Act 1997.

#### 23. Rent review on assignment

Synergy note that proposed assignment provisions do not trigger any review of the rent. Synergy state that this amendment is critical for providing investor certainty as to the level of rent under the Albany and Grasmere Leases following any assignment to the special purpose entity. The level of rent feeds into Synergy's long term financial viability models. In particular, under the Grasmere Lease, the City is currently able to review the rent upon an assignment of the Grasmere Lease to an entity that does not fall into a specific category (e.g. a related body corporate of Synergy), but the Grasmere Lease does not specify how the rent would be reviewed in these circumstances.

Officer comment: The City under this arrangement will forego a contractual right to review the rent under the leases on assignment.

## 24. Shared access track use – Indemnity, Maintenance and Signage

Synergy have agreed to the majority of amendments requested by the City to relevant shared access rights and use of the access track. Synergy note this will increase their risk however are prepared to accept this position subject to Council approval of other amendments proposed by Synergy. Synergy request that the indemnity only applies to the extent that any loss is caused by a negligent or wilful act of Synergy.

Officer comment: In view of Synergy's position on limited indemnity, advice was sought from the City's insurer LGIS. LGIS have confirmed the City will be insured for the liabilities and risk under the Liability Protection Policy. In addition the City has committed to maintaining the access track, fire breaks and notifying users of the Munda Biddi Trail regarding shared use of the track.

## 25. Surrender of leased land

Synergy have agreed to the amendment requested by the City to surrender a large part of the Grasmere leased land so that the leased area is limited to the turbine footprint and immediate associated areas associated of each turbine. This agreement is only on the basis that the proposed partial surrender will not have a detrimental impact on the commercial value of the Grasmere Lease and the long term financial modelling for the assets operated under the Grasmere Lease. Synergy is yet to advise on its position in this regard.

Officer comment: The extension and variation of the Grasmere area will be recorded as conditional upon the surrender taking place. It is noted that the two leases will remain inconsistent and that the Munda Biddi realignment may not be possible, in the event the surrender is not agreed.

#### 26. Consent Deed

Synergy note that the special purpose entity will seek debt financing and will require Consent Deeds over the Albany and Grasmere Wind Farms to be entered into between the lender, the City and the new entity. The Consent Deed would provide that the City consents to the mortgage and associated securities over the leases. It would also allow the lender to step in and remedy any default before the City can exercise any termination rights in respect of a breach. Synergy note that the Consent Deed is critical to obtain finance for the ongoing support and operation of several renewal energy assets (both existing and proposed). The proposed Consent documents are as yet incomplete, given indemnity wording has not been proposed by the relevant financier (yet to be selected).

Officer comment: The Consent Deed is a typical requirement where a lender is taking security, however it has the effect of diminishing City powers under the leases.

The Department of Lands has confirmed they must review all documents including the Consent Deed (once finalised), in particular to ensure the document does not compromise the power of the Minister under the Land Administration Act 1997.

LGIS have confirmed they don't see any assumption of liability beyond what law would normally dictate and given it is Synergy they don't see any significant risk. In addition the Consent Deed does not infringe any condition of the LGIS Liability Protection Policy, however will review the Consent Deed once finalised.

## 27. Risks

In summary Synergy advise the key associated risks are:

No	Risk	Details
1	Unable to fund the Albany and Grasmere extension	Synergy needs to obtain funding by the end of January 2017 and seek the State Government's consent by the end of Q1 2017. A number of other approvals are required prior to any submission to Government for consent. Due to the election uncertainty it is not known if funding and, therefore this project, will be possible post Q1 2017.
2	Albany wind farm ends in 2021	Albany wind farm has 12 wind turbines. Failure to extend the life of the asset, would reduce the existing 18 turbines to 6 by 2021. Substantially reducing the size of the wind farm.
3	Unable to reap benefits	Benefits associated with the wind farms will not be achievable.

## 28. Benefits to the community

Synergy have provided the following benefits to the community:

No	Benefits	Details
1	Tourism	The Albany and Grasmere wind farms are iconic to the City of Albany, and a life extension of the asset will continue to draw tourist to the City of Albany. The draw of tourists injects additional tourism dollars in the City and adds to an improvement of the local economy.
2	Use of local contractors	Life extension of the assets will positively impact on the continuous use of local contractors to maintain the site. Bringing benefit to local employment.
3	Environmental	Approximately, 80% of City of Albany's electricity is sourced from the Albany and Grasmere wind farm. This reduces emissions by approximately 109,000 tonnes per year, meaning less coal and gas is being burnt. This improves local environment and local habitats.
4	A platform for future plans	With the proposed life extension, City of Albany is able to use the wind farms as a platform for future planning to further draw tourism or events to the City.

29. It is the officer's view that the benefit of the Albany and Grasmere Wind Farms are important to the City and its residents. As such, it is considered that every effort should be made to reach agreement and meet Synergy timing requirements.

## **GOVERNMENT & PUBLIC CONSULTATION**

30. The Department of Lands has been consulted and provided the following preliminary feedback:

## Management order

The Department confirm that the requirement for the Albany and Grasmere Leases to have terms expiring 31 December 2041 will require a variation to the current Management Order as both leases would otherwise be for terms longer than 30 years, as permitted under the management order.

## Consent Deed

The Department are not in a position to comment on the proposed Deeds of Consent until such time as the Department has had the opportunity to review these documents as to whether these fetter the power of the Minister for Lands under the *Land Administration Act 1997 (LAA)*. Also that where the documentation seeks to provide future assignment of leases without the consent of the City or Minister for Lands this may not meet the requirements of section 18 of the *LAA*.

## <u>Timing</u>

The Department understand that Synergy is seeking execution of lease documentation by the end of January 2017. The Department have advised that, subject to Council approval, they will endeavour to process required amendments for lodgement at Landgate by the end of January 2017.

31. The Department of Lands will be further consulted and provided the final lease documentation to obtain the Minister for Land's consent.

## STATUTORY IMPLICATIONS

32. Section 18 the *Land Administration Act* 1997 states that a person shall not assign, sell, transfer or otherwise deal with interests on Crown land or create or grant an interest in Crown land without the prior approval in writing of the Minister for Lands.

## POLICY IMPLICATIONS

- 33. Council adopted a revised Property Management (Leases and Licences) Policy in July 2015.
- 34. The recommendation is consistent with Council Policy Property Management (Leases and Licences).

## **RISK IDENTIFICATION & MITIGATION**

35. The risk identification and categorisation relies on the City's <u>Enterprise Risk Management</u> <u>Framework</u>.

Risk	Likelihood	Consequence	Risk Rating	Mitigation
<b>Reputation:</b> Failure to respond within timeframes in a satisfactory manner – impact on the future viability of the wind farms	Possible	Major	High	Seek to negotiate terms to Council satisfaction and respond within timeframe
<b>Community:</b> No guarantee of reinvestment or longevity of the wind farms in any event	Unlikely	Moderate	Medium	Seek Synergy assurance that investment in the Albany and Grasmere Wind Farms will be undertaken

## FINANCIAL IMPLICATIONS

- 36. Synergy to meet costs up to a maximum amount per document of \$1,500 plus GST for the preparation, negotiation and execution of the four (4) Extension and Consent Deeds.
- 37. City will meet lease costs associated with the preparation, negotiation and execution of the Partial Surrender of Lease, in support of the Munda Biddi Trail Realignment project.

## LEGAL IMPLICATIONS

38. All lease documentation will be prepared by City's lawyers.

## ENVIRONMENTAL CONSIDERATIONS

39. It has been agreed between Synergy and the City that the surrendered land would be handed back to the City in its current state, with no remediation actions required. All cable routes will remain in situ. It is noted that Synergy remain responsible in accordance with the statutory position for environmental contamination caused by them on that site.

## ALTERNATE OPTIONS

- 40. Council may:
  - a. Approve the Synergy proposal and associated lease amendments; or
  - b. Support some elements of the proposal though not in its entirety; or
  - c. Decline the proposed amendments.
- 41. Should Council pursue options (b) or (c) above, the timeframes set by Synergy will not be met and Synergy advise this may represent a risk to the future operation of the wind farms.

## SUMMARY CONCLUSION

- 42. The wind farms are considered an essential resource and supply up to 80% of Albany's power requirements.
- 43. The operations of the wind farms are consistent with Council's Strategic Community Plan 2023 Clean, Green & Sustainable as they encourage less coal and gas emissions associated with traditional power sources.
- 44. There are no known concerns with the proposal presented by Synergy at officer level and no objection has been raised by the Department of Lands and LGIS.
- 45. On this basis it is recommended that the proposed lease amendments be supported.

Consulted References	:	<ul> <li>Council Policy – Property Management (Leases and Licences)</li> <li>Local Government Act 1995</li> <li>Land Administration Act 1997</li> </ul>
File Number (Name of Ward)	:	PRO282, PRO352, A165274 (West Ward)
Previous Reference	:	OCM 25/03/2014 Item CSF063

# CSF292: ELECTED MEMBER ATTENDANCE AT INTERSTATE CONFERENCE – CITIES 4.0 SUMMIT

Responsible Officer's Signature:		Haya
Responsible Officer(s):	:	Chief Executive Officer (A Sharpe)
Report prepared by	:	Manager Governance & Risk (S Jamieson)
•	:	City of Albany

## STRATEGIC IMPLICATIONS

- 1. This item relates to the following elements of the City of Albany Strategic Community Plan 2023 and Corporate Business Plan 2014-2018:
  - a. Key Theme: 5. Civic Leadership
  - b. Strategic Objective: 5.3. To engage effectively with our community.
  - c. **Strategy**: 5.3.2. Increased interaction between councillors and the community.

#### In Brief:

• Endorse the attendance of an elected member at the subject interstate conference.

## RECOMMENDATION

<u>8:11:18 PM</u> Councillor Terry left the Chamber after declaring a Financial Interest in this item.

## CSF292: RESOLUTION VOTING REQUIREMENT: SIMPLE MAJORITY

MOVED: COUNCILLOR DOWLING SECONDED: COUNCILLOR SUTTON

THAT Council ENDORSE the attendance of Councillor Terry at the Cities 4.0 Summit in Melbourne.

CARRIED 11-1

#### **Record of Vote**

Against the Motion: Councillor Goode

## BACKGROUND

- 2. The Cities 4.0 Summit will be held in Melbourne from the 21 to the 23 March 2017.
- 3. Councillor Terry has indicated an interest in attending this conference.
- 4. The following details some of the conference topics:
  - Creating and implementing the vision for progressive, sustainable future cities
  - Why innovation districts represent a new geography of innovation within Australian cities
  - The latest technology innovations for smart cities The Internet of Things (IoT), digital, big data & analytics, mobile, social, autonomous vehicles and more
  - How can IoT data be integrated into a broader citywide data plan to solve priority urban challenges?
  - What needs to be done to digitize the physical city and empower individuals, innovators, and entrepreneurs to change the way cities function using data?
  - Developing an innovative platform to promote collaboration between industry, academia and cities
  - Creating spaces that support urban innovation and diminish the digital divide
  - What are the risks inherent to a connected city and how can these be mitigated?
- 5. <u>Term Explanation</u>: The Internet of Things (IoT) is a system of interrelated computing devices, mechanical and digital machines, objects, animals or people that are provided with unique identifiers and the ability to transfer data over a network without requiring human-to-human or human-to-computer interaction.

## DISCUSSION

- 6. Attendance has been recommended by the Mayor.
- 7. Council has delegated the approval for Elected Members to attend conferences with the condition that attendance is supported by the Mayor and noted by the CEO if the representative is called to speak on behalf of the City of Albany.
- 8. This report has been presented for the endorsement and approval of Council.

#### **GOVERNMENT & PUBLIC CONSULTATION**

9. Nil

#### STATUTORY IMPLICATIONS

10. In accordance with section 2.8 of the *Local Government Act 1995*, it is the Mayor's role to speak on behalf of the City of Albany and to approve others to perform this function.

#### POLICY IMPLICATIONS

11. There are no policy implications related to this report.

#### **RISK IDENTIFICATION & MITIGATION**

12. The risk identification and categorisation relies on the City's <u>Enterprise Risk & Opportunity</u> <u>Management Framework</u>.

Risk	Likelihood	Consequence	Risk Analysis	Mitigation
<b>Reputation</b> - Lack of engagement with the local government sector.	Possible	Minor	Medium	Support an elected member attending the conference.

#### FINANCIAL IMPLICATIONS

- 13. Funding is allocated in the current budget for elected members to attend training and conferences.
- 14. The cost per person to attend the conference is estimated to be \$2720.00, which will cover:
  - a. Return Flights from Albany: \$415 Rex Albany to Perth \$670 Qantas Perth to Melbourne
  - b. Accommodation: \$210 per Night 3 Days: \$630
  - c. Conference Cost per person: \$1895
  - d. Meals and travel allowances: \$65 per day

#### LEGAL IMPLICATIONS

15. Nil.

#### ENVIRONMENTAL CONSIDERATIONS

16. Nil.

#### ALTERNATE OPTIONS

17. Nil.

#### SUMMARY CONCLUSION

18. It is recommended that the attendance is endorsed.

Consulted References	:	Local Government Act 1995	
		http://www.cities4pointzero.com.au/	
File Number (Name of Ward)	:	(All Wards)	
Previous Reference	•••	Not applicable	

<u>8:12:45 PM</u> Councillor Terry returned to the Chamber. Councillor Terry was not present during the discussion or vote for this item.

# **CSF293: APPOINTMENT OF EXECUTIVE DIRECTOR**

Proponent Attachment	: City of Albany : <b>CONFIDENTIAL</b> – Recruitment Report & Draft Contract in
	accordance with section 5.23(2)(a)(b)(e) of the Local
	Government Act 1995-available upon request at the OCM.
Report prepared by	: Manager Human Resources (G Brownhill)
	Manager Governance and Risk (S Jamieson)
Responsible Officer(s):	: Chief Executive Officer (A Sharpe)
-	

Responsible Officer's Signature:	Alizza
----------------------------------	--------

## CONFIDENTIAL REPORT

In accordance with section 5.23(2)(a)(b)(e) of the Local Government Act 1995; being:

- a matter affecting an employee...
- the personal affairs of any person

## STRATEGIC IMPLICATIONS

- 1. This item relates to the following elements of the City of Albany Strategic Community Plan 2023 and Corporate Business Plan 2014-2018:
  - a. **Key Theme:** 5. Civic Leadership
  - b. Strategic Objective:
    - 5.2. To provide strong, accountable leadership, supported by a skilled and professional workforce.
  - c. Strategy:
    - 5.1.2 Develop informed and transparent decision making processes that meet our legal obligations.

## In brief:

- Should Councillors wish to view documentation prior to the meeting, arrangements can be made through the Office of the CEO.
- It is recommended that elected members meet behind closed doors if the Council require to discuss details in regards to the appointment. This includes meeting with the preferred applicant.

<u>8:34:06 PM</u>

## RESOLUTION VOTING REQUIREMENT: SIMPLE MAJORITY

MOVED: COUNCILLOR SUTTON SECONDED: COUNCILLOR DOWLING

THAT the meeting move behind closed doors to discuss the following items:

ED045: Host Bid 2017 WA Regional Tourism Conference. CSF293: Appointment of Executive Director

CARRIED 13-0

## <u>9:03:11 PM</u>

#### RESOLUTION VOTING REQUIREMENT: SIMPLE MAJORITY

MOVED: COUNCILLOR STOCKS SECONDED: COUNCILLOR GOODE

THAT the meeting come out from behind closed doors.

CARRIED 13-0

## RECOMMENDATION

CSF293: RESOLUTION VOTING REQUIREMENT: SIMPLE MAJORITY

MOVED: COUNCILLOR DOWLING SECONDED: COUNCILLOR STOCKS

THAT Council ENDORSE the Chief Executive Officer's determination to fill the vacant position of Executive Director Development Services and OFFER the preferred candidate (Mr Paul Camins) a negotiated contract within the prescribed range for a term of 5 years.

CARRIED 13-0

#### BACKGROUND

- 2. The position of Executive Director Development Services is a designated Senior Employee position in accordance with section 5.37 of the *Local Government Act 1995*.
- 3. The Recruitment Committee have completed the selection process and have unanimously recommended the preferred candidate.

## DISCUSSION

- 4. The position for Executive Director of Development Services was advertised widely and 14 applications were received.
- 5. The selection process short listed 4 candidates for interview.
- 6. The preferred candidate has a Bachelor degree in Civil Engineering and has been employed with the City of Albany since 2011, is currently acting in the positon of Executive Director Development Services, and is well respected by his teams.
- 7. The preferred candidate has the following attributes:
  - a. Self-starter with the proven ability to manage multiple projects, teams, budgets and deliver organisational outcomes.
  - b. Provides a high level of customer service and is quick to grasp new concepts.
  - c. Demonstrates developed research and problem solving skills based on sound knowledge and analysis.
  - d. Has an inclusive and collaborative leadership style which fully engages his teams to deliver superior results.
- 8. His previous experience in the private sector as a consultant and contractor, together with his local and state government experience provides a solid foundation for success in this role, providing Council with professional advice and staff leadership.

9. The preferred candidate was assessed as having all the required skills to fulfil the requirement of this senior position.

## **GOVERNMENT & PUBLIC CONSULTATION**

10. Nil.

## STATUTORY IMPLICATIONS

11. Section 5.37(2) of the *Local Government Act* 1995 states:

"The CEO is to inform the council of each proposal to employ or dismiss a senior employee, other than a senior employee referred to in section 5.39(1a), and the council may accept or reject the CEO's recommendation but if the council rejects a recommendation, it is to inform the CEO of the reason for its doing so."

- 12. Council resolved at the Ordinary Council Meeting held on 26 April 2016 Item CSF238 that the following positions be designated as Senior Employees as defined under section 5.37 (1) of the *Local Government Act 1995:* 
  - Executive Director Corporate Services;
  - Executive Director Works and Services;
  - Executive Director Planning and Development; and
  - Executive Director Commercial Services.

## 13. Voting Requirement: **Simple Majority.**

#### POLICY IMPLICATIONS

14. There are no policy implications related to this report.

## **RISK IDENTIFICATION & MITIGATION**

15. The risk identification and categorisation relies on the City's Enterprise Risk & Opportunity Management Framework.

Risk	Likelihood	Consequence	Risk Analysis	Mitigation
Legal. Recruitment process compromised.	Possible	Major	High	Managed by the HR Manager internally.

#### FINANCIAL IMPLICATIONS

- 16. All cost associated with appointing the Executive Director Development Services and the proposed remuneration package is within budget.
- 17. Note: The City did not engage a recruitment consultant to undertake the recruitment and the process was conducted internally, complimented by an external panel member.

## LEGAL IMPLICATIONS

18. There are no direct legal implications related to this report.

## ENVIRONMENTAL CONSIDERATIONS

19. Nil.

## **ALTERNATE OPTIONS**

20. No alternate options are proposed.

## **CSF293**

## SUMMARY CONCLUSION

- 21. The Chief Executive Officer and the Recruitment Committee believe that the preferred candidate is suitably qualified for the position of Executive Director Development Services.
- 22. It is recommended that Council ENDORSE the Responsible Officer Recommendation.

Consulted References	:	Local Government Act 1995	
		Local Government (Administration) Regulations 1996	
File Number (Name of Ward)	:	Personal File	
Previous Reference	:	SCM 08/12/2015 Resolution SCM012 – Appointment of	
		Executive Director Corporate Services	
		OCM 26/04/2016 Resolution CSF238: Endorsement of	
		Organisation Structure and Proposed Re-Appointment of	
		Designated Senior Employee.	

AR023: CRIME AND	CORRUPTION COMMISSION – SHIRE OF
DOWERIN REPORT	
Proponent / Owner	: City of Albany
Hyperlink	<ul> <li><u>Corruption and Crime Commission – Report on a Matter of</u> <u>Governance at the Shire of Dowerin – 10 October 2016</u></li> </ul>
Report Prepared By	: Manager Governance & Risk (S Jamieson)
Responsible Officer:	: Executive Director Corporate Services (M Cole)

Responsible Officer's Signature:	Martla.
----------------------------------	---------

## STRATEGIC IMPLICATIONS

- 1. This item relates to the following elements of the City of Albany Strategic Community Plan 2023 and Corporate Business Plan 2014 2018:
  - a. Key Theme: 5. Civic Leadership.
  - b. Strategic Objectives:
    - 5.1. To establish and maintain sound business and governance structures.
  - c. Strategy:
    - 5.1.2 Develop informed and transparent decision making processes that meet our legal obligations.

#### In Brief:

Note the findings of the Corruption and Crime Commission Report on the Shire of Dowerin

 10 October 2016 and recommendation that:

"All local governments be reminded:

- (a) An audit committee is compulsory;
- (b) Attention be paid to the scope of work contracted with the auditor;
- (c) An audit may not detect fraud; and
- (d) It is <u>council's responsibility</u> to have robust policies and procedures to mitigate the risk of fraud."

## RECOMMENDATION

AR023: RESOLUTION VOTING REQUIREMENT: SIMPLE MAJORITY

MOVED: COUNCILLOR MULCAHY SECONDED: COUNCILLOR MOIR

THAT the Corruption and Crime Commission Report on a Matter of Governance at the Shire of Dowerin – 10 October 2016 be NOTED.

CARRIED 13-0

AR023: COMMITTEE RECOMMENDATION

MOVED: COUNCILLOR SUTTON SECONDED: COUNCILLOR GOODE

THAT the Responsible Officer Recommendation be ADOPTED.

CARRIED 5-0

## AR023: RESPONSIBLE OFFICER RECOMMENDATION

THAT the Corruption and Crime Commission Report on a Matter of Governance at the Shire of Dowerin – 10 October 2016 be NOTED.

#### BACKGROUND

- 2. On 11 April 2016 the former Shire of Dowerin Chief Executive Officer, Mr Dacre Alcock pleaded guilty to stealing nearly \$600,000 of council funds which were diverted into an online betting account.
- 3. The Crime and Corruption Commission's investigation uncovered 665 individual instances of theft.
- 4. The offences took place over a four year period between 17 October 2011 and 26 October 2015.
- 5. Mr Alcock was sentenced on 27 May 2016 in the Perth District Court.
- 6. The investigation found that Mr Alcock:
  - a. Used a shire issued purchasing card to deposit money into a personal online betting accounts;
  - b. Transfers were made from other shire accounts into his personal bank accounts; and
  - c. The offences took place over a 4 year period.

#### Why did it take so long to uncover the crime?

- 7. Mr Alcock stole money from the Shire of Dowerin, when the following checks and balances were in place:
  - a. Monthly and annual reporting to council regarding financial affairs and minutes kept;
  - b. Financial procedures, although undocumented, for employed staff to follow;
  - c. External auditing of accounts annually;
  - d. Reporting of financial affairs of the Shire of Dowerin to the Department of Local Government;
  - e. Regular meetings of the Finance and Audit Committee of the Shire;
  - f. Annual performance review of the CEO by the Shire;
  - g. A review of the Shire's financial management systems was conducted in December 2014; and
  - h. Annual completion of the Shire's Compliance Audit Return (CAR) which indicated that the Shire had met both financial and non-financial requirements under the *Local Government (Audit) Regulations 1996* (regulation 13).

## **Contributing Factors**

- 8. Not exhaustive; however some of the contributing factors should be noted:
  - a. Audit Committee:
    - (i) No Audit Committee was formed or held;
    - (ii) The Auditor did not bring this non-compliance to the attention of the Council (noting a CEO or employee is not to be a member of an audit committee to ensure that deliberations and recommendations of the committee are independent and autonomous);
    - (iii) Council's lack of knowledge on the audit process and scope.
  - b. Fraud Risk Assessment:
    - (i) Fraud Risk Assessment was inadequate, simply relied on auditor asking the CEO if he suspected fraud;
    - (ii) Bank reconciliations were not performed for months (noting that It is a recommendation by the department as outlined in section 5.3.6 of the Local Government Accounting Manual that as part of the local governments general systems of internal controls that a reconciliation of all restricted and nonrestricted bank accounts be performed at the very least once a month); and
    - (iii) Electronic Fund Transfers (EFT) were not scrutinised which allowed funds to be transferred from the Shire's Municipal Fund accounts into this personal bank accounts.
    - (iv) Appropriateness and effectiveness of the Shire's systems and procedures in relation to risk management and internal control and legislative compliance was not conducted, which is required to be done every two years.
  - c. Annual Compliance Report: The Compliance Annual Return (CAR) was not received or discussed by the Audit committee.
  - d. Training: There was evidence that on the part of some councillors there was a reluctance to attend training, and significant trust was placed on the expertise of the CEO and external auditors.
  - e. CEO Review: Annual performance review of the CEO was conducted solely by elected councillors and was based only on their perception of the CEO's performance, judged predominantly on his performance at regular council meetings.
  - f. Processes:
    - (i) Undocumented internal controls present within the Shire, such as, the requirement for two persons to electronically authorise payments out of Shire accounts, these bank tokens and passwords were sometimes shared.
    - (ii) No corporate credit card policy.
    - (iii) No independent review of credit card use.
    - (iv) Auditors were not provided with the opportunity to meet with councillors to discuss result of the audit.

## **GOVERNMENT & PUBLIC CONSULTATION**

9. Report distributed by the Department of Local Government and the Local Government Managers Association (WA).

## STATUTORY IMPLICATIONS

10. Noting by the Committee is Simple Majority.

## POLICY IMPLICATIONS

11. Nil.

## **RISK IDENTIFICATION & MITIGATION**

12. The risk identification and categorisation relies on the City's Enterprise Risk and Opportunity Management Framework.

Risk	Likelihood	Consequence	Risk Analysis	Mitigation
<b>Reputational Risk.</b> <b>Risk:</b> This finding has the potential to damage the reputation of the local government sector.	Possible	Minor	Medium	Acknowledge the findings, in particular that the CEO's crime was a serious breach of trust and abuse of his position; and
<b>Opportunity:</b> Opportunity to review the City's internal review and reporting processes.				Acknowledge the CCC recommendation to remind local governments (see paragraph 9 to this report).

## FINANCIAL IMPLICATIONS

13. Nil.

## LEGAL IMPLICATIONS

14. Nil.

## **ENVIRONMENTAL CONSIDERATIONS**

15. Nil.

## ALTERNATE OPTIONS

16. No alternate options are presented.

## CONCLUSION

17. That the report be noted.

Consulted References	:	<ul> <li>Local Government Act 1995</li> <li>Corruption and Crime Commission – Report on a Matter of Governance at the Shire of Dowerin – 10 October 2016</li> </ul>
File Number (Name of Ward)	:	(All Wards)
Previous Reference	•	Nil

# AR028: ANNUAL REPORT 2015/2016, AUDITORS REPORT FOR THE YEAR ENDING 30 JUNE 2016 & ANNUAL GENERAL MEETING OF ELECTORS

Proponent / Owner :	City of Albany
Attachments :	City of Albany Annual Report for the year ending 30 June 2016 ( <i>Distributed to Elected Members in hardcopy, to be published once adopted</i> ), which includes:
	<ul> <li>Annual Financial Report for year ending 30 June 2016</li> </ul>
	<ul> <li>Independent Auditor's Report for Year Ended 30 June 2016</li> </ul>
Report Prepared By :	Manager Governance & Risk (S Jamieson)
	Manager Finance (D Olde)
Responsible Officers: :	Executive Director Corporate Services (M Cole)
Responsible Officer's Signature:	Muntleh.

## STRATEGIC IMPLICATIONS

- 1. This item relates to the following elements of the City of Albany Strategic Community Plan 2023 and Corporate Business Plan 2014 2018:
  - (a) Key Theme: 5. Civic Leadership.
  - (b) Strategic Objectives:
    - 5.1.2 Develop informed and transparent decision making processes that meet our legal obligations.
    - 5.3.1 Develop structures and processes that engage the community.
  - (c) Strategy: Improved financial management.

## In Brief:

- The Committee is required to:
  - Review the Annual Financial Report 2015/2016 & Independent Auditors Report for year ended 30 June 2016
    - Review and Recommend to Council:
      - Annual Report 2015/16
      - Set the date to hold the Annual General Meeting of Electors

## RECOMMENDATION

AR028: RESOLUTION (AMENDED COMMITTEE RECOMMENDATION) VOTING REQUIREMENT: ABSOLUTE MAJORITY

MOVED: COUNCILLOR PRICE SECONDED: COUNCILLOR SUTTON

- (1) THAT Council RECEIVE the Independent Auditor's Report for the year ended 30 June 2016 and ACCEPT the Annual Financial Report 2015/16, which forms part of the Annual Report 2015/16.
- (2) THAT Council in accordance with the requirements of:
  - (a) Section 5.54 of the *Local Government Act 1995* (the Act) ACCEPT the City of Albany Annual Report for the year ending 30 June 2016, and that the 2015-16 Annual Report be amended to include Councillor attendance at Ordinary Council Meetings and Special Council Meetings.
  - (b) Section 5.27 of the Act an Annual General Meeting of Electors be held in the Council Chambers located at 102 North Road Yakamia WA 6330 at 6.30pm, on Tuesday 07 February 2017 for the purpose of receiving the 2015/2016 City of Albany Annual Report and other General Business as listed.

CARRIED 13-0 ABSOLUTE MAJORITY

## **AR028: AMENDMENT BY COUNCILLOR PRICE**

MOVED: COUNCILLOR PRICE SECONDED: COUNCILLOR HAMMOND

THAT the 2015-16 Annual Report be amended to include Councillor attendance at Ordinary Council Meetings and Special Council Meetings.

CARRIED 10-3

Record of Vote

Against the Motion: Councillors Moir, Terry and Dowling

AR028: COMMITTEE RECOMMENDATION VOTING REQUIREMENT: ABSOLUTE MAJORITY

- (1) THAT Council RECEIVE the Independent Auditor's Report for the year ended 30 June 2016 and ACCEPT the Annual Financial Report 2015/16, which forms part of the Annual Report 2015/16.
- (2) THAT Council in accordance with the requirements of:
  - (a) Section 5.54 of the *Local Government Act* 1995 (the Act) ACCEPT the City of Albany Annual Report for the year ending 30 June 2016.
  - (b) Section 5.27 of the Act an Annual General Meeting of Electors be held in the Council Chambers located at 102 North Road Yakamia WA 6330 at 6.30pm, on Tuesday 07 February 2017 for the purpose of receiving the 2015/2016 City of Albany Annual Report and other General Business as listed.

AR028: COMMITTEE RECOMMENDATION

MOVED: COUNCILLOR GOODE SECONDED: COUNCILLOR SUTTON

THAT the Responsible Officer Recommendation be ADOPTED.

CARRIED 5-0

AR028: RESPONSIBLE OFFICER RECOMMENDATION

MOVED: COUNCILLOR GOODE SECONDED: COUNCILLOR SUTTON

- (1) THAT the Committee RECEIVE the Independent Auditor's Report for the year ended 30 June 2016 and ACCEPT the Annual Financial Report 2015/16, which forms part of the Annual Report 2015/16.
- (2) THAT Council in accordance with the requirements of:
  - (a) Section 5.54 of the *Local Government Act 1995* (the Act) ACCEPT the City of Albany Annual Report for the year ending 30 June 2016.
  - (b) Section 5.27 of the Act an Annual General Meeting of Electors be held in the Council Chambers located at 102 North Road Yakamia WA 6330 at 6.30pm, on Tuesday 07 February 2017 for the purpose of receiving the 2015/2016 City of Albany Annual Report and other General Business as listed.

CARRIED 5-0

## ADDENDUM

The 2015-2016 City of Albany Annual Report has been given a new, more corporate design and feel with content expanded to provide a more comprehensive overview of who we are, what we do, and what we have achieved.

Interesting facts, figures and infographics have been used to help tell the City's story and encourage increased engagement with the Annual Report.

This document reflects a progressive, prosperous and growing regional city that highlights our unique advantages, opportunities and achievements and can form part of the City's corporate library.

Reflecting the City's new standing as a Level 1 Local Government, this Annual Report is consistent with the quality of annual reports produced by other large regional and metropolitan councils across Australia.

## BACKGROUND

- 2. An Annual Financial Report is required to be compiled and subsequently audited, under the *Local Government Act 1995* and various Local Government regulations.
- 3. Post acceptance of the Annual Report (which includes the Annual Financial Report), Council is required to convene an Annual General Meeting of Electors.

## DISCUSSION

- An onsite visit and audit of the Annual Financial Report 2015/2016 was conducted by employees of auditors Moore Stephens during the period 11<sup>th</sup> – 13<sup>th</sup> October 2016.
- 5. The independent auditor's report is shown in the annual financial report.
- 6. This report is unqualified.

## **GOVERNMENT & PUBLIC CONSULTATION**

7. Public consultation will be facilitated by the conduct of the Annual General Meeting of Electors.

## STATUTORY IMPLICATIONS

- 8. In accordance with section 7.9 of the Act, an audit is required to examine the accounts and Annual Financial Report prepared for the Mayor, the CEO and the Minister.
- 9. Under the Audit and Risk Committee Terms of Reference, the committee is to review the audit report and make appropriate recommendations to Council.
- 10. Section 5.54 of the Act, states in part: The Annual Report (which includes auditor's report) is to be accepted by the local government no later than 2 months after the auditor's report becomes available.
- 11. The auditor's report was made available on 21 November 2016.
- 12. Section 5.27 of the Act, requires that a General Meeting of the electors of a district be held once every financial year, not more than 56 days after the local government accepts the annual report for the previous financial year, and any other nominated general business.
- 13. The CEO is required to give at least 14 days local public notice of an electors meeting.
- 14. The voting requirement of Council is <u>Absolute</u> Majority.

## POLICY IMPLICATIONS

15. There are no policy implications related to this item

## **RISK IDENTIFICATION & MITIGATION**

16. The risk identification and categorisation relies on the City's Enterprise Risk and Opportunity Management Framework.

Risk	Likelihood	Consequence	Risk Analysis	Mitigation
<b>Operational</b> . Management Audit Report not accepted by the Audit & Risk Committee.	Unlikely	Minor	Low	Audit & Risk Committee and Officers work with the auditors to address areas of concern to come to position of acceptance.
<i>Statutory Non</i> <i>Compliance</i> . Council does not accept the annual report.	Unlikely	Minor	Low	Council work with officers to come to a position of acceptance. Council set an alternate date to ensure compliance with the prescribed time period in accordance with the Act.
<b>Reputation</b> . Lack of community engagement.	Possible	Insignificant	Low	Notice of AGM published, but not limited to, newspapers circulating throughout the district, on the City's website and notices placed on community notice boards.

## FINANCIAL IMPLICATIONS

17. There are no budget financial implications related to this report.

## LEGAL IMPLICATIONS

18. The City has received an unqualified auditor's report, therefore there are no legal implications related to this report.

## ENVIRONMENTAL CONSIDERATIONS

19. There are no direct environmental considerations related to this item.

## ALTERNATE OPTIONS

20. Council may choose to accept or reject the Annual Financial Report.

## CONCLUSION

21. As no matters of concern have been noted in the auditor's report, it is recommended that the Responsible Officer's Recommendation be adopted.

Consulted References	:	•	Local Government Act 1995 (the Act);
		•	Local Government (Administration) Regulations 1996,
		•	Revised Operational Guidelines: Number 09 – The
			appointment, function and responsibilities of Audit Committees
			(last updated 4/01/2016)
File Number (Name of Ward)	:	•	IM.PUB.24 (All Wards) – Publication - Annual Budget – City of
			Albany
		•	FM.MEE.3 (All Wards) – Meetings – Audit & Risk Committee
Previous Reference	:	•	AR010 – Audit & Risk Committee 09/02/2016
		•	AR010 – OCM 24/02/2015

# WS119: BULK WASTE COLLECTION 2016-17

Land Description	:	City of Albany
Proponent / Owner	:	City of Albany
Attachments	:	N/A
Supplementary Information & Councillor Workstation		N/A
Report Prepared By	:	Waste Sustainability Officer (S Parker)
Responsible Officers:	:	Executive Director Works and Services (M Thomson)

## STRATEGIC IMPLICATIONS

**Responsible Officer's Signature:** 

1. This item relates to the following elements of the City of Albany Strategic Community Plan 2023 and Corporate Business Plan 2014 - 2018:

(h

- a. Key Theme: 2. Clean, green and sustainable.
- b. Strategic Objectives:
  - 2.3 To advocate for and support 'green initiatives' within our region.
- c. Strategy:
  - 2.3.2 To deliver effective waste management services.

#### In Brief:

• The City of Albany Strategic Waste Management Plan 2013 identified the action to review the delivery of the bulk waste collection service. It is recommended that the City provide a collection service in mid-2017 to allow for detailed data collection which will inform a review of the bulk waste service.

## RECOMMENDATION

WS119: RESOLUTION VOTING REQUIREMENT: ABSOLUTE MAJORITY

MOVED: COUNCILLOR DOWLING SECONDED: COUNCILLOR SMITH

- 1. That Council APPROVE the provision of a bulk waste collection service to be conducted mid-2017;
- 2. That Council NOTE a Bulk Waste Review Report will be brought back to Council by November 2017 for consideration; and
- 3. AUTHORISE the transfer of \$175,000 from the Refuse Collection and Waste Minimisation Reserve to a new allocation of \$175,000 Bulk Waste Collection Service, as an amendment to the 2016-17 budget.

CARRIED 12-1 ABSOLUTE MAJORITY

**Record of Vote** Against the Motion: Councillor Sutton

## WS119: COMMITTEE RECOMMENDATION

#### MOVED: MAYOR WELLINGTON SECONDED: COUNCILLOR SMITH

THAT the Responsible Officer Recommendation be ADOPTED.

CARRIED 5-0

WS119: RESPONSIBLE OFFICER RECOMMENDATION

- 1. That Council APPROVE the provision of a bulk waste collection service to be conducted mid-2017;
- 2. That Council NOTE a Bulk Waste Review Report will be brought back to Council by November 2017 for consideration; and
- 3. AUTHORISE the transfer of \$175,000 from the Refuse Collection and Waste Minimisation Reserve to a new allocation of \$175,000 Bulk Waste Collection Service, as an amendment to the 2016-17 budget.

## BACKGROUND

- 2. A key action area of the City's Strategic Waste Management Plan 2013 is to investigate alternative options for the bulk hard waste collection service. Officers have undertaken preliminary work in considering future options for potential service delivery.
- 3. In order to develop robust options, it is recommended that the City deliver a bulk waste collection service in 2017 to allow for detailed data to be collected and used in the development of future options.
- 4. This report recommends Council approve a bulk waste collection service and endorse the expenditure of funds to facilitate this service from the 2016-17 budget.

## DISCUSSION

- 5. The City has provided a bulk hard waste collection for the past 10 years and residents have grown accustomed to the service.
- 6. Unlike some Perth metropolitan councils, the City of Albany does not have widespread abuse of its bulk hard waste collection service. Although some households deposit more than the 3 cubic metres of allowable waste, in general the system is respected by the majority of residents.
- 7. However, it is acknowledged that there is some concern that the bulk hard waste left on City verges for the period of 4-5 weeks every year is unsightly and detracts from the visual amenity of the town particularly during events or when there is peak tourist visitation.
- 8. In response to this the service was delayed so as to not coincide with the Campervan and Motorhome Club of Australia (CMCA) rally in October 2015. There was significant community concern over this decision.
- 9. It is becoming increasingly difficult to schedule a 4 5 week window of opportunity for the collection service to occur without it clashing with a major community event when visitors from outside of Albany are expected to attend.
- 10. The current method of service delivery involves contractors Cleanaway undertaking the service for the City. To date, as part of this service, only high level data is collected during this process namely total tonnage of bulk waste, green waste, steel and e-waste.

- 11. In order to construct detailed costing estimates for future bulk waste options, it is recommended that more detailed data be collected during the 2017 bulk waste service. This is likely to include number of households participating, approximate volumes per household, household-based numbers of whitegoods and number of mattresses.
- 12. This information will then be used to help identify options for future bulk waste collection services with a Bulk Waste Services Review report brought back to Council for consideration by November 2017.
- 13. Without a service in 2017 to collect this data, the accurate costing and development of future options is limited.

## **GOVERNMENT & PUBLIC CONSULTATION**

- 14. No government consultation is required.
- 15. Given the community response resulting from the delay of the 2015 bulk waste collection, it is strongly recommended that Council support the delivery of a comprehensive and extensive communications package with any future decisions relating to bulk waste.
- 16. This will include regular newspaper adverts, social media campaign and awareness raising. It is essential the community is informed of the changes and educated as to why the City would change its approach to waste service provision.

## STATUTORY IMPLICATIONS

- 17. There are no statutory implications related to this item.
- 18. The voting requirement of Council is Simple Majority.

## POLICY IMPLICATIONS

19. There are no policy implications related to this item.

## **RISK IDENTIFICATION & MITIGATION**

20. The risk identification and categorisation relies on the <u>City's Enterprise Risk and Opportunity</u> <u>Management Framework.</u>

Risk	Likelihood	Consequence	Risk Analysis	Mitigation
<b>Reputation.</b> Negative community feedback if the City does not provide a bulk waste collection next year.	Almost Certain	Moderate	High	Deliver a service in 2017 and use this to collect data which will inform future options.
Organisation's Operations. The City's contractors may not be able to cater for a collection in 2017.	Likely	Minor	Low	Council to make a decision on the proposal and this service is negotiated with the contractors as soon as possible to ensure a timely collection date.
<b>Reputation &amp; Financial.</b> Proposed new approach not endorsed and Council's reputation is damaged in delaying decision.	Likely	Moderate	High	Seek Council endorsement and communicate decision to the community.
<b>Reputation.</b> Poor acceptance of future proposed changes.	Likely	Moderate	High	Provide adequate communication and education to the public regarding proposed changes and implementation plan.

**Opportunity:** To gather data to make an informed decision and for change to be phased if required

## FINANCIAL IMPLICATIONS

21. There has been no allocation for bulk waste collection in the 2016-17 budget. An allocation of \$175,000 is proposed to be transferred from the Refuse Collection and Waste Minimisation Reserve. The current balance as at 30 June 2016 was \$1,292,635 with the projected balance for this reserve at 30 June 2017 will be just over \$1 million.

## LEGAL IMPLICATIONS

22. There are no legal implications related to this report.

## ENVIRONMENTAL CONSIDERATIONS

- 23. The City of Albany recognises the value of its natural environment and the importance of protecting and managing natural values for future generations. In recognising the importance of thorough management, the City endorsed the Strategic Waste Management Plan in 2013 to guide the future direction of waste disposal.
- 24. It was identified within this report that alternative considerations should be given to the bulk waste collection program. The scale of waste generated during this collection service in 2016 was 674 tonnes a significant volume to be allocated for within the Hanrahan landfill. Furthermore, a significant portion of this waste could be salvaged and recycled, diverting the waste from landfill, if more efficiently managed.

## ALTERNATE OPTIONS

25. Council may elect to not to proceed with a bulk waste collection.

## CONCLUSION

- 26. A key action area of the City's Strategic Waste Management Plan 2014 is to investigate alternative options to the bulk hard waste collection due to the aesthetic issues of waste left on street verges for extended periods of time.
- 27. The current bulk hard waste collection is a popular service and any changes to it will attract community attention. It is recommended that a service for 2017 is provided and this is used as an opportunity to gather detailed data on users of the service. This will then be utilised to develop a costed and strategic approach to future bulk waste management.
- 28. It is recommended that Council support the delivery of a bulk waste collection service in mid-2017 and that data is collected to develop future options which will be presented to Council at a future date.

Consulted References	:	CM.STD.6 – Strategic Waste Management
File Number (Name of Ward)	•••	All Wards
Previous Reference	:	Nil

# WS120: C16023 – MUELLER STREET RECONSTRUCTION TENDER

Land Description	:	Mueller Street, Lockyer
Proponent / Owner		City of Albany
Business Entity Name	:	N/A
Attachments		Confidential Briefing Note (under separate cover)
Supplementary Information Councillor Workstation	&	N/A
Report Prepared By	:	Team Leader Civil Infrastructure (R Cations)
Responsible Officers:	:	Executive Director Works & Services (M Thomson)
		-

**Responsible Officer's Signature:** 

## STRATEGIC IMPLICATIONS

- 1. This item relates to the following elements of the City of Albany Strategic Community Plan 2023 and Corporate Business Plan 2014 - 2018:
  - Key Theme: 3. A Connected Built Environment. a.
  - Strategic Objectives: 3.1 To advocate, plan and build, friendly and connected b. communities
  - Strategy: 3.1.1 improve connectedness and traffic flows. c.

## Maps and Diagrams:



0 0.02 0.04 0.060.08 km

## In Brief:

- Council approval is sought to appoint the preferred tenderer, Tricoast Civil, to construct Mueller Street Reconstruction, Lockyer.
- Eight (8) complying tenders were received, with Tricoast Civil being the recommended contractor.
- Construction is scheduled for completion by end of March 2017.

## RECOMMENDATION

#### WS120: RESOLUTION VOTING REQUIREMENT: ABSOLUTE MAJORITY

MOVED: COUNCILLOR MULCAHY SECONDED: COUNCILLOR HOLLINGWORTH

THAT:

- 1. The tender from Tricoast Civil be ACCEPTED and contract C16023 Mueller Street Reconstruction be AWARDED with the exclusion of 8.1 and 8.2 of the schedule.
- 2. Subject to 1 above, the over-budget expenditure be AUTHORISED and the budget amended accordingly through the mid-year budget review.

CARRIED 13-0 ABSOLUTE MAJORITY

WS120: COMMITTEE RECOMMENDATION

MOVED: COUNCILLOR HOLLINGWORTH SECONDED: COUNCILLOR SMITH

THAT:

- 1. The tender from Tricoast Civil be ACCEPTED and contract C16023 Mueller Street Reconstruction be AWARDED with the exclusion of 8.1 and 8.2 of the schedule.
- 2. Subject to 1 above, the over-budget expenditure be AUTHORISED and the budget amended accordingly through the mid-year budget review.

CARRIED 5-0

WS120: AMENDMENT BY COUNCILLOR HOLLINGWORTH

MOVED: COUNCILLOR HOLLINGWORTH SECONDED: MAYOR WELLINGTON

THAT the Responsible Office Recommendation be AMENDED to read as follows:

THAT:

- 1. The tender from Tricoast Civil be ACCEPTED and contract C16023 Mueller Street Reconstruction be AWARDED with the exclusion of 8.1 and 8.2 of the schedule.
- 2. Subject to 1 above, the over-budget expenditure be AUTHORISED and the budget amended accordingly through the mid-year budget review.

CARRIED 5-0

WS120: RESPONSIBLE OFFICER RECOMMENDATION THAT:

- 1. The tender from Tricoast Civil be ACCEPTED and contract C16023 Mueller Street Reconstruction be AWARDED.
- 2. The over budget expenditure be AUTHORISED and the budget amended accordingly through the mid-year budget review.

## BACKGROUND

- 2. The proposed Mueller Street Reconstruction is required due to poor existing pavement and seal condition.
- 3. The proposed works involve full reconstruction of existing pavement, primer seal and asphaltic concrete surfacing, kerbs and drainage, concrete footpath and driveways.
- 4. Design and specification documentation was prepared by City of Albany Works and Services staff to the stage of 'Tender Issue'. Tender period was from 19 October 2016 to 10 November 2016.

## DISCUSSION

- 5. A total of 21 tender documents were issued by the City of Albany.
- 6. Eight (8) completed tender documents were submitted on or before the stipulated closing date and time.
- 7. The tenders were evaluated using the weighted attributes methodology. This method scores the evaluation criteria and weighs their importance to determine an overall points score for each tender. The criteria are tabled below:

Criteria	% Weighting
Cost	40%
Relevant Experience	15%
Key Personnel Skills & Experience	10%
Tenderer's Resources	10%
Demonstrated Understanding	20%
Corporate Social Responsibility	5%
Total	100%

8. The following table summarises the tenders and overall evaluation scores applicable to each submission:

Tenderer	Total Evaluation Score
Tricoast Civil	682.34
Tenderer A	650.64
Tenderer B	633.14
Tenderer C	618.60
Tenderer D	607.98
Tenderer E	600.68
Tenderer F	485.46
Tenderer G	416.17

9. Tricoast Civil is the recommended tenderer as they scored the highest Total Evaluation Score.

## **GOVERNMENT & PUBLIC CONSULTATION**

- 10. All relevant Government departments including Department of Environment Regulation, Department of Indigenous Affairs and SWALSC have been consulted on the project.
- 11. A request for tenders was published in the West Australian on 19 October 2016 and the Albany Weekender on 20 October 2015.

## STATUTORY IMPLICATIONS

- 12. Regulation 11 of the Local Government (Functions and General) Regulations 1996 (Regulations) requires Council to publicly tender if the contract is, or is expected to be, more, or worth more than \$150,000.
- 13. Regulation 18 of the Regulations outlines a number of requirements relating to choice of tender. Council is to decide which of the acceptable tenders is the most advantageous to Council. It may also decline to accept any tender.
- 14. Regulation 19 of the Regulations requires Council to advise each tenderer in writing the result of Council's decision.

## POLICY IMPLICATIONS

15. The City of Albany Tender policy and Regional Price Preference Policy are applicable to this item.

## **RISK IDENTIFICATION & MITIGATION**

16. The risk identification and categorisation relies on the City's <u>Enterprise Risk and Opportunity</u> <u>Management Framework</u>.

Risk	Likelihood	Consequence	Risk Analysis	Mitigation
<b>People Health and Safety</b> There is a risk of vehicle accident due to sub- standard road geometry.	Likely	Moderate	High	Carry out the proposed works as designed.
<i>Finance</i> Non-compliance with contract or business failure. <i>Opportunity:</i> To upgrade a road link enabling improved traffic flows and safety.	Unlikely	Moderate	Medium	General conditions of contract (forming part of tender) allow for contract termination on the basis of failure to supply goods and services.

## FINANCIAL IMPLICATIONS

- 17. The value of this tender is in excess of \$500,000 and therefore the approval is referred to Council for consideration.
- 18. Funding for this project has been allocated in the 2016-2017 budget.
- 19. Total budget for the contract is \$737,100 excl. GST.
- 20. The recommended tender price is exceeds the budget by 20%.
- 21. City staff will negotiate with the preferred contractor to look to make savings and bring the project closer to budget however a budget overrun is expected.
- 22. There are savings in other capital projects within the roads program which will cover the shortfall. The budget will be amended accordingly in the addressed in the March 2017 budget.

WS120

## LEGAL IMPLICATIONS

23. There are no legal implications related to report.

## ENVIRONMENTAL CONSIDERATIONS

- 24. Some clearing of native vegetation will take place to accommodate the proposed road widening and associated drainage infrastructure.
- 25. An Environmental Impact Assessment has been undertaken by a City of Albany Reserves Officer. No declared rare fauna were identified within the area of the proposed works

## ALTERNATE OPTIONS

26. Nil.

## SUMMARY CONCLUSION

- 27. Following the tender evaluation process, the submission from Tricoast Civil is considered the most advantageous.
- 28. This report recommends that the tender from Tricoast Civil be accepted.

Consulted References	:	Local Government (Functions and General) Regulations 1995	
		Council Policy – Purchasing	
		Council Policy – Buy Local (Regional Price Preference)	
File Number (Name of Ward)	:	C16023 (Vancouver Ward)	
Previous Reference	:	N/A	

14. NEW BUSINESS OF AN URGENT NATURE INTRODUCED BY DECISION OF COUNCIL

## 15. MOTIONS OF WHICH PREVIOUS NOTICE HAS BEEN GIVEN

15.1: NOTICE OF MOTION BY COUNCILLOR PRICE-FOR CONSIDERATION AT THE FEBRUARY 2017 ORDINARY COUNCIL MEETING

#### DATE & TIME RECEIVED: TUESDAY 6 DECEMBER 2016 AT 13.30PM

15.1: NOTICE OF MOTION BY COUNCILLOR PRICE VOTING REQUIREMENT: SIMPLE MAJORITY

THAT the Rating Subsidy Policy be AMENDED effective from 1 July 2017 to read as follows:

#### Qualifying Criteria:

3. Subject to a qualifying criteria, a rating subsidy of annual rates may be applied.

4. Each property owned or leased by the organisation will be assessed on its own merits, on a case by case basis.

5. To be eligible for a rating subsidy:

- a. The purpose of an organisation must be of a community sporting or recreational nature, of the kind outlined in paragraph 9. This purpose will be stated in the organisations constitution, details of incorporation or similar statement of purpose, and;
- b. The organisation must be not-for-profit, and;
- c. The property for which the subsidy is being sought must be used for the sporting or community use for which the organisation exists.

Annual Rating subsidies will be applied according to the following levels:

(i) LEVEL 1: Small Not-for-Profit with revenue or retained earnings of less than \$250,000 per annum: 100% subsidy

(ii) LEVEL 2: Medium Not-for-Profit with revenue or retained earnings of between \$250,000 and \$1M per annum: 50% subsidy

(iii) LEVEL 3: Large Not-for-Profit with revenue or retained earnings of \$1M or greater per annum: 10% subsidy

#### Special Exemptions

6. Council reserves the right to consider each application request for a rate subsidy on a case-by-case basis and may require additional conditions, with applications for Special Exemptions to be presented to Council.

Eligibility Supporting Documentation

11. The following standard documentation will be required to support a community groups Application for an Annual rating subsidy:

(continued on next page))

FOR ALL Applicants:

a. A copy of the organisations constitution, details of incorporation or similar statement of purpose;

b. A statement supporting the application, detailing any service and benefit to the community;

c. Details on any portion of the land and/or buildings leased to a third party, both commercial businesses, and other community or sporting organisations; and d.

- (i) LEVEL 1 Applicants: An Annual Information Statement filed with either the WA Department of Commerce or the Australian Charities and Not-for-Profit Commission, or Annual Balance Sheet
- (ii) LEVEL 2 Applicants: An Annual Information Statement filed with either the WA Department of Commerce or the Australian Charities and Not-for-Profit Commission, or Annual General Purpose Financial Statement
- (iii) LEVEL 3 Applicants: An Annual Information Statement filed either with the WA Department of Commerce or the Australian Charities and Not-for-Profit Commission, or Annual Special Purpose Financial Statement.

Eligibility Recipient Reporting Requirements

13. Submitted documentation provided under 11 (a) (b) and (c) will be subject to a review every five (5) years.

14. Submitted documentation provided under 11 (d) will be subject to review annually.

## Councillor Reason:

There is no obligation for the City to provide rating subsidies to sporting and community groups. The objectives of the Policy are to ensure that all sporting and community organisations:

- (i) leasing property owned by or vested in the City of Albany; or
- (ii) leased from a third party; or
- (iii) owned by the organisation under freehold title
- ... are treated equitably with regard to rate charges.

The Associations Incorporation Act 2015 ('the Act') commenced 1 July 2016 and all Registered Associations are required to comply with the Act by no later than 1 July 2019.

*The Act* introduces a new regulatory framework for Not-for-Profit organisations such as sport and recreation clubs, societies and community groups in Western Australia.

By the required date set down under *the Act* Associations must <u>review and update their rules</u>. *The Act* also introduces a number of changes regarding:

- financial reporting;
- governance;
- privacy;
- the rules;
- becoming incorporated; and
- membership of incorporated associations.

Under *the Act* a three–tiered system of financial reporting and accountability requirements based upon the association's revenue has been introduced:

- Tier 1 associations (revenue of less than \$250,000) can elect to prepare basic financial statements with no independent review or audit.
- Tier 2 associations (revenue of \$250,000 or more, but less than \$1M) must prepare financial reports that give a true and fair view of the financial position of the association in accordance with Australian Accounting Standards. Such reports must be reviewed by a member of a professional accounting body.
- Tier 3 associations (revenue of \$1M or more) must prepare financial reports that give a true and fair view of the financial position of the association in accordance with Australian Accounting Standards. Such reports must be audited by a member of a professional accounting body holding a public practicing certificate.

Introduction of *The Act* and the tiered reporting requirements by Law recognizes that Associations have significant differences in terms of size and operational and financial capacities.

Under *the Act*, when an Association grows in size and revenue its accountability correspondingly increases in proportion with the amount of funds under its management and/or governance.

The Commonwealth's *Australian Charities and Not-for-Profit Commission* regulates all Registered Charities and Not-for-Profits and has set accounting and reporting standards which mirror *the Act*.

When *the Act* is fully implemented by 1 July 2019, the documentation required under Part 12 (d) of the Amended Policy will be publicly available and downloadable.

The proposed amendments to the existing City of Albany *Ratings Subsidy Policy* will align the City's policy framework with both State and Federal Government frameworks, which aim to achieve greater levels of transparency and accountability within the Not-for-Profit Sector.

Through being an early adopter of alignment with regulatory practice across the sector, the City of Albany will demonstrate prudent, transparent and sustainable utilisation of public funds now and into the future.

## Officer Comment (Executive Director Corporate Services):

The notice of motion is not supported for the following reasons:

- (1) The motion seeks to significantly reduce the subsidy for all not for profits organisations with a turnover of over \$250,000 without any consultation with the community or affected organisations.
- (2) The motion also seeks to enforce changes to the Associations Incorporations Act well before the required date of 1 July 2019.

## 16. **REPORTS OF CITY OFFICERS**

## 17. MEETING CLOSED TO PUBLIC

ED045: HOST BID 2017 WA REGIONAL TOURISM CONFERENCE

CSF291: PARTIAL SURRENDER, EXTENSION AND VARIATION OF LEASE AND CONSENT DEEDS-ELECTRICITY GENERATION AND RETAIL CORPORATION T/A AS SYNERGY-ALBANY AND GRASMERE WIND FARM LEASES

CSF293: APPOINTMENT OF EXECUTIVE DIRECTOR DEVELOPMENT SERVICES

**18. CLOSURE** <u>9:07:30 PM</u> There being no further business the Mayor declared the meeting closed.

Jeley D/

Dennis W Wellington **MAYOR** 

## TABLED ADDRESS BY MS MAVIS JONES

Albany City Council Meeting, Tuesday 13 December, 2016 CENTENNIAL PARK SPORTING PRECINCT - WHAT IS LEFT FOR NON-SPORTING GROUPS?

I am here representing non-sporting groups who used what was called the North Road Leisure complex on a daily basis for exercise and fitness as well as an opportunity for social interaction with other users.

We enjoyed a tree lined leisure route that meandered in a figure eight round the complex, with two ponds which supported various species of water birds. The pathways have been removed and the ponds filled in to accommodate the Soccer & Cricket Pavilion, two car parks and a soccer goal storage area which addresses the needs of sports players, cars and spectators. Everything we enjoyed - the trees; the meandering pathway; the log fence; the ponds -has been taken away and it appears that it will not be replaced with anything equal to what we had.

We feel excluded, put on the outside of the fence along North Road on a bland concrete dual use pathway - 1 and a half meters away from traffic. Young mothers with prams and toddlers, grandparents and their grandchildren enjoyed being out in the fresh air with their families in the relative safety of an enclosed park - not being at risk on a pathway so close to main road traffic with no safety barrier.

Are we, as seniors, not a worthy part of the community who deserve to be able to walk in pleasant surroundings and enjoy keeping fit and maintaining our health in a way suitable to our age and physical capabilities - yes, some of us have walking sticks and use walkers but we still like to exercise and interact with the community. We can't all play sport.

Over the last 30 odd years the North Road facility has provided the whole community with a pleasant area to enjoy the outdoors, watch sporting activities, walk the dog, jog, and play games. Also it is surrounded with seniors accommodation and retirement homes - Bethel, Yakamia Gardens, Polly Mews, Albany Gardens and Boronia Gardens Lifestyle Villages, RAAF Amity Village, Baudin Gardens, Amaroo Village - all within easy waking distance and **central** to a large section of the community. Others drive, park and walk.

What has been taken away had enormous value and should be replaced and the needs of **community groups other than sporting clubs** should be considered and addressed. If it just sporting groups that are catered for then it will mean the facility runs the risk of being under utilised during the day for most of the year.

Two forlorn bollards proclaiming the "Leisure Route" still stand at either end, sad monuments to what we had and have now lost. Albany is becoming very attractive as a place to live with a temperate climate and enviable lifestyle. However, a large percentage of people taking up residence here are retirees. The Council needs to audit the facilities Albany offers for seniors and families and consider providing **more** facilities, not dismantling them. We urge the Council to take action and turn the Centennial Park Sporting Precinct into a facility the **whole** community can use and enjoy.

Thank you for listening. Mavis Jones, 8 Baudin Place Spencer Park

#### TABLED ADDRESS BY MS MAUREEN CREMIN

Item 7.

ED042.

2ab

**APPENDIX A** 

#### Albany Heritage Park Trails Concept Plan

Good evening Lord Mayor and Councillors thank you for this opportunity to state my Grishen opinion on the Albany Heritage Park Trails Concept Plan. I am Maureen Cremin now resident in Willyung, founder member of the Kalgan River Stewarts, currently the secretary of the Bushcarers Group Incorporated which is supported by the City of Albany.

> I would like to start by congratulating the Albany Mountain Bike Club on their strong campaign to achieve improved access to state of the art mountain bike trails in Albany. Collectively they have worked strategically and collaboratively to gain support from CoA councillors and staff to achieve their aims. They represent the hares in this race, however the tortoises represent the environmentalists who are now on the move and have thoughtfully and deliberately submitted several papers to this council expressing concerns about the potential impact on the environment with increased mountain bike trails on Mt Clarence and Mt Adelaide. The Bushcarers Group has sent each of you a letter requesting that no decision is made on the Albany Heritage Park Trails Concept Plan until after the Natural Reserves Strategy has been completed, and after due diligence has been undertaken, approved by the City of Albany staff and Councillors.

> My first question to this council is "has a full risk analysis been done for this proposal in relation to public indemnity"? Albany prides itself on being a highly desirable retirement location primarily for the environmental values. Many of these retirees enjoy peaceful bushwalking on the mounts, just as young people enjoy the adrenaline rush as they career downhill on their mountain bikes. I submit that given that 20.4Km of the proposed trails will be shared the risk of a mountain bike colliding with a senior citizen and causing serious injury is significant, and the City of Albany will be liable. I am well aware that the proponents claim that the risk is mitigated by the cyclists being encouraged to cycle up the shared trails and belt down the separate mountain bike trails, so my second question is how will this practice be enforced, especially during the school holidays when the senior mountain bike club members are at work?

My last question is - if the proposal is approved, will the City of Albany develop and maintain a sustainable ten year management plan to ensure all environmental and utilitari ind ,social risks are adequately managed on Mount Clarence and Mt Adelaide?

Thank you

13/12/2016

## APPENDIX A

#### TABLED DOCUMENT BY COUNCILLOR HAMMOND PD149

at a nearby base station. The phone

between its antenna and the antenna

call is then routed through the phone

network to the destination phone. Base station antennas must be elevated and located clear of physical obstruction to ancure wide coverance

-----

title on sam and

and a summer

stations to comply with an industry code of practice which requires telecommunications carriers to inform and consult with the local community when planning, installing or upgrading base stations.

phone, RF signals are transmitted

When a call is made from a mobile

#### How does the mobile phone areas. These antennas are part of Introduction phone base station antennas. that can be attributed to the low RF EME exposure from mobile Based on current research there are no established health effects Mobile Phone Base Stations and Health network operate? arising from exposure to RF EME concern of adverse health effects fact sheet provides information about the mobile phone network and the throughout Australia's populated antennas on towers and buildings There are mobile phone base station from base station antennas. emit low level radiofrequency (RF) electromagnetic energy (EME). This **Australian Radiation Protection** and Nuclear Safety Agency Australian Government Fact Sheet levels. is designed to protect people of all ACMA's regulatory arrangements and Media Authority (ACMA). The The ACMA also requires base guidelines, well below these harmfu sets limits, based on international which harmful effects occur and it research that shows the levels at Standard is based on scientific exposure to RF EME. The ARPANSA known adverse health effects from ages and health status against all RF Standard. The ARPANSA Standard the exposure limits in the ARPANSA require base stations to comply with Tohled by a Hermond Ocar 13/12/16. 15cm DD149

## TABLED DOCUMENT BY COUNCILLOR HAMMOND PD149



ORDINARY COUNCIL MEETING MINUTES - 13/12/2016

## TABLED ADDRESS BY MS MAVIS JONES

Albany City Council Meeting, Tuesday 13 December, 2016 CENTENNIAL PARK SPORTING PRECINCT - WHAT IS LEFT FOR NON-SPORTING GROUPS?

I am here representing non-sporting groups who used what was called the North Road Leisure complex on a daily basis for exercise and fitness as well as an opportunity for social interaction with other users.

We enjoyed a tree lined leisure route that meandered in a figure eight round the complex, with two ponds which supported various species of water birds. The pathways have been removed and the ponds filled in to accommodate the Soccer & Cricket Pavilion, two car parks and a soccer goal storage area which addresses the needs of sports players, cars and spectators. Everything we enjoyed - the trees; the meandering pathway; the log fence; the ponds -has been taken away and it appears that it will not be replaced with anything equal to what we had.

We feel excluded, put on the outside of the fence along North Road on a bland concrete dual use pathway - 1 and a half meters away from traffic. Young mothers with prams and toddlers, grandparents and their grandchildren enjoyed being out in the fresh air with their families in the relative safety of an enclosed park - not being at risk on a pathway so close to main road traffic with no safety barrier.

Are we, as seniors, not a worthy part of the community who deserve to be able to walk in pleasant surroundings and enjoy keeping fit and maintaining our health in a way suitable to our age and physical capabilities - yes, some of us have walking sticks and use walkers but we still like to exercise and interact with the community. We can't all play sport.

Over the last 30 odd years the North Road facility has provided the whole community with a pleasant area to enjoy the outdoors, watch sporting activities, walk the dog, jog, and play games. Also it is surrounded with seniors accommodation and retirement homes - Bethel, Yakamia Gardens, Polly Mews, Albany Gardens and Boronia Gardens Lifestyle Villages, RAAF Amity Village, Baudin Gardens, Amaroo Village - all within easy waking distance and **central** to a large section of the community. Others drive, park and walk.

What has been taken away had enormous value and should be replaced and the needs of **community groups other than sporting clubs** should be considered and addressed. If it just sporting groups that are catered for then it will mean the facility runs the risk of being under utilised during the day for most of the year.

Two forlorn bollards proclaiming the "Leisure Route" still stand at either end, sad monuments to what we had and have now lost. Albany is becoming very attractive as a place to live with a temperate climate and enviable lifestyle. However, a large percentage of people taking up residence here are retirees. The Council needs to audit the facilities Albany offers for seniors and families and consider providing **more** facilities, not dismantling them. We urge the Council to take action and turn the Centennial Park Sporting Precinct into a facility the **whole** community can use and enjoy.

Thank you for listening. Mavis Jones, 8 Baudin Place Spencer Park

#### TABLED ADDRESS BY MS MAUREEN CREMIN

Item 7.

ED042.

2ab

**APPENDIX A** 

#### Albany Heritage Park Trails Concept Plan

Good evening Lord Mayor and Councillors thank you for this opportunity to state my Grishen opinion on the Albany Heritage Park Trails Concept Plan. I am Maureen Cremin now resident in Willyung, founder member of the Kalgan River Stewarts, currently the secretary of the Bushcarers Group Incorporated which is supported by the City of Albany.

> I would like to start by congratulating the Albany Mountain Bike Club on their strong campaign to achieve improved access to state of the art mountain bike trails in Albany. Collectively they have worked strategically and collaboratively to gain support from CoA councillors and staff to achieve their aims. They represent the hares in this race, however the tortoises represent the environmentalists who are now on the move and have thoughtfully and deliberately submitted several papers to this council expressing concerns about the potential impact on the environment with increased mountain bike trails on Mt Clarence and Mt Adelaide. The Bushcarers Group has sent each of you a letter requesting that no decision is made on the Albany Heritage Park Trails Concept Plan until after the Natural Reserves Strategy has been completed, and after due diligence has been undertaken, approved by the City of Albany staff and Councillors.

> My first question to this council is "has a full risk analysis been done for this proposal in relation to public indemnity"? Albany prides itself on being a highly desirable retirement location primarily for the environmental values. Many of these retirees enjoy peaceful bushwalking on the mounts, just as young people enjoy the adrenaline rush as they career downhill on their mountain bikes. I submit that given that 20.4Km of the proposed trails will be shared the risk of a mountain bike colliding with a senior citizen and causing serious injury is significant, and the City of Albany will be liable. I am well aware that the proponents claim that the risk is mitigated by the cyclists being encouraged to cycle up the shared trails and belt down the separate mountain bike trails, so my second question is how will this practice be enforced, especially during the school holidays when the senior mountain bike club members are at work?

My last question is - if the proposal is approved, will the City of Albany develop and maintain a sustainable ten year management plan to ensure all environmental and utilitari ind ,social risks are adequately managed on Mount Clarence and Mt Adelaide?

Thank you

13/12/2016

## APPENDIX A

#### TABLED DOCUMENT BY COUNCILLOR HAMMOND PD149

at a nearby base station. The phone

between its antenna and the antenna

call is then routed through the phone

network to the destination phone. Base station antennas must be elevated and located clear of physical obstruction to ancure wide coverance

-----

title on sam and

and a summer

stations to comply with an industry code of practice which requires telecommunications carriers to inform and consult with the local community when planning, installing or upgrading base stations.

phone, RF signals are transmitted

When a call is made from a mobile

#### How does the mobile phone areas. These antennas are part of Introduction phone base station antennas. that can be attributed to the low RF EME exposure from mobile Based on current research there are no established health effects Mobile Phone Base Stations and Health network operate? arising from exposure to RF EME concern of adverse health effects fact sheet provides information about the mobile phone network and the throughout Australia's populated antennas on towers and buildings There are mobile phone base station from base station antennas. emit low level radiofrequency (RF) electromagnetic energy (EME). This **Australian Radiation Protection** and Nuclear Safety Agency Australian Government Fact Sheet levels. is designed to protect people of all ACMA's regulatory arrangements and Media Authority (ACMA). The The ACMA also requires base guidelines, well below these harmfu sets limits, based on international which harmful effects occur and it research that shows the levels at Standard is based on scientific exposure to RF EME. The ARPANSA known adverse health effects from ages and health status against all RF Standard. The ARPANSA Standard the exposure limits in the ARPANSA require base stations to comply with Tohled by a Hermond Ocar 13/12/16. 15cm DD149

## TABLED DOCUMENT BY COUNCILLOR HAMMOND PD149



ORDINARY COUNCIL MEETING MINUTES - 13/12/2016