

### AGENDA

# ORDINARY MEETING OF COUNCIL

on Tuesday, 21<sup>st</sup> September 2004 7.30pm Wellstead Progress Association Hall

### **City of Albany**

#### \*\* Disclaimer \*\*

No responsibility whatsoever is implied or accepted by the City of Albany for any act, omission or statement or intimation Council/Committee meeting during formal/informal conversations with Staff. The City of Albany disclaims any liability for any loss whatsoever and howsoever caused arising out of reliance by any person or legal entity on any such act, omission or statement or intimation occurring Council/Committee meetings or discussions. Any person or legal entity who acts or fails to act in reliance upon any statement does so at that person's legal entity's own risk.

In particular and without derogating in any way from the broad disclaimer above, in any discussion regarding any planning application or application for a licence, any statement or limitation or approval made by a member or officer of the City of Albany during the course of any meeting is not intended to be and is not taken as notice of approval from the City of Albany. The City of Albany warns that anyone who has an application lodge with the City of Albany must obtain and only should rely on WRITTEN CONFIRMATION of the outcome of the application, and any conditions attaching to the decision made by the City of Albany in respect of the application.

Signed		Date: 10 <sup>th</sup> September 200	
	Andrew Hammond	-	
	Chief Executive Officer		



#### NOTICE OF AN ORDINARY COUNCIL MEETING

Her Worship The Mayor and Councillors

The next Ordinary Meeting of the City of Albany will be held on Tuesday, 21<sup>st</sup> September 2004 in the Wellstead Progress Association Hall, Wellstead, commencing at 7.30 pm.

(Signed)

Andrew Hammond
CHIEF EXECUTIVE OFFICER

10<sup>th</sup> Septmeber 2004

### TABLE OF CONTENTS

1.0	Decla	ration of Opening	4	
2.0	Reco	ecord of Attendance/Apologies/Leave of Absence (Previously Approved)		
3.0	Open	ing Prayer	4	
4.0	Respo	onse to Previous Public Questions Taken On Notice	4	
5.0	Publi	c Question Time	4	
6.0	Confi	rmation Of Minutes of Previous Minutes	4	
7.0	Appli	cations For Leave Of Absence	4	
8.0	Disclo	osure of Financial Interest	4	
9.0	Matte	ers for Which Meeting May Be Closed	5	
10.0	Petiti	ons/Deputations/Presentations	5	
11.0	Repo	rts – Development Services	6	
	11.1	Development	6	
		11.1.1 Development Application – Office – 43–47 Duke Street, Albany	7	
		11.1.2 Development Application – Warehouse – Lot 101 Chester Pass Road, Lange	16	
		11.1.3 Development Application – Relaxation of Condition – 8 Tasman St, Centennial Park	20	
		11.1.4 Development Compliance – Outbuilding – 143 Bayview Drive, Little Grove	23	
		11.1.5 Building Appeal – Retaining Wall – 11 Festing Street, Albany	27	
	11.2	Inspection Services		
		<ul><li>11.2.1 Local Law – Consider the Introduction of a Local Law for the Control, Keeping and Welfare of Cats</li></ul>	34	
		11.2.2 Local Law - Request to Permit Footpath Signage – Middleton Loop	37	
	11.3	Development Policy		
		11.3.1 Initiate Scheme Amendment – Lots 100, 102 & 103 Down Road, Drome	43	
		11.3.2 Final Approval on Amendment – Lot 302, Loc 21 Nanarup Rd, Lower Kalgan	47	
	11.4	Reserves Planning		
		Nil.	53	
	11.5	Development Service Committee		
		11.5.1Bushfire Management Committee Minutes – 1 September 2004	54	
		11.5.2Albany Streetscape Advisory Committee Minutes – 2 September 2004	57	

12.0	Repo	Reports – Corporate & Community Services	
	12.1	Finance	
		12.1.1 List of Accounts for Payment – City of Albany	59
	12.2	Administration	
		12.2.1 Variation to Lease Agreement – Modification to Building Envelope - Lease 6 Baxteri Road, Cheyne Beach	61
		12.2.2 Proposed New Lease for Albany Women's Rest House Association Inc on a Portion of Reserve 19464	65
		12.2.3 Proposed New Sublease for Amity Taxis on a Portion of Reserve 19464	69
		12.2.4 Date for Future Local Government Elections	73
		12.2.5 Extended Trading Hours within the City of Albany	76
		12.2.6 Management of Child Infant Health Clinics	80
	12.3	Library Services	
		Nil.	84
	12.4	Day Care Centre	
		Nil.	84
	12.5	Town Hall	
		Nil.	84
	12.6	Albany Leisure & Aquatic Centre	
		Nil.	84
	12.7	Great Southern Regional Cattle Saleyards	
		Nil.	84
	12.8	Corporate & Community Services Committee	
		12.8.1 Albany Town Hall Theatre Advisory Committee meeting minutes – 4 <sup>th</sup> August 2004	85
		12.8.2 Disability Services and Community Access Advisory Committee meeting minutes – 11 <sup>th</sup> August 2004	86
		12.8.3 Albany Arts Advisory Committee meeting minutes – 11 <sup>th</sup> August 2004	87
		12.8.4 Seniors Advisory Committee meeting minutes – 19 <sup>th</sup> August 2004	88
13.0	Repo	rts – Works & Services	89
	13.1	Waste Management	
		Nil.	90
	13.2	Asset Management	
		Nil.	90

mas Street oncrete Drainage Products until June 96  pply of Gravel – Marbellup Gravel Pit ivery of a Skid Steer Loader emoval of Second Hand Timber rery of Global Positioning System 113 113 114	
opply of Gravel – Marbellup Gravel Pit ivery of a Skid Steer Loader emoval of Second Hand Timber rery of Global Positioning System  113  113	
ivery of a Skid Steer Loader emoval of Second Hand Timber 107 ery of Global Positioning System 113 113	
emoval of Second Hand Timber 107 rery of Global Positioning System 113 113	
rery of Global Positioning System 110 113 113	
113 113	
113 113	
113 113	
113	
113	
114	
115	
118	
118	
ee	
118	
tion Bulletin 5	
Given 5	
5	
3	
ecision of the Meeting 5	
Motions Of Which Previous Notice Has Been Given Mayors Report Urgent Business Approved by Mayor or by Decision of the Meeting Closed Doors Next Ordinary Meeting Date Closure of Meeting	

#### 1.0 DECLARATION OF OPENING

### 2.0 RECORD OF ATTENDANCE/APOLOGIES/LEAVE OF ABSENCE (PREVIOUSLY APPROVED)

#### 3.0 OPENING PRAYER

"Heavenly Father, we thank you for the beauty and peace of this area. Direct and prosper the deliberations of this Council for the advancement of the City and the welfare of its people. Amen."

#### 4.0 RESPONSE TO PREVIOUS PUBLIC QUESTIONS TAKEN ON NOTICE

#### 5.0 PUBLIC QUESTION TIME

Council's Standing Orders Local Laws provide that each Ordinary Meeting of the Council shall make available a total allowance of 30 minutes, which may be extended at the discretion of Council, for residents in attendance in the public gallery to address clear and concise questions to Her Worship the Mayor on matters relating to the operation and concerns of the municipality.

Such questions should be submitted to the Chief Executive Officer, in writing, no later than 10.00am on the last working day preceding the meeting (the Chief Executive Officer shall make copies of such questions available to Members) but questions may be submitted without notice.

Each person asking questions or making comments at the Open Forum will be **LIMITED** to a time period of **4 MINUTES** to allow all those wishing to comment an opportunity to do so.

#### 6.0 CONFIRMATION OF MINUTES OF PREVIOUS MINUTES

6.1 Ordinary & Special Council Meeting Minutes (as previously distributed).

#### **DRAFT MOTION:**

THAT the following minutes:

• Ordinary Council meeting held on 17<sup>th</sup> August 2004; as previously distributed be confirmed as a true and accurate record of proceedings.

#### 7.0 APPLICATIONS FOR LEAVE OF ABSENCE

#### 8.0 DECLARATIONS OF FINANCIAL INTEREST

[Members of Council are asked to use the forms prepared for the purpose, aiding the proceedings of the meeting by notifying the disclosure by 3.00pm on that day.]

#### 9.0 MATTERS FOR WHICH MEETING MAY BE CLOSED

#### 10.0 PETITIONS/DEPUTATIONS/PRESENTATIONS

#### 11.0 REPORTS – DEVELOPMENT SERVICES

[Reports from this portfolio are included in the Agenda and photocopied on green – See Pages 6-57]

#### 12.0 REPORTS – CORPORATE & COMMUNITY SERVICES

[Reports from this portfolio are included in the Agenda and photocopied on yellow – See Pages 58-88]

#### 13.0 REPORTS – WORKS & SERVICES

[Reports from this portfolio are included in the Agenda and photocopied on pink – See Pages 89-113]

#### 14.0 REPORTS – GENERAL MANAGEMENT SERVICES

[Reports from this portfolio are included in the Agenda and photocopied on buff – See Pages 114-118]

#### 15.0 ELECTED MEMBERS' MONTHLY REPORT/INFORMATION BULLETIN

15.1 Elected Members' Report/Information Bulletin DRAFT MOTION

THAT the Elected Member's Report/Information Bulletin, as circulated, be received and the contents noted.

#### 16.0 MOTIONS OF WHICH PREVIOUS NOTICE HAS BEEN GIVEN

#### 17.0 MAYORS REPORT

### 18.0 URGENT BUSINESS APPROVED BY MAYOR OR BY DECISION OF THE MEETING

#### 19.0 CLOSED DOORS

#### 20.0 NEXT ORDINARY MEETING DATE

Tuesday 19<sup>th</sup> October 2004 at 7.30pm

#### 21.0 CLOSURE OF MEETING

# **Development Services**

**REPORTS** 

#### DEVELOPMENT SERVICES REPORTS

#### -REPORTS-

#### 11.1 DEVELOPMENT

#### 11.1.1 Development Application – Office – 43–47 Duke Street, Albany

File/Ward : A99835 (Frederickstown)

**Proposal/Issue** : Proposed Office (two tenancies)

**Subject Land/Locality** : Lot ATL S46, 43-47 Duke Street, Albany

**Proponent**: Michael Roberts Architect

Owner : Southern Office Services Pty Ltd

**Reporting Officer**(s) : Senior Planning Officer (G Bride)

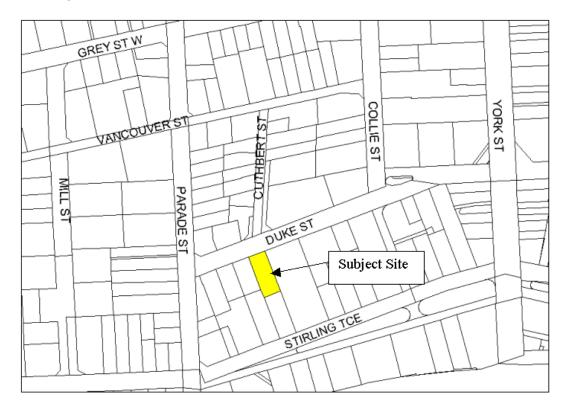
**Disclosure of Interest** : Nil

**Previous Reference**: Item 11.1.1 OCM - 20/7/04

**Summary Recommendation**: Grant conditional Planning Scheme Consent

**Bulletin Attachment** : Nil

Locality Plan :



#### **DEVELOPMENT SERVICES REPORTS**

#### Item 11.1.1 continued

#### **BACKGROUND**

- 1. At it's previous meeting dated 20 July 2004, Council resolved the following in relation to a proposed office development at 43-47 Duke Street, Albany:
  - "THAT subject to no objections being received during the public consultation period, Council resolves to issue a Conditional Planning Scheme Consent for an Office at 43-47 Duke Street, Albany and that the conditions include, but not be limited to, requirements that the developer:
  - (i) Provide the 13 parking bays within the boundaries of the subject land as shown on the approved plan.
  - (ii) Those parts of the approved building shown as Storage shall permanently remain as storage areas and not be converted into office or similar floor space.

THAT Council resolves pursuant to clause 7.22 of the City of Albany Town Planning Scheme 1A delegate to the Manager Development Services authority to issue a Conditional Planning Scheme Consent for an Office at 43-47 Duke Street, Albany."

2. In accordance with the above resolution, staff sought comments from the residents of Duke Street in relation to the car parking shortage, which equated to 4 bays under the Scheme, and 9 bays under Council's Policy. Two objections have been received from nearby landowners and their submissions follow this report.

#### STATUTORY REQUIREMENTS

- 3. Advertising of the car parking relaxation was undertaken in accordance with Clause 4.10 and 7.5 of Town Planning Scheme No. 1A.
- 4. As two objections have been received, Clause 4.10(b) of Town Planning Scheme No. 1A, requires Council to have regard to any expressed views prior to making its determination to grant the variation.
- 5. Council can resolve to apply the scheme standard, apply the policy standard or grant the variation.

#### **POLICY IMPLICATIONS**

6. Section 6.5 of the City of Albany Development Guidelines – Scheme 1A states the following in relation to parking:

"Each development in the Central Area zone shall provide the required number of car parking bays, consistent with the proposed use as part of the development. Where it is not practical to provide the additional car parking, Council may accept a cash payment or the transfer of land (free of cost) for carparking to be provided on the site, provided:

#### DEVELOPMENT SERVICES REPORTS

#### Item 11.1.1 continued

- (i) cash in lieu rates are calculated on the basis of 26 sq.m. per parking bay and include the cost of land within the development site, asphalt paving on a suitable basecourse, drainage, linemarking, landscaping and, where applicable, lighting; and
- (ii) the additional site coverage will not preclude the integration of access and car parking across lot boundaries."

#### FINANCIAL IMPLICATIONS

7. There are no financial implications relating to this item.

#### STRATEGIC IMPLICATIONS

8. In 1997 Council appointed Sinclair Merz Knights (SKM) to prepare the Albany Central Area Parking Strategy in order to provide a "Masterplan" (strategy) for the integration of parking facilities within the Albany Central Area. As part of this strategy it was recommended that for offices, 1 bay per 30m<sup>2</sup> GFA should be applied, given this was a proven standard applied by the majority of local governments across Western Australia.

#### **COMMENT/DISCUSSION**

- 9. In summary the following comments were received from two Duke Street residents:
  - The relaxation of parking will affect the current ambience of the street.
  - Parking is an ongoing issue in central Albany.
  - The lack of parking options as vacant land around this area is developed will be exacerbated by this relaxation.
  - Cuthbert Street is unsuitable for on-street parking, but some cars do already park there. More congestion in this area will be dangerous.
  - In summer the backpackers already takes up a lot of on-street parking, which causes difficulty in negotiating driveway access. The lack of off-street parking for this development will force parking further up Duke Street, further congesting the roadside.
  - Other government offices across from the church already park in the street.
  - Most of the customers for this development would park in the street at times, which will deteriorate the parking situation already experienced outside the church.
- 10. Staff believe that should the relaxation be allowed it would set an undesirable precedent along Duke Street and other inner city streets, whereby the erosion of proven off-street parking standards would only transfer the parking demand from private land onto the street, promoting congestion and compromising vehicular and pedestrian safety. As the street has a number of residences fronting it, such congestion has the potential to detract from the enjoyment of residing along this street.

#### DEVELOPMENT SERVICES REPORTS

#### Item 11.1.1 continued

- 11. Additionally, other businesses along this street, such as John Kinnear and Associates (which has a similar lot size), have met their car parking requirements on site, and allowing a lesser standard to apply to this development would be unequitable for such businesses.
- 12. If the applicant were to reduce the gross floor area of the building from 658m<sup>2</sup> to 520m<sup>2</sup> (which could involve a reduction in the size of the storage areas and some internal areas), the building would be in compliance with the scheme requirement of 1 per 40m<sup>2</sup>. Should the applicant not wish to pay a cash-in-lieu contribution, this could be a cost-effective option.
- 13. If Council were to accept the lesser scheme standard of 17 bays the cash-in-lieu payment would be reduced from \$81,900 to around \$36,400 for the 4 bays.

#### RECOMMENDATION

THAT Council resolves to issue a Conditional Planning Scheme Consent for an Office at 43-47 Duke Street, Albany and that the conditions include, but not be limited to, requirements that the developer:

- i) provide seventeen parking bays within the boundaries of the subject land, or pay cash-in-lieu, in accordance with Clause 6.5 of the City of Albany Development Guidelines Scheme 1A, for the remaining four bays; and
- ii) those parts of the approved building shown as Storage shall permanently remain as storage areas and not be converted into office or similar floor space.

Voting Requirement Simple Majority

.....

### MOVED COUNCILLOR WATERMAN SECONDED COUNCILLOR WELLINGTON

THAT Council, pursuant to Clause 4.10 (b) of the City of Albany Town Planning Scheme 1A, resolves to vary the development standards for 43-47 Duke Street, Albany to reduce the number of car parking bays required to be provided on that site to 13 bays as detailed on the plan attached to the development application.

#### **AND**

THAT the submissions received be noted, and Staff report back to Council at the earliest opportunity on car parking arrangements in Duke Street, particularly in regards to the potential to reduce congestion and improve safety.

#### **DEVELOPMENT SERVICES REPORTS**

#### Item 11.1.1 continued

#### **AND**

THAT Council resolve to issue a Conditional Planning Scheme Consent for an office at 43-47 Duke Street, Albany and that the conditions include, but not be limited to, requirements that the developer:

- a) Provide the 13 car parking bays within the boundaries of the subject land as shown on the approved plan.
- b) Those parts of the approved building shown as storage shall be permanently remain as storage areas and not converted into office or similar floor space.

#### **AND**

THAT Council resolves, pursuant to clause 7.22 of the City of Albany Town Planning Scheme 1A, to delegate to the Manager Development Services authority to issue a Conditional Planning Scheme Consent for an office at 43-47 Duke Street, Albany.

**MOTION CARRIED 9-4** 

#### Reason:

The submissions have highlighted an existing parking problem in Duke Street which this proposal will neither assist in resolving or making worse. Reducing the number of car parking bays needed to be provided on-site is appropriate in the circumstance, given the nature of the business involved and the substantial benefits this development will bring to the Duke Street precinct.

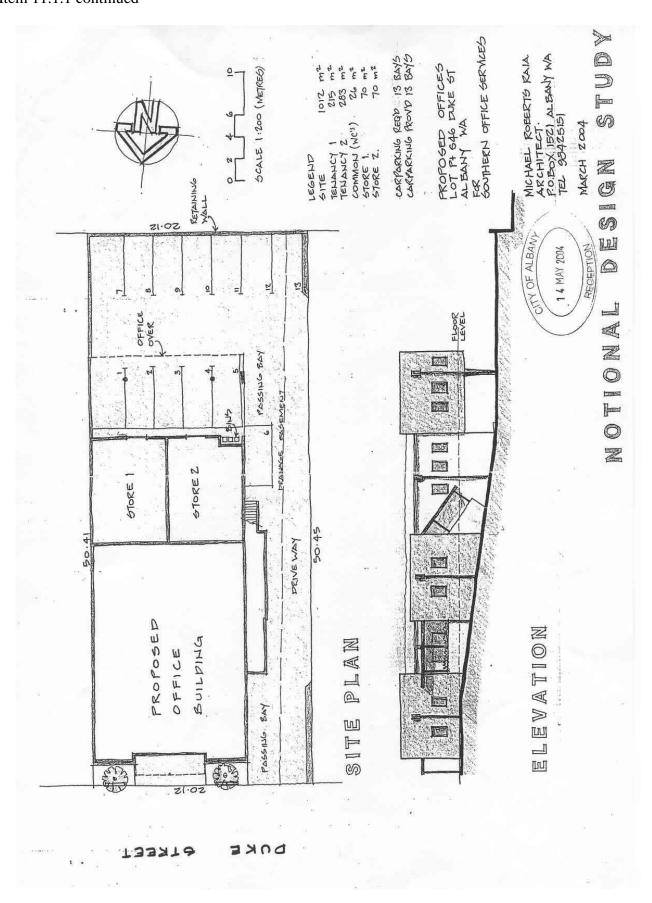
It was requested that names be recorded:

**For the Motion:** Mayor Goode, Councillors Demarteau, Emery, Evans, Lionetti, Waterman, Wellington, West, and Wolfe.

**Against the Motion:** Councillors Barton, Jamieson, Paver and Sankey.

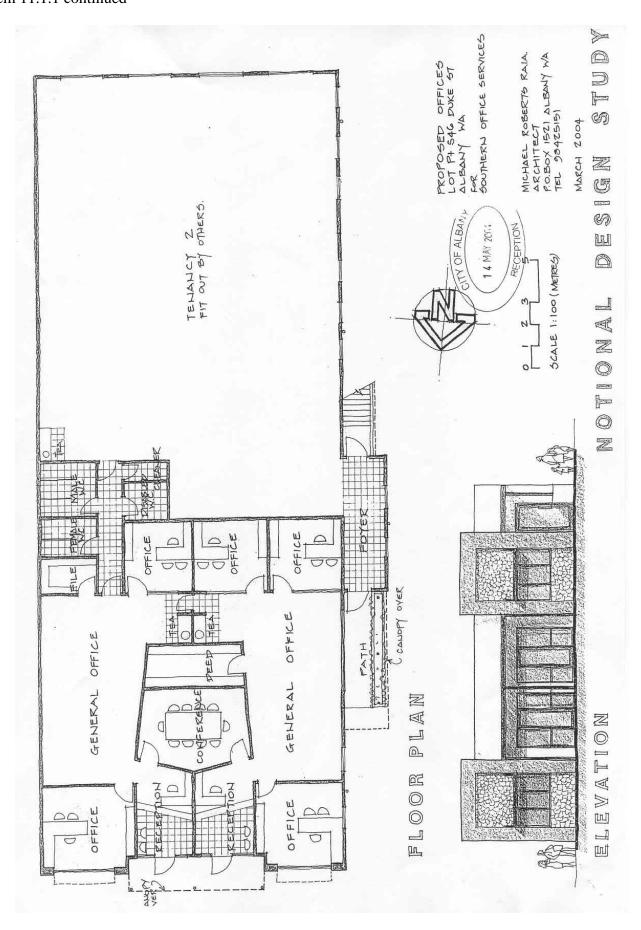
#### DEVELOPMENT SERVICES REPORTS

Item 11.1.1 continued



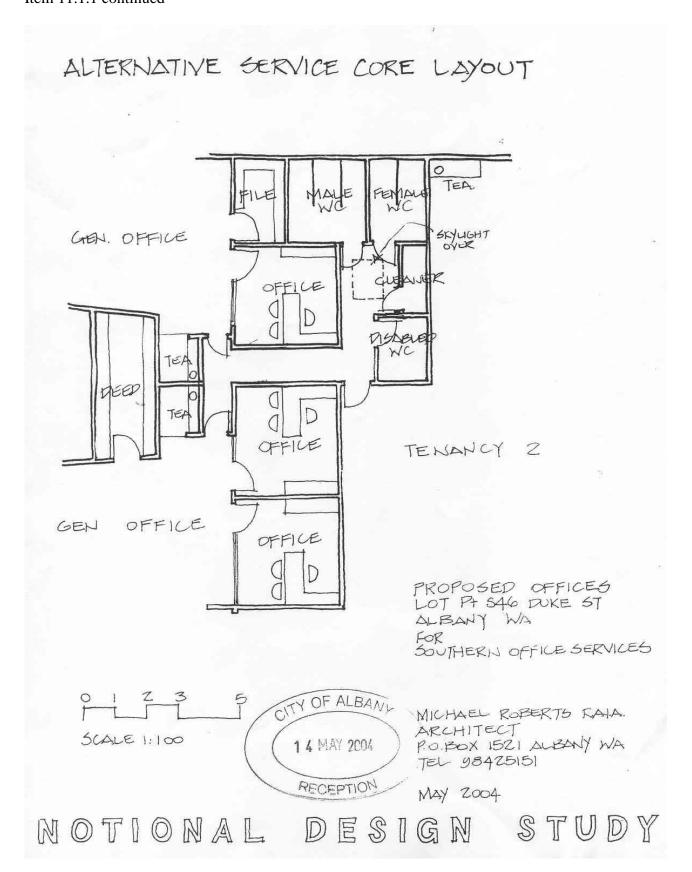
#### DEVELOPMENT SERVICES REPORTS

Item 11.1.1 continued



#### DEVELOPMENT SERVICES REPORTS

Item 11.1.1 continued



#### DEVELOPMENT SERVICES REPORTS

#### Item 11.1.1 continued

-	Décara	10000	10000			
- 1	Or	Ot	TO.	v	AT	TIO
.,	al	ICL	LC	11	UI	ve

P O Box 5153, Albany 6332 Telephone (08) 9842 6661 Email: circa@omninet.net.au

16 August 2004

Mr Graeme Bride Senior Planning Officer City of Albany P O Box 484 ALBANY WA 6331

CITY	OF ALBANT RECORDS
FILE:	A 99835
FILE:	111003
	1 7 AUG 2004
DOG:	IO2407869
OFFICE:	SP
ATTACH:	

Dear Graeme

Re: Your Reference A99835/PA7439/P245214 - Application for Planning Consent 43-47 Duke Street, Albany

Thank you for your letter regarding the application seeking a relaxation in regard to car parking requirements as specified in Town Planning Scheme 1A.

While being impressed with the appearance of the building in the plans, which will add to the streetscape and built environment of the area, I am writing to lodge my objection to this parking relaxation because:

- In summer when the Backpackers are busy, buses and cars line Duke Street between Cuthbert Street and Parade Street. This causes difficulty in negotiating driveway access at times. At the moment a number of these vehicles park on the street in the area of roadway which would be at the front of the proposed office. The lack of off street parking for the office block will force these cars and buses to park further up Duke Street, further congesting the roadside.
- The relaxation of parking will affect the current ambience of the street in light of one above.
- Parking is an ongoing issue in central Albany. The lack of parking options as vacant land around this area is developed will be exacerbated by this relaxation (eg the block of land next door to the Church).
- Cuthbert Street is unsuitable for on street parking, but some cars do already park there. More congestion in this area will be dangerous.

I urge council to uphold its Planning Scheme and not relax the scheme standard in this case.

Yours sincerely

Janette Rowe

#### DEVELOPMENT SERVICES REPORTS

#### Item 11.1.1 continued

#### Graeme Bride

From: bobelms [bobelms@westnet.com.au]
Sent: Sunday, 22 August 2004 3:02 PM

To: Graeme Bride

Subject: Re: Notice of Application for Planning Consent

Wesley Uniting Church, PO Box 335, Albany 6331. 22 August 2004.

Dear Sir,

Re Your A99835/PA7439/P245214 of 27th July 2004 - Notice of Application for Planning Consent.

I have just received the above letter which was addressed to the Church at 12-40 Duke Street. As you can see there has been a delay of almost a month before we received it.

Wesley Church would have serious objections to any plan which does not provide adequate parking for any planning project in Duke Street. The Church already has had discussions some time ago with the City Ranger about the problem of customers of the Government building opposite the Church parking in Duke Street outside Wesley Church at times when there are weddings or funerals. At times the hearse has had to park on the footpath in order to get the coffin into the Church. The Church requested yellow bays outside the Church to restrict parking but there are difficulties in providing these which need not be discussed here. The fact is that some of the staff and most of the customers for the Community Welfare Office opposite the church prefer to park in the street rather than use the off street parking behind that Government building.

The solution worked out with the Ranger was that Wesley staff should put "no parking" signs in the street out side the church when it is known that a funeral or a wedding is to be celebrated. However this does not work very well when staff from nearby buildings park before 9 a.m. and stay in that spot all day.

Obviously, from the information provided by you for us it is likely that the staff at the proposed offices would take up most of the offstreet parking. Most of the customers at times would park in the street which is going to exacerbate our problem further when they park in the street outside the Church.

We wish therefore to lodge an objection to the proposed planning decision on the grounds that it is very likely to cause the Church's problem with parking, much of it long term, outside the church to deteriorate further.

Yours faithfully.

J. R. (Bob) Elms, Secretary of Wesley Church Property and Finance

Committee.

#### DEVELOPMENT SERVICES REPORTS

#### 11.1.2 Development Application – Warehouse – Lot 101 Chester Pass Road, Lange

File/Ward : A186329 (Yakamia Ward)

**Proposal/Issue** : Application for a warehouse

Subject Land/Locality : Lot 101 on the Corner of Chester Pass Road

and the proposed Brooks Garden Boulevard.

**Proponent** : Howard and Associates

Owner : Kingopen Pty Limited

**Reporting Officer(s)** : Planning Officer (J Devereux)

**Disclosure of Interest** : Nil

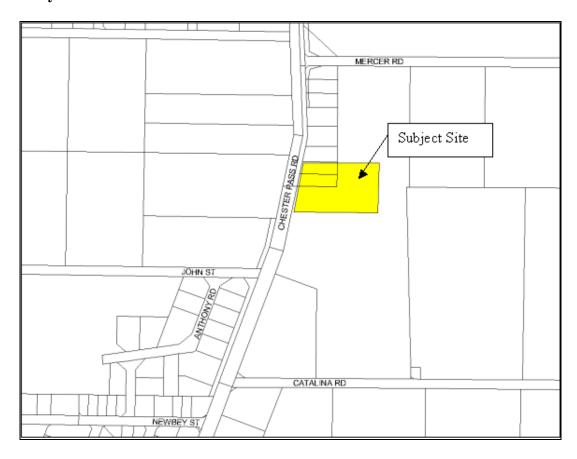
Previous Reference : OCM 17/02/04 - Item 11.1.3

OCM 18/05/04 - Item 18.1

**Summary Recommendation**: To issue a Notice of Planning Scheme Refusal

**Bulletin Attachment** : Nil

Locality Plan :



#### DEVELOPMENT SERVICES REPORTS

#### Item 11.1.2 continued

#### **BACKGROUND**

- 1. Council received an application on 29<sup>th</sup> June 2004, for a warehouse at lot 101 Chester Pass Road, Lange. Refer to attachment 1 for the site plan.
- 2. The proposal if for a 'Warehouse' with a proposed floor area of 1900m<sup>2</sup> and is proposed to be attached to the Harvey Norman building, approved by Council on the 24<sup>th</sup> June 2004.

#### STATUTORY REQUIREMENTS

- 3. The subject land is zoned 'Mixed Business' under Town Planning Scheme No. 3 (Scheme), and is subject to clause 5.22 of the Scheme. The relevant portion of that clause states;
  - "No person shall carry out any development within the Mixed Business <u>Zone unless</u> such development is in accordance with a <u>Precinct Plan</u> which has first been adopted by Council."
- 4. The proposed 'Warehouse' use has an 'A' classification under the zoning table of the Scheme, which is a discretionary use.
- 5. 'Warehouse' is defined as: -
  - "Any building or enclosed land, or part of a building or enclosed land, used for storage of goods and the carrying out of commercial transactions <u>involving the sale of such goods by wholesale."</u>

#### **POLICY IMPLICATIONS**

6. The proposal for a 'Warehouse' use as a separate land use is not consistent with the Catalina Central Structure Plan (CCSP). The CCSP has not addressed the issue of where 'warehouses' may be located, similar to other uses listed in the 'Mixed Business' zone, such as a 'Funeral Parlour' or 'Light Industry'. The land uses the CCSP does deal with are 'Neighbourhood Centre', 'Bulky Goods', 'Medical Centre', 'Service Station' and 'Grouped Dwellings'.

#### FINANCIAL IMPLICATIONS

7. Should the applicant appeal the refusal, than legal fees may be incurred.

#### STRATEGIC IMPLICATIONS

8. There are no strategic implications relating to this item.

#### **COMMENT/DISCUSSION**

9. As warehouse is classified as being an 'A' under the zoning table, Council has discretion to approve, but is bound by clause 5.22, mentioned in paragraph 3 above.

#### DEVELOPMENT SERVICES REPORTS

#### Item 11.1.2 continued

- 10. In the 'Mixed Use' zone any development is subject to an adopted Precinct Plan. Warehousing as a separate land use is not considered in the CCSP, as being a proposed use.
- 11. For the CCSP to be modified to allow this use, the landowner would need to justify to Council why there is a need and how the addition of extra floorspace within the CCSP would impact on the economy of Albany by preparing an 'Economic Impact Assessment'.
- 12. It is recommend that Council refuse the application for the reason that the proposed use 'Warehouse' is not permitted by the Precinct Plan (Precinct 1). Council should refuse this application, as no power resides to approve it.

#### RECOMMENDATION

THAT Council resolves to issue a Notice of Planning Scheme Refusal for the 'Warehouse' at Lot 101 Chester Pass Road, Lange for the following reason: -

- i) the Catalina Central Structure Plan, Precinct 1 does not permit the proposed use; and
- ii) the proposed use is not consistent with the remainder of Precinct 1.

Voting Requirement Simple Marjoirty

#### - Addendum to Officers Report -

- 11.1.2 Development Application Warehouse Lot 101 Chester Pass Road, Lange
- 13. Since the preparation and release of the Agenda, the land owners planning consultants have requested that Council consider the issue of amending Precinct Plan No 1 contained within the Catalina Central Planning Framework. This request has come about as a result that only 5 land uses are permitted in the defined and adopted Precinct areas.
- 14. A modification to the Precinct Plan would have to be prepared by Council (staff), presented to Council for consideration, advertised for a period of 21 days and represented to Council for adoption. Once this process has been undertaken, then Council can consider the building associated with the Harvey Norman site.
- 15. Prior to Council resolving to modify the Precinct Plan, Council needs to be aware of some issues associated with the Plan.
- 16. The Precinct Plan currently identifies that 5 land uses are permitted within the designated area. This does not match up with the uses listed in the zoning table within Town Planning Scheme No 3. The uses that are not contained within the Precinct Plan(s) are:

#### DEVELOPMENT SERVICES REPORTS

#### Item 11.1.2 continued

- a. Car Park
- b. Caretaker's House/Flat
- c. Civic Building
- d. Consulting Rooms
- e. Cultural
- f. Dry Cleaning Premises
- g. Educational Establishments
- h. Fish Shop
- i. Funeral Parlour
- j. Garden Centre
- k. Health Centre
- 1. Holiday Accommodation
- m. Holiday Homes
- n. Hospital
- o. Hotel
- p. Industry Light
- q. Industry Services
- r. Motel
- s. Museum
- t. Petrol Filling Station
- u. Private Clubs
- v. Public Amusement
- w. Public Assembly
- x. Public Recreation
- y. Public Utility
- z. Public Worship
- aa. Radio TV Installation
- bb. Tavern
- cc. Trade Display
- dd. Warehouse
- ee. Warehouse Sales Outlet
- 17. The Mixed Business Zone has been created to cater for a range of uses and some of the above listed uses may not be compatible with some of the precincts within Catalina area. The task for Council is to ensure that the precinct plans are modified to ensure that like uses are compatible.
- 18. An example of the compatibility issues, is that Harvey Norman is a bulky goods outlet, with the current proposal for a warehouse to be located in the building extension. A warehouse could accommodate a use such as a Repco or Atkins Carlye, which would attract a significant different clientele, which may affect things as carparking, types of vehicles moving through the site (trucks and cars and trailers), size of carparking bays and signage requirements.
- 19. Should Council consider that a review of the Precinct Plans are justified, then the review of the Precinct Plan(s) need to ensure that compatible uses are introduced into any Precinct Area, that the precinct areas are appropriately defined and that the design guidelines are consistent with the form of development proposed.

#### DEVELOPMENT SERVICES REPORTS

#### Item 11.1.2 continued

20. Therefore based on the request by the landowners planning consultant, and the problem that the current form of the precinct plans are restricting development, staff should undertake a review of the precinct plans and present that review and any required modifications to Council for consideration.

#### AMENDED RECOMMENDATION

#### THAT Council resolves to:-

- i) defer the consideration of a Planning Scheme Consent application for a "Warehouse" to be located on Lot 101 Chester Pass Road, Lange, until the consideration of a revised Precinct Plan being adopted by Council permitting the use; and
- ii) revisit the Precinct Plans prepared under the Catalina Central Planning Framework to ensure consistency between the zoning table within Town Planning Scheme No 3 and the Precinct Plans.

Voting Requirement Simple Majority

Councillor Barton declared an interest in this item, and left the chambers at 7.45pm. The nature of the interest is that she is an employee of Coles.

### MOVED COUNCILLOR WATERMAN SECONDED COUNCILLOR WELLINGTON

#### **THAT Council resolves to: -**

- i) Defer the consideration of a Planning Scheme Consent application for a "Warehouse" to be located on Lot 101 Chester Pass Road, Lange, until Council has been adequately briefed on the relationship of this proposal to the Catalina Central Planning Framework and Scheme 3;
- ii) Receive a report from Staff at the October meeting to allow debate to take place on the merits of Council reviewing the Precinct Plans (included in the Catalina Central Planning Framework) adopted under Clause 5.22 of Town Planning Scheme No 3.

**MOTION LOST 4-8** 

#### MOVED COUNCILLOR EVANS SECONDED COUNCILLOR JAMIESON

#### THAT Council resolves to:-

i) defer the consideration of a Planning Scheme Consent application for a "Warehouse" to be located on Lot 101 Chester Pass Road, Lange, until the consideration of a revised Precinct Plan being adopted by Council permitting the use; and

## ORDINARY COUNCIL MEETING MINUTES- 21/09/04 \*\* REFER DISCLAIMER \*\* DEVELOPMENT SERVICES REPORTS

#### Item 11.1.2 continued.

ii) revisit the Precinct Plans prepared under the Catalina Central Planning Framework to ensure consistency between the zoning table within Town Planning Scheme No 3 and the Precinct Plans.

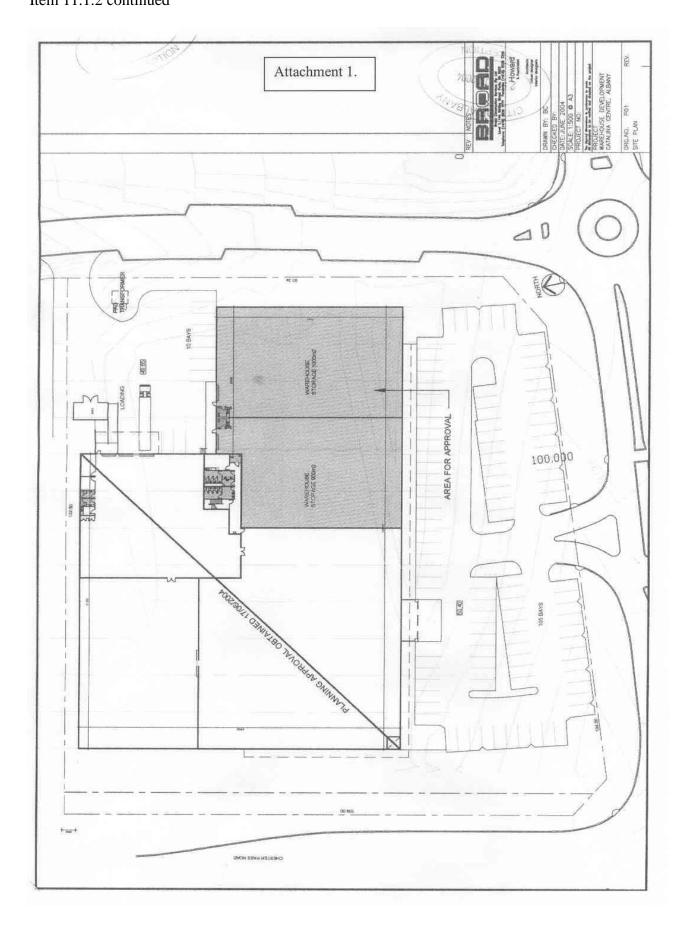
**MOTION CARRIED 8-4** 

Councillor Barton returned to the Chambers at 7.55pm

#### ORDINARY COUNCIL MEETING MINUTES- 21/09/04

### \*\* REFER DISCLAIMER \*\* DEVELOPMENT SERVICES REPORTS

#### Item 11.1.2 continued



#### DEVELOPMENT SERVICES REPORTS

#### 11.1.3 Development Application – Relaxation of Condition – 8 Tasman St, Centennial Park

File/Ward : A181365 (Frederickstown Ward)

**Proposal/Issue** : Occupation by person under 55 years of age in

Over 55 unit

**Subject Land/Locality** : Unit 3 6 - 8 Tasman Street, Albany

**Proponent**: Public Trustee on behalf of prospective

purchaser

Owner : M & L Roberts

**Reporting Officer(s)** : Manager Development (M Selby)

**Disclosure of Interest** : Nil

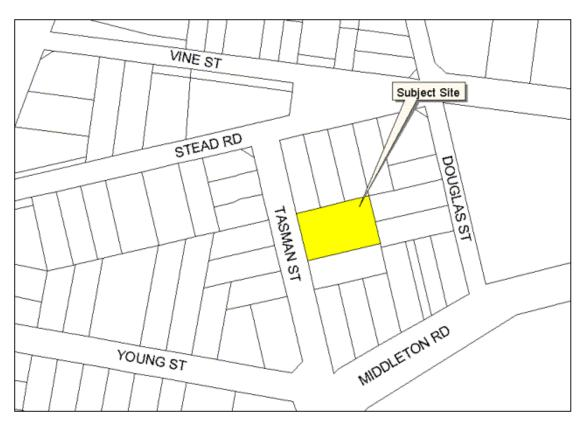
**Previous Reference** : Nil

**Summary Recommendation** : Allow occupation by a person under the age of

55

**Bulletin Attachment** : Nil

Locality Plan :



#### DEVELOPMENT SERVICES REPORTS

#### Item 11.1.3 continued

#### **BACKGROUND**

- 1. Council in 1999 granted approval to Grouped Dwelling and the applicant was granted a bonus 4<sup>th</sup> unit on the site because occupation of the units would be for people over 55, with an appropriate restriction placed on title at the time of development.
- 2. One of the units within the complex is under a contract of sale to a person under the mandatory age of 55.

#### STATUTORY REQUIREMENTS

3. Compliance with Planning Scheme Consent approval issued pursuant to Town Planning Scheme 1A.

#### **POLICY IMPLICATIONS**

4. There is no policy to cover this situation and no need for a policy to be formulated.

#### FINANCIAL IMPLICATIONS

5. There are no financial implications relating to this item.

#### STRATEGIC IMPLICATIONS

6. There are no strategic implications relating to this item.

#### COMMENT/DISCUSSION

- 7. Councillors have been provided under a separate confidential memo, details of the person purchasing the unit from the current owner.
- 8. Given the legal requirements, the Public Trustee is ensuring that the future occupant, who undertook negotiations with the current owner and was not aware of the restrictions on the occupation of the unit, can occupy with dwelling without Council enforcing the requirements of the planning approval. Therefore Council has been asked to relax the over 55 restriction in place.
- 9. It is not normal practice to allow occupation of a dedicated Aged Dwelling Unit, but Council may exercise its discretion and not enforce a portion of the planning scheme consent approval in place.
- 10. The future occupant has chosen this area for a number of reasons, which have been provided separately.
- 11. Given that this is a unique case, that Council can utilise its discretion (for compassionate reasons) and the period of non compliance is minimal, support to this request is considered appropriate.

## ORDINARY COUNCIL MEETING MINUTES- 21/09/04 \*\* REFER DISCLAIMER \*\* DEVELOPMENT SERVICES REPORTS

#### Item 11.1.3 continued

#### RECOMMENDATION

THAT Council advise the Public Trustee and prospective purchaser that it will permit the occupation of Unit 3, 6-8 Tasman Road, Albany by the purchaser who is under 55, provided the prospective purchaser is the only person under 55 occupying the premises.

Voting Requirement Simple Majority

### MOVED COUNCILLOR DEMARTEAU SECONDED COUNCILLOR EVANS

THAT Council advise the Public Trustee and prospective purchaser that it will permit the occupation of Unit 3, 6-8 Tasman Road, Albany by the purchaser who is under 55, provided the prospective purchaser is the only person under 55 occupying the premises.

**MOTION CARRIED 13-0** 

#### DEVELOPMENT SERVICES REPORTS

#### 11.1.4 Development Compliance – Outbuilding – 143 Bayview Drive, Little Grove

File/Ward : A5800 (Vancouver Ward)

**Proposal/Issue** : Non-compliance with Planning Approval

**Subject Land/Locality** : Lot 31, (143) Bayview Drive, Little Grove

**Proponent** : Bradley Kennedy

Owner : Bradley Kennedy

**Reporting Officer(s)**: Planning Officer (J Devereux)

**Disclosure of Interest** : Nil

**Previous Reference**: OCM 12/10/03 - Item 11.1.5

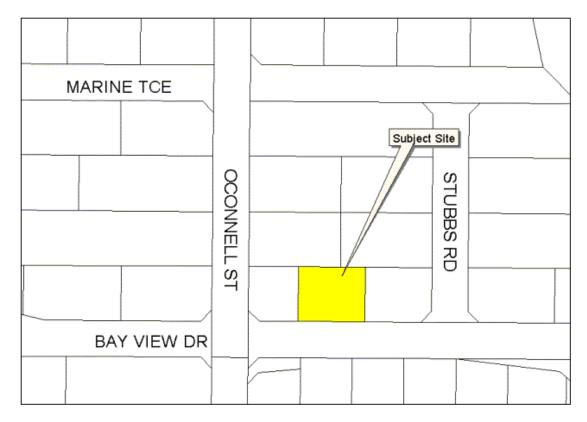
**Summary Recommendation**: To issue a Notice pursuant to Section 10 of the

Town Planning and Development Act 1928 (as

amended)

**Bulletin Attachment** : Nil

Locality Plan :



#### DEVELOPMENT SERVICES REPORTS

#### Item 11.1.4 continued

#### **BACKGROUND**

- 1. Council received an application for Planning Scheme Consent, for the construction of an outbuilding at 143 Bay View Drive, Little Grove.
- 2. The matter was considered by Council at the 'Ordinary Council Meeting' (OCM) held on the 21<sup>st</sup> October 2003, were it was resolved to refuse the application.
- 3. The applicant then appealed Council's decision to the 'Town Planning Appeal Tribunal', were the Tribunal upheld the appeal and conditionally approved the outbuilding.
- 4. Council Staff issued a building licence under their delegated approval on 19<sup>th</sup> March 2004, to the landowner.
- 5. The location of a window on the north-facing wall was brought to the attention of Council, by the adjoining landowner on 11 August 2004. His concerns were that the window did not comply with the direction of 'Town Planning Appeal Tribunal'.
- 6. The tribunal did not place a condition on the approval to prohibit a window in this position, on the north-facing wall. However, its decision was made on information it was provided with. In this regard, it was stated in the report considered by Council at the Ordinary Council Meeting on the 21<sup>st</sup> October 2003 that no windows would be located on the subject wall.
- 7. Council Staff received an initial building licence application that did not include a window in this north-facing wall. The applicant amended the plans by locating a window in this wall, prior to the licence being issued.
- 8. The approved building licence was issued with a window overlooking the neighbouring property. The proponent has been contacted and requested to remove the window. That request has been denied.

#### STATUTORY REQUIREMENTS

- 9. The land is zoned 'Residential Development' under Town Planning Scheme No. 3.
- 10. The 'Town Planning Appeal Tribunal' granted the planning approval for the outbuilding in February 2004.
- 11. The window, in this location, did not form part of the planning approval and President McGowan made the following comment when assessing the appeal: -

"The remaining question is one of amenity based on the ongoing concern that the combined effect of the subject property and the placement of the shed upon the existing level would impact upon the amenity of the neighbours...

#### DEVELOPMENT SERVICES REPORTS

#### Item 11.1.4 continued

There are trees which have been planted on the boundary between the subject property and lot 51. I am satisfied that will effect sufficient screening in time...

Again I am satisfied that the proposed arrangements and the introduction of the proposed shed will not adversely impact upon the amenity of the neighbour."

- 12. This statement only refers to the trees providing enough screening of the outbuilding and does not mention the impact of a window on the amenity of the neighbouring property. It is believed that President McGowan decision was made on the grounds that there would be no windows in this northern wall adjoining lot 51.
- 13. Council has the power pursuant to Section 10 of the Town Planning and Development Act 1928 to require the removal of the window. Council is required to give the applicant 60 days to rectify the breach, prior to undertaking legal proceedings.
- 14. Staff are not delegated to issue a notice under Section 10 of the Town Planning and Development Act 1928, without first gaining authority from Council.

#### POLICY IMPLICATIONS

15. There are no policy implications relating to this item.

#### FINANCIAL IMPLICATIONS

16. Should the applicant appeal the notice, or fail to adhere to its direction, legal fees may be incurred, pursuing the matter.

#### STRATEGIC IMPLICATIONS

17. There are no strategic implications relating to this item.

#### **COMMENT/DISCUSSION**

- 18. Council Staff have discussed the matter with the landowner. The landowner is not prepared to voluntarily remove the window, but is prepared to construct screening on the boundary to prevent overlooking.
- 19. This compromise has been discussed with the adjoining landowner, who is not prepared to except this or any other compromise. There is also no capacity under Town Planning Scheme No. 3 to modify the approval notice, once it is issued.
- 20. As a result of the breach of the Planning Approval issued by the Tribunal, it is recommended that Council issue a Section 10 Notice requiring the removal of the window in the northern wall of the outbuilding and replacing the opening with Colorbond® metal wall sheeting, matching the cladding of the shed, within sixty (60) days.

#### DEVELOPMENT SERVICES REPORTS

#### Item 11.1.4 continued

#### RECOMMENDATION

#### THAT Council;

- delegates authority to the Manager Development to take action in accordance with Section 10(2) & 10(3) of the Town Planning and Development Act 1928 (as amended), against the landowner of Lot 31, (143) Bayview Drive, Little Grove, requiring the following to be undertaken within sixty (60) days of written notice:
  - a) remove the window in the north wall of the outbuilding and replace the opening with Colorbond® metal wall sheeting, matching the cladding of the shed; and
- ii) delegates authority to the Manager Development to take legal action against the landowner should the Section 10 (3) Notice not be complied with in the specified time.

Voting Requirement Simple Majority

.....

### MOVED COUNCILLOR PAVER SECONDED COUNCILLOR EMERY

#### **THAT Council;**

- i) delegates authority to the Manager Development to take action in accordance with Section 10(2) & 10(3) of the Town Planning and Development Act 1928 (as amended), against the landowner of Lot 31, (143) Bayview Drive, Little Grove, requiring the following to be undertaken within sixty (60) days of written notice:
  - a) remove the window in the north wall of the outbuilding and replace the opening with Colorbond® metal wall sheeting, matching the cladding of the shed; and
- ii) delegates authority to the Manager Development to take legal action against the landowner should the Section 10 (3) Notice not be complied with in the specified time.

**MOTION CARRIED 12-1** 

#### DEVELOPMENT SERVICES REPORTS

#### 11.1.5 Building Appeal – Retaining Wall – 11 Festing Street, Albany

File/Ward : A97453 (Frederickstown Ward)

**Proposal/Issue** : Minister's Response to Appeal against Section

401 Notices on Retaining Wall

**Subject Land/Locality** : Lot 0 (11) Festing Street, Albany

**Proponent** : N/A

Owner : L Roberts

Reporting Officer(s) : Executive Director Development Services

(R Fenn)

**Disclosure of Interest** : Nil

**Previous Reference** : OCM 20/07/04 – Item 19.1

OCM 15/06/04 – Item 18.1 OCM 20/01/04 – Item 11.1.4

**Summary Recommendation**: Serve notice on landowner

**Bulletin Attachment** : Nil

Locality Plan :



#### DEVELOPMENT SERVICES REPORTS

#### Item 11.1.5 continued

#### **BACKGROUND**

- 1. The Minister for Housing and Works has written to Council, advising that the Notice(s) issued by Council under Section 401 (1)(a) and (b) of the *Local Government (Miscellaneous Provisions) Act 1960* on the retaining wall constructed on 11 Festing Street, is "defective". A copy of the Minister's letter is attached to this report.
- 2. Mrs Roberts has also written to Council requesting that the decision to issue a Section 401 Notice be rescinded.

#### STATUTORY REQUIREMENTS

- 3. Section 401 of the Local Government (Miscellaneous Provisions) Act 1960 states;
  - 401. Notice of required alterations
  - (1) A local government may, during or after the erection of a building in its district, give to the builder or owner of the building, written notice of anything, in the construction of the building:
    - (a) which tends to render the building unsafe or prejudicial to the public interest:
    - (b) which is not in compliance with, or is a departure from, the plans and specifications for the building, of which plans and specifications the approval of the local government has been obtained as required by this Act, or which is a contravention of this Act; or
    - (c) which, where permission of the local government is required for carrying it out, has been carried out without that permission;

and requiring him to pull down or so alter the building as to remove the cause of the objection and on being served with the notice the builder or owner shall comply with the requisition, unless where he has a right of appeal against the requisition, he exercises the right with due diligence, and the referees mentioned in Division 19 or the Minister, as the case may be, quash the requisition on appeal.

#### **POLICY IMPLICATIONS**

4. There are no policy implications relating to this item

#### FINANCIAL IMPLICATIONS

5. The Minister has intimated that Council may wish to engage the services of a structural engineer to review the efficacy of the wall. That requirement has not been costed.

#### DEVELOPMENT SERVICES REPORTS

#### Item 11.1.5 continued

#### STRATEGIC IMPLICATIONS

6. There are no strategic implications relating to this item.

#### COMMENT/DISCUSSION

- 7. It is unclear from the Minister's letter whether he has upheld the appeal outside of the regulatory process that has been put in place to determine the appeal, or whether he is requesting that Council reconsider its position on the Notice.
- 8. On examining the need for the wall be demolished, reference is made to the Notice issued under Section 401 (1) (c) of the Act in 1998. That Notice related to the wall being constructed without the appropriate licence being issued and required that it be demolished. A "post-construction" building licence was issued by Council, under instruction from the Minister, following the Minister's consideration of the appeal in July 1998. The Minister has challenged Council to provide an explanation why the Notice should not be seen as an attempt to have him review that earlier Ministerial decision.
- 9. During the period the wall has been in-situ, it has not shown any marked signs of structural failure, despite the actions of the neighbouring landowner in digging alongside and below the base of the wall. As previously reported to Council, Staff are not in a position to recommend to Council the expenditure of funds to engage a structural engineer to check the integrity of the wall when it appears to be meeting its performance requirements and has done so since 1998.
- 10. On the question of building contrary to the approved plans, strict compliance with the original plans is not considered by the Minister as being adequate grounds for taking further action on the wall, given the history of this dispute and the amount of money spent by the various parties. The City of Albany would only be justified in taking further action if it has clear evidence that the wall in its current condition is unsafe, according to the Minister.
- 11. Council has relied upon the Wood and Grieve Report to verify the structural adequacy of the retaining wall in the past. In so doing, Council has requested the owner to undertake remedial work on the wall. In his inspection report from his most recent visit to the wall, Wood and Grieve's structural engineer noted the necessity for the wall to extend 350mm below ground level, or for a key to be added below the base of the wall to prevent the future erosion of the soil adjacent to and from under the wall. The report stated that the "immediate structural integrity" of the wall would not be compromised if the base of the wall was to finish at ground level. However, the "long-term stability of the wall" would be compromised if 350mm of soil was not retained above the base of the wall or the concrete key which he suggests be placed below it.

### DEVELOPMENT SERVICES REPORTS

### Item 11.1.5 continued

- 12. A report from the Principal Building Surveyor was tabled at the June meeting of Council, highlighting deficiencies in the concrete key required by the structural engineer to be installed below the retaining wall, on the common boundary between 11 and 13 Festing Street. The integrity of that key is paramount to the longer term stability of the wall; the Minister has indicated that Council may wish to pursue further remedial work being undertaken on the wall rather than requiring it to be pulled down.
- 13. The owners have requested that the motion of Council relating to agenda item 18.1 from the meeting on the 15th June 2004 be rescinded. That motion reads;
  - "THAT Council instructs the Chief Executive Officer to serve upon the owner of 11 Festing Street notices under S401 (1) a) and Section 401 (1) b) of the Local Government (Miscellaneous Provisions) Act 1960 requiring that the retaining wall be pulled down and reconstructed in accordance with the plans and specifications approved by the City of Albany and appropriate Australian Standards for retaining walls."
- 14. For that request to be considered, five Councillors will need to nominate that the rescission motion be debated.

### RECOMMENDATION

### THAT:

- based upon the Minister's advise that Council's Notice is defective, Council resolve to withdraw the Notice issued on the 21<sup>st</sup> June 2004, under Sections 401(1)(a) and (b) of the Local Government (Miscellaneous Provisions) Act 1960, upon Mrs L Roberts in respect to the retaining wall at 11 Festing Street, Albany;
- ii) Council, pursuant to Section 401 (1) (a) of the Local Government (Miscellaneous Provisions) Act 1960, issue a Notice upon Mrs L Roberts requiring the completion of the concrete key beneath the retaining wall along the western boundary of 11 Festing Street, Albany as required by the Wood and Grieve structural report; and
- pursuant to Section 401 (5) of the Local Government (Miscellaneous Provisions) Act 1960, the Principal Building Surveyor be required, prior to Certifying that any work has been completed in accordance with the Notice issued under Section 401 (1) (a), to;
  - i) arrange for a detailed photographic record of the retaining wall at 11 Festing Street, Albany; and
  - ii) arrange for a feature survey of the in-situ retaining wall and the ground levels along the western boundary of 11 Festing Street, Albany.

voting	Kequir	ement	Simple	e ma	jority

### DEVELOPMENT SERVICES REPORTS

### Item 11.1.5 continued

### RECOMMENDATION

THAT based upon the Minister's advise that Council's Notice is defective, Council resolve to withdraw the Notice issued on the 21<sup>st</sup> June 2004, under Sections 401 (1) (a) and (b) of the Local Government (Miscellaneous Provisions) Act 1960, upon Mrs L Roberts in respect to the retaining wall at 11 Festing Street, Albany.

### **AND**

THAT Council, pursuant to Section 401 (1) (a) of the Local Government (Miscellaneous Provisions) Act 1960, issue a Notice upon Mrs L Roberts requiring;

- (a) the removal from the neighbouring property of any section of the retaining wall that protrudes across the boundary of the subject land; and
- (b) the installation of scour protection measures to the western edge of the retaining wall along the boundary of 11 Festing Street, Albany as required by the Wood and Grieve letter dated 5<sup>th</sup> February 2004, by means of a concrete key having a minimum breadth of 200 mm behind the face of the wall and extending 350mm below ground level where any section of the wall does not extend that distance below ground level; and
- (c) the scour protection measures be contained entirely within the boundaries of the subject land.

### **AND**

THAT, pursuant to Section 401 (5) of the Local Government (Miscellaneous Provisions) Act 1960, the Principal Building Surveyor be required, prior to certifying that any work has been completed in accordance with the Notice issued under Section 401 (1) (a), to;

- (a) arrange for a detailed photographic record of the retaining wall at 11 Festing Street, Albany; and
- (b) arrange for a feature survey of the in-situ retaining wall and the ground levels along the western boundary of 11 Festing Street, Albany; and that the Chief Executive Officer oversee the final inspection program for the remedial work.

Voting Requirement Simple Majority

# MOVED COUNCILLOR WELLINGTON SECONDED COUNCILLOR WATERMAN

THAT based upon the Minister's advise that Council's Notice is defective, Council resolve to withdraw the Notice issued on the 21<sup>st</sup> June 2004, under Sections 401 (1) (a) and (b) of the Local Government (Miscellaneous Provisions) Act 1960, upon Mrs L Roberts in respect to the retaining wall at 11 Festing Street, Albany.

### DEVELOPMENT SERVICES REPORTS

### Item 11.1.5 continued

### AND

THAT Council, pursuant to Section 401 (1) (a) of the Local Government (Miscellaneous Provisions) Act 1960, issue a Notice upon Mrs L Roberts requiring;

- (a) the removal from the neighbouring property of any section of the retaining wall that protrudes across the boundary of the subject land; and
- (b) the installation of scour protection measures to the western edge of the retaining wall along the boundary of 11 Festing Street, Albany as required by the Wood and Grieve letter dated 5<sup>th</sup> February 2004, by means of a concrete key having a minimum breadth of 200 mm behind the face of the wall and extending 350mm below ground level where any section of the wall does not extend that distance below ground level; and
- (c) the scour protection measures be contained entirely within the boundaries of the subject land.

### **AND**

THAT, pursuant to Section 401 (5) of the Local Government (Miscellaneous Provisions) Act 1960, the Principal Building Surveyor be required, prior to certifying that any work has been completed in accordance with the Notice issued under Section 401 (1) (a), to;

- (a) arrange for a detailed photographic record of the retaining wall at 11 Festing Street, Albany; and
- (b) arrange for a feature survey of the in-situ retaining wall and the ground levels along the western boundary of 11 Festing Street, Albany; and that the Chief Executive Officer oversee the final inspection program for the remedial work.

**MOTION CARRIED 10-3** 

It was requested that the names be recorded:

For the Motion: Mayor Goode, Councillors Barton, Demarteau, Emery, Evans,

Lionetti, Waterman, Wellington, West and Wolfe.

Against the Motion: Councillors Jamieson, Paver and Sankey.

### DEVELOPMENT SERVICES REPORTS

### Item 11.5.1 continued



# HON NICK GRIFFITHS LLB MLC MINISTER FOR HOUSING AND WORKS; RACING AND GAMING; GOVERNMENT ENTERPRISES; LAND INFORMATION



Our Ref: DHW 21060-04; 25246-04

3 9 AUS 2004

Mr Andrew Hammond Chief Executive Officer City of Albany PO Box 484 ALBANY WA 6331

FILE:	A 97453
FILE:	The second secon
	- 1 SEP 2004
DOC:	1CR408528
OFFICE:	C50: 532S
ATTACH:	The state of the s

Dear Mr Hammond

### APPEAL RETAINING WALL AT 11 FESTING STREET - CITY OF ALBANY

I refer to the Section 401 Local Government (Miscellaneous Provisions) Act 1960 notices issued on 21 June 2004, to the building owner with respect to a retaining wall at 11 Festing Street, Albany.

The notice(s) is defective. It does not outline what is unsatisfactory under Section 401(1)(a) and 401(1)(b) and therefore opens the same matters to be reviewed simultaneously by two independent tribunals. For this reason I do not consider it appropriate to appoint a referee under Division 19 of the Act or consider an appeal under Division 18 A of the Act.

I note that a 401(1)(c) notice to pull down the wall was considered on appeal by a previous Minister and that he upheld the appeal on 10 July 1998 against the requirements of the notice. Such appeals are not subject to further review by myself.

I also note that a 401(1)(a) notice was issued in October 2003 for remedial work, that the owner has apparently complied with that notice, and that in accordance with section 401(5) you advised the owner on 17 February 2004 that the work had been satisfactorily carried out and that the City will take no further action.

I am aware that this retaining wall has been a matter of dispute for some years between the adjoining neighbours and has become a matter of conjecture in the local community. I also refer to my previous correspondence on 17 November 2003 and 31 December 2003.

If the City wishes to issue new notices in respect of this retaining wall I would expect it to demonstrate:

- 1. Why the issuing of a new notice to pull down the wall does not constitute an attempt to review the previous Minister's decision on 10 July 1998.
- 2. What has changed to the condition of the wall since February 2004 when the City of Albany confirmed that the requirements of its notice of 21 October 2003 had been fulfilled and it intended to take no further action.
- 3. Why the wall should be pulled down rather than further remedial work being required.

10th Floor, London House 216 St George's Terrace Perth WA 6000 Telephone (08) 9222 8950 Facsimile (08) 9222 8951

### DEVELOPMENT SERVICES REPORTS

Item 11.1.5 continued

2

I note from our previous correspondence and from the (defective) notice issued on 21 June 2004 that the primary issue is whether the owner has constructed the wall to the proportions and details in the original design drawing. Given the history of this dispute and the amount of money spent by the various parties I do not consider it reasonable at this late stage to require strict compliance with a design drawing some five or six years old. The City of Albany is only justified in taking further action if it has clear evidence that the wall in its current condition is unsafe.

Given the reports of Wood and Grieve Engineers in June 2003 and February 2004 and the declarations by Mr Roberts, a Registered Architect, that the wall was constructed in accordance with the Wood and Grieve Engineers' design, the only way the City of Albany can consider the wall to be unsafe is to have carried out its own thorough inspection to confirm the proportions and construction of the wall and to have had confirmed by a practicing structural engineer that the wall so constructed is unsafe.

In the absence of such clear and incontrovertible evidence the City of Albany's (defective) notice of 21 June 2004 seems quite inappropriate.

Yours sincerely

HON NICK GRIFFITHS LLB MLC

MINISTER FOR HOUSING AND WORKS; RACING AND GAMING

GOVERNMENT ENTERPRISES; LAND INFORMATION

Cc: Michael Roberts

11 Festing Street ALBANY WA 6330

### DEVELOPMENT SERVICES REPORTS

Item 11.1.5 continued

Lesley Roberts 11 Festing Street Albany WA 6330

Your Ref: A97453/O304982

2 September 2004

The Chief Executive Officer City of Albany PO Box 484 ALBANY WA 6331

Dear Sir

### 11 FESTING STREET ALBANY RETAINING WALL

I refer to my appeal to the Minister for Housing and Works against the Notice which has been issued by the City of Albany to me under the *Local Government* [Miscellaneous Provisions] Act 1960 Sections 401 (1a) and 401 (1b).

I note that the Minister has formally advised the City of Albany that the notice(s) is defective and that he considers it inappropriate to appoint a referee under Division 19 of the Act or consider an appeal under Division 18 A of the Act.

I again refer you to my letter dated 23 June where I demanded that Albany City Council rescinds the resolution which authorized the issue of the Section 401 Notice and withdraws the Notice. It is clear from the Minister's response that the Notice, which was issued is defective, therefore Council must take responsibility for it's actions and consequences and now withdraw the Notice.

As you are now aware, the (defective) 401-Notice issued by City of Albany at the same time as we were about to settle the contract for the sale of our home caused the delay and eventual loss of the sale.

I am outraged that council's manifestly unreasonable actions have caused my family enormous stress and substantial financial loss.

I await your response.

d. E. Roberto

Yours sincerely

Lesley Roberts

### DEVELOPMENT SERVICES REPORTS

### 11.2 INSPECTION SERVICES

# 11.2.1 Local Law – Consider the Introduction of a Local Law for the Control, Keeping and Welfare of Cats

File/Ward : MAN 052 (All Wards)

Proposal/Issue : Consider the introduction of a local law

relating to cats.

**Subject Land/Locality** : City of Albany

**Proponent**: N/A

Owner : N/A

**Reporting Officer(s)** : Manager Inspection Services (K Barnett)

**Disclosure of Interest** : Nil.

**Previous Reference** : N/A

**Summary Recommendation**: That Council defer the introduction of a cat

local law.

**Bulletin Attachment** : Nil.

**Locality Plan** : N/A

### **BACKGROUND**

1. Councillor Paver has requested that an agenda item, seeking support for the introduction of a local law for the control, keeping and welfare of cats, be prepared for Council consideration.

### STATUTORY REQUIREMENTS

2. The Local Government Act 1995 provides Local Governments with the power to make Local Laws considered necessary for the good government of their districts:

"Section 3.5 - Legislative power of local governments

"(1) A local government may make local laws under this Act prescribing all matters that are required or permitted to be prescribed by a local law, or are necessary or convenient to be so prescribed, for it to perform any of its functions under this Act."

### POLICY IMPLICATIONS

3. There are no policy implications relating to this item.

### DEVELOPMENT SERVICES REPORTS

### Item 11.2.1 continued

### FINANCIAL IMPLICATIONS

- 4. The cost of making a local law can be funded from the current budget.
- 5. Should a local law be adopted there would be costs associated with its implementation and operation. Whilst actual costs have not been quantified, some of the cost areas have been identified:
  - Registration;
  - Sterilisation subsidy costs, if applicable;
  - Construction of a pound suitable for cats;
  - Administration;
  - Additional Ranger;
  - Veterinary;
  - Additional Vehicle; and
  - Legal costs.
- 6. Should Council agree in principle to the idea of introducing a local law, an estimated cost of implementing the local law can be prepared before Council makes a final decision.

### STRATEGIC PLAN IMPLICATIONS

7. The Albany 2020 Charting Our Course Strategic Plan includes the following Port of Call:

"The Continual development of Council services & facilities to meet the needs of all stakeholders."

### **COMMENT/DISCUSSION**

- 8. From time to time the City has received requests from sections of the community for the introduction of a "Cats Local Law", which it is believed will either eliminate or greatly reduce perceived problems associated with cats. However, anecdotal evidence suggests that the few local laws adopted within Western Australia have not worked, and statewide legislation, similar to the Dog Act, is a more appropriate method of controlling cats.
- 9. Unfortunately, the State Government has no plans to introduce statewide legislation dealing with cats.
- 10. The majority of problems associated with cats are well documented and can be arranged into four groups:

### Nuisance

The most common concerns appear to be trespass, defecating in garden beds and noise due to cats "crying", "calling", and fighting.

### DEVELOPMENT SERVICES REPORTS

### Item 11.2.1 continued

### Welfare

The welfare of the "owned" cat is an issue. It is generally accepted that all cats should receive an acceptable standard of care, however many residents with a genuine concern for the welfare of pet cats could be upset by any perception of an "anti-cat" attitude.

### • <u>Predation of native wildlife</u>

It is fair to say that cat predation is a real issue. However, while cats do have a natural hunting instinct, not all cats hunt. Therefore to single out cats for their hunting instincts could well create division.

### Human health

The risk to human health from straying cats is often cited as reason to introduce local laws, however cats are not considered a significant human health issue. The two main risks, roundworm and ringworm, which are generally resolved through normal hygiene practices, encouraging owners to worm cats regularly and discouraging children from patting unfamiliar cats.

- 11. To date, the only type of cat management adopted by the City is a restriction under Clause 43 of the Animals Local Law on the number of cats a person my keep.
- 12. According to the Department of Local Government & Regional Development database, some six local governments have local laws relating to cats. Should Council resolve to introduce a cat local law, a draft based on these other local laws would be developed for consideration.
- 13. Councillor Paver has requested a recommendation supporting the introduction of cat control. Staff are not strongly supporting or objecting to that proposal, however are concerned that the current Council by Council approach to cat control is confusing to the public and will lead to greater potential for non compliance. The following recommendation acknowledges those concerns.

### RECOMMENDATION

THAT Council defer the introduction of a Local Law relating to the control, keeping and welfare of cats, until a Statewide approach to cat control can be developed.

voling Kequirement Simple N	rajorny

### MOVED COUNCILLOR PAVER SECONDED COUNCILLOR JAMIESON

THAT Council consider the introduction of a Local Law for the Control, Keeping and Welfare of Cats and, prior to Council formally debating the issue, Staff provide Councillors with a comprehensive briefing on the issues associated with the introduction of the Local Law, including the approaches taken by other local authorities who have introduced Local Laws, any implementation issues that those local authorities have experienced, the capacity of Local Laws to

# ORDINARY COUNCIL MEETING MINUTES- 21/09/04 \*\* REFER DISCLAIMER \*\* DEVELOPMENT SERVICES REPORTS

### Item 11.2.1 continued.

deliver community expectations and an indicative financial model to minimise the costs associated with cat control.

**MOTION CARRIED 10-3** 

### Reason:

To make an informed decision on this matter Councillors need to be exposed to the experiences of other local authorities who have sought to control cats in their urban environments and the motion provides guidance to Staff on the matters to be addressed at the briefing session.

### DEVELOPMENT SERVICES REPORTS

### 11.2.2 Local Law - Request to Permit Footpath Signage - Middleton Loop

File/Ward : MAN 052 (All Wards)

**Proposal/Issue** : Relaxation of Council's Local Laws and Policy

Subject Land/Locality : Middleton Loop, Albany

**Proponent** : Middleton Loop Business Operators

Owner : Various

**Reporting Officer(s)** : Manager Development (M Selby)

**Disclosure of Interest** : Nil

**Previous Reference**: OCM 17/6/2004 - Item 11.2.1

**Summary Recommendation**: Current Policing Practices be Maintained

**Bulletin Attachment** : Nil

**Locality Plan** : N/A

### **BACKGROUND**

- 1. In March 2000, Council finalised procedures for the handling of signs on Council reserves and a copy of those procedures follows this report item. The policy was fully implemented as from the 1st July 2000. This policy provides further clarity on Council's Local Law associated with "Activities in Thoroughfares and Public Places and Trading".
- 2. In June 2003 a further report was presented to Council, which resulted in Council maintaining the policy as attached to this item.
- 3. Councillor Waterman has requested that this issue be brought forward to Council for further consideration as a request and petition has been received from businesses located in Middleton Loop to allow "A" frame signs on the footpath.

### STATUTORY REQUIREMENTS

- 4. Council's "Activities in Thoroughfares and Public Places and Trading Local Law 2001" states in part;
  - "3.2 Advertising Signs
  - (1) A person shall not, without a permit
    - (a) erect or place an advertising sign on a thoroughfare; or
    - (b) post any bill or paint, place or affix any advertisement on a thoroughfare.

### DEVELOPMENT SERVICES REPORTS

### Item 11.2.2 continued

- (2) Notwithstanding subclause (1), a person shall not erect or place an advertising sign
  - (a) on a footpath;
  - (b) over any footpath where the resulting vertical clearance between the sign and the footpath is less than 2.5m;
  - (c) on or within 3 metres of a carriageway;
  - (d) in any location where, in the opinion of the local government, the sign is likely to obstruct lines of sight along a thoroughfare or cause danger to any person using the thoroughfare; or
  - (e) on any natural feature, including a rock or tree, on a thoroughfare, or on any bridge or the structural approaches to a bridge."
- 5. The guidelines adopted by Council in March 2000 related to early By-Laws, but they remain as an essential tool for staff to define those signs, which are acceptable in a thoroughfare.

### POLICY IMPLICATIONS

6. Council currently allows minor indiscretions without punishment, but repeat offenders are prosecuted as per the Local Law. Council cannot introduce a policy, which is contrary to the Local Law.

### FINANCIAL IMPLICATIONS

- 7. Strict adherence to the Local Law will require additional resourcing by Council.
- 8. A person who fails to comply with clause 3.2 of the Local Law may receive a \$100 modified penalty, via an infringement, or they may be fined up to \$5,000, with a daily penalty of \$500, if the matter is brought before the Court.

### STRATEGIC IMPLICATIONS

9. Council can decide to revoke its Local Law however that would leave the City with a legislative vacuum and no control over the placement of signs on footpaths or in road reserves.

### COMMENT/DISCUSSION

- 10. The request to Council is in effect is to create a special case for the Middleton Loop businesses. The Local Law is specific (clause 3.2) that no signs are permitted on the footpath.
- 11. If Council were to instruct staff that this area should not be policed, it would establish a precedent that other areas within the Central Area and other Commercial areas would wish to follow. If other areas were then granted an exemption, the Local Law would need to be repealed.

### DEVELOPMENT SERVICES REPORTS

### Item 11.2.2 continued

- 12. It should be noted that the City's Local Laws were drafted to protect the public and to provide direction to individuals on appropriate standards and behaviour. The fact that the Local Laws are not rigidly enforced does not negate the reason why they were originally drafted or provide justification for them to be revoked.
- 13. Council previously resolved that no "A" frame signage was permitted within the footpath and there appears to be no reason why this should change.

### RECOMMENDATION

THAT Council maintain its policy of requiring the removal of temporary signage placed on Council verges and footpaths, that exemptions to the City's Activities in Thoroughfares and Public Places and Trading Local Law 2001 be allowed in accordance with the "Policing of Signs on Council Reserves – 2000" guidelines.

Voting Requirement Simple Majority

# MOVED COUNCILLOR WATERMAN SECONDED COUNCILLOR WELLINGTON

THAT Council lay Item 11.2.2 on the table for one month while council officers investigate the Alfresco and Street trading policies in metropolitan councils with a view to conducting a trial of a similar policy in Middleton Loop.

**MOTION CARRIED 12-1** 

### Reason:

This will provide Council an opportunity to make an informed decision after reviewing metropolitan council policies in this regard.

### DEVELOPMENT SERVICES REPORTS

Item 11.2.2 continued



# POLICING OF SIGNS ON COUNCIL RESERVES

Issued: March 2000

### Objective:

Within the City of Albany there has been a continuous build up of A framed and portable signs within Council road and recreational reserves. Those signs are owned by private citizens and by businesses and they pose a threat to motorists and pedestrians using the reserves. In addition, they detract from the amenity of an area and they become ineffective when the messages on the sign are too complicated or there is a proliferation of signage along a road.

An ad hoc approach has been taken by the City of Albany to policing of unauthorised signs on reserves and the following operational guidelines will be applied and enforced as of the 13th March 2000. Persons (whether they are businesses or residents) placing signs on reserves without the appropriate license also face a potential fine of \$500 if found guilty of an offence under the Sign Local Laws existing within the City of Albany.

### General Principles:

- The use of protruding metal objects (including star pickets and anchoring pins) on sign on a reserve, creating the potential for injury to a pedestrian, will result in the sign being removed from the reserve, notwithstanding that it may comply with other guidelines.
- 2. A sign located on private property which is blown onto a reserve will be treated as a sign on the reserve for the purposes of these guidelines.
- A shopping trolley will be treated as sign for the purposes of these guidelines.
  Persons caught depositing a trolley on a reserve may be subject to the penalty
  provisions of the Litter Act.
- 4. No sign shall obstruct a footpath or be located within 600 mm of the kerb, or where no kerb exists the edge of the road, where the sign is displayed.
- 5. These guidelines do not apply to a sign(s) located on private property. That sign may require a licence pursuant to the City of Albany's Signs Local Laws.
- 6. A person wishing to place a sign on a reserve which does not comply with these guidelines shall apply to Council and have the non complying sign registered.
- Council reserves the right to relocate or remove signs placed in accordance with these guidelines where an officer considers that traffic or public safety may be compromised.
- 8. No balloons, flagging or bunting shall be attached to a sign on a road reserve.

# ORDINARY COUNCIL MEETING MINUTES- 21/09/04 \*\* REFER DISCLAIMER \*\* DEVELOPMENT SERVICES REPORTS

### Item 11.2.2 continued

### Properties For Sale:

All real estate "For Sale" signs are to be located on private property and they must relate to the property for sale. Council does not support signs which encroach upon reserves to increase exposure of the property to potential purchasers, including those located in minor cul-de-sacs.

A maximum of three (3) only "Home Open for Inspection" signs are permitted to be displayed on road reserves 2 hours prior to the published time the home is to be open and for a period of 30 minutes after the published closing time. The signs are to be located in positions which provide guidance to the site and multiple signage at a single road intersection by a real estate company is not permitted.

### Vehicles Used for Advertising:

Vehicles deliberately left on reserves for the purpose of advertising a business or product contravene the Local Law and can be subject to an infringement notice.

Vehicles, boats and household items placed on reserves for the purposes of being offered for sale can also be subject to an infringement notice.

### Special Events:

Signage for all special events shall comprise a maximum of 3 individual signs which can be a combination of banners or temporary signs.

Clubs which run regular meeting programmes (trotting, speedway, etc.) and organisers of annual events should register their programmes with Council and arrange for a fixed location to display upcoming events. Organisers of regular sporting (eg. speedway) and occasional community events (eg. car park sales) may display upcoming events 4 days prior to the event and the signs must be removed within 1 day of the event concluding.

Organisers of "One Off" events (eg. jazz festival) may display the upcoming event 14 days prior to the event and the sign must be removed within 3 days of the event concluding.

### Weekend Activities:

<u>Service Stations</u> may be permitted to place 3 signs no larger than 0.5 sq. m. in area advising that they are open on the day that they are open. The signs are to acknowledge the name of the service station (by brand or name) and its location. Any sign carrying ancillary advertising will be removed.

<u>Churches</u> may place a maximum of 2 signs no greater than 1.0 sq.m. in area upon a reserve 2 hours prior to a Sunday Service and the signs are to be removed within 30 minutes of the service concluding.

# ORDINARY COUNCIL MEETING MINUTES- 21/09/04 \*\* REFER DISCLAIMER \*\* DEVELOPMENT SERVICES REPORTS

### Item 11.2.2 continued

Persons conducting <u>Garage Sales</u> are encouraged to use published signs affixed to solid items (mobile garbage bins, plastic crates, etc.). A maximum of 3 signs are permitted for a single sale site. (Note: where a landowner holds more than 3 garage sales per annum they will be treated as a business and require Council approval.) Failure to remove damaged signs, or the cardboard or paper containers they are attached to, at the conclusion of the garage sale constitutes a littering offence.

Weekend Traders (selling bread, milk, papers, tackle, nursery items etc.), other than those in the Central Business District and Local Shopping Centres, may display one sign no greater than 1.0 sq. m. advising motorists of the name of the business and that the business is open. The sign is to be located in front of the business, it is to be displayed only on Saturday afternoons and Sundays when the business is open and it shall contain no advertising of products sold in the business.

### Rural Activities:

The advertising and selling of commodities produced in rural areas requires Council approval.

### Policing:

Policing of these guidelines will commence on the 13th March 2000 and Council officers will remove offending signs from reserves without referral to the offending party. The Signs will be stored and disposed off after 60 days. Up until the 1st July 2000 a "phasing in" period will apply and offenders can claim their signs upon payment of a storage fee of \$15 per sign. No offending signs will be returned after the close of the "phase in" period.

### Contact Information:

All inquiries should directed to the City of Albany, P.O. Box 484, ALBANY. 6331. Telephone 9841 9333 Facsimile 9841 9222.

### DEVELOPMENT SERVICES REPORTS

### 11.3 DEVELOPMENT POLICY

### 11.3.1 Initiate Scheme Amendment - Lots 100, 102 & 103 Down Road, Drome

File/Ward : A171237A (West Ward)

Proposal/Issue : Initiate Scheme Amendment to rezone

Lots 100, 102 & 103 Down Road from

'Rural' to 'General Industry'

Subject Land/Locality : Lots 100, 102 & 103 Down Road, Drome

**Proponent** : Landvision

Owners : LandCorp and APEC

**Reporting Officer(s)**: Planning Officer – Policy (R Hindley)

**Disclosure of Interest** : Nil

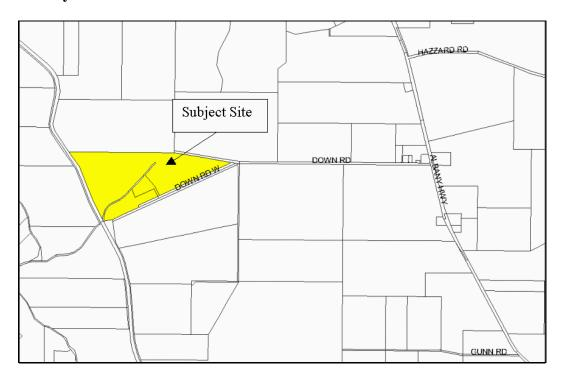
**Previous Reference** : OCM18/11/2003 – Item 11.3.4

**Summary Recommendation**: Initiate Amendment subject to

modification.

**Bulletin Attachment** : Nil

Locality Plan :



### DEVELOPMENT SERVICES REPORTS

### Item 11.3.1 continued

### **BACKGROUND**

1. At its meeting of the 18<sup>th</sup> November 2003 Council resolved:

"THAT Council, advise the applicant that it is prepared to support the request for an Amendment to Town Planning Scheme No. 3 to rezone Lots 100, 102 & 103 Down Road, Drome from 'Rural' to 'Special Use' subject to the Scheme Amendment addressing the following to the satisfaction of Council:

- *i)* detailed Land Capability Assessment;
- *detail of any potential pollutants as a result of the proposed activities;*
- iii) details as to how any potential off site impacts will be managed with particular reference to Marbellup Creek;
- iv) details of infrastructure and servicing requirements and how they are proposed to be provided;
- v) preparation of a development guide plan; and
- vi) protection of remnant vegetation."
- 2. The amendment documents have been prepared after consultation with the City, Department of Environment and the Department of Planning and Infrastructure.
- 3. The amendment seeks to rezone the site to 'Special Use' to facilitate the development of a range of timber related industries. The proposed uses include a 72 MW biomass energy plant, engineered strand lumber plant and a fixed woodchip mill.
- 4. A copy of the amendment documents will be tabled at the meeting.

### STATUTORY REQUIREMENTS

- 5. Council's resolution under the Town Planning & Development Act 1928 and the Town Planning Regulations 1967 is required to amend the Scheme.
- 6. An amendment to a Town Planning Scheme adopted by resolution of a local government is to be referred to the Environmental Protection Authority (EPA) for assessment.
- 7. Advertising of an amendment for public inspection is for a period of 42 days and is not to commence until the EPA has determined that the amendment is environmentally acceptable.
- 8. A resolution to amend a Town Planning Scheme should not be construed to mean that final approval will be granted to that amendment.

### DEVELOPMENT SERVICES REPORTS

### Item 11.3.1 continued

### POLICY IMPLICATIONS

- 9. There are various policies and strategies that have relevance to this proposal. They include:
  - The State Planning Strategy;
  - Statement of Planning Policy No. 1 State Planning Framework Policy (Variation No. 1) (SPP 1);
  - The Albany Regional Strategy (1994); and
  - The Local Rural Strategy (1996).
- 10. The purpose of SPP 1 is to bring together existing State and regional policies that apply to land use and development in Western Australia. Local government is to have regard for Statements of Planning Policy when preparing a Town Planning Scheme or Town Planning Scheme Amendment.
- 11. The subject site is located within Torbay Precinct 9 of the City's Local Rural Strategy. The policy statement for this precinct states that land use proposal are to be determined in accordance with the general policies.
- 12. The Local Rural Strategy seeks to encourage and facilitate development, which is sympathetic to community and environmental considerations, but also does not impact upon surrounding rural pursuits.

### FINANCIAL IMPLICATIONS

13. There are no financial implications relating to this item.

### STRATEGIC IMPLICATIONS

14. There are no strategic implications relating to this item.

### **COMMENT/DISCUSSION**

- 15. Council's earlier resolution required the amendment documents to detail the potential impact of the proposed development. To this end the proponent prepared an environmental scoping report, which was referred to the EPA. The EPA has assessed the document as being adequate to address the issues that need to be investigated. More detailed environmental analysis will occur in accordance with EPA requirements once the amendment has been initiated.
- 16. The applicant has prepared a land capability assessment that demonstrates that, subject to suitable management techniques, the site can support the proposed uses.
- 17. A Development Guide Plan has been prepared showing how the proposed uses will be distributed on the site.
- 18. A large portion of the site is being excluded from development, which results in the retention of the majority of remnant vegetation. A 100m setback line from the watercourse is also shown on the plan.

### DEVELOPMENT SERVICES REPORTS

### Item 11.3.1 continued

- 19. Further studies are proposed to be undertaken following the initiation of this amendment. These studies include:
  - Environmental Management Plan;
  - Transport Option Study;
  - Comment on Site Evaluation; and
  - Consultation Programme.
- 20. Discussions were being held with the EPA at the time of this item's preparation, which means that modifications may be required to the amendment prior to it being initiated. Given the work done to date, it is considered appropriate that Council resolve to initiate the amendment subject to documents being modified to the satisfaction of the Executive Director Development Services; failure to take that step would cause further delays in the announcement of these important projects to the District.

### RECOMMENDATION

THAT, subject to modifications being made to the satisfaction of the Executive Director Development Services, Council in pursuance of Section 7 of the Town Planning and Development Act 1928 (as amended) resolves to amend the City of Albany's Town Planning Scheme No. 3 by:

i) removing Lots 100, 102 & 103 Down Road, Drome from 'Rural' zone;

.....

- ii) including Lots 100, 102 & 103 Down Road, Drome within the 'Special Use Zone No. 17' zone; and
- iii) amending the Scheme Maps accordingly.

Voting Requirement Simple Majority

MOVED COUNCILLOR EMERY SECONDED COUNCILLOR WOLFE

THAT, subject to modifications being made to the satisfaction of the Executive Director Development Services, Council in pursuance of Section 7 of the Town Planning and Development Act 1928 (as amended) resolves to amend the City of Albany's Town Planning Scheme No. 3 by:

- i) removing Lots 100, 102 & 103 Down Road, Drome from 'Rural' zone;
- ii) including Lots 100, 102 & 103 Down Road, Drome within the 'Special Use Zone No. 17' zone; and
- i) amending the Scheme Maps accordingly.

**MOTION CARRIED 11-2** 

### DEVELOPMENT SERVICES REPORTS

### 11.3.2 Final Approval on Amendment – Lot 302, Loc 21 Nanarup Rd, Lower Kalgan

File/Ward : A3650A (Kalgan Ward)

Proposal/Issue : Grant Final Approval to Amendment to

rezone Lot 10, Location 21 Nanarup Rd, Lower Kalgan from 'Rural' and 'Special

Site' to 'Rural' and 'Special Site'

Subject Land/Locality : Lot 302, Location 21 Nanarup Rd, Lower

Kalgan

**Proponent** : Ayton Taylor Burrell

Owner : JB & JL Keays

**Reporting Officer(s)**: Planning Officer – Policy (R Hindley)

**Disclosure of Interest** : Nil

**Previous Reference** : OCM 16/09/2003 – Item 11.3.3

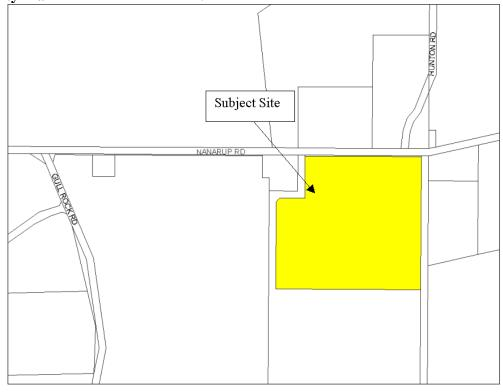
OCM 20/04/2003 - Item 11.3.5

Summary Recommendation : Grant Final Approval Subject to

Modifications

**Bulletin Attachment**: Submissions

Locality Plan :



### DEVELOPMENT SERVICES REPORTS

### Item 11.3.2 continued

### **BACKGROUND**

1. At its meeting of the 20<sup>th</sup> April 2003 Council resolved:

'THAT Council in pursuance of Section 7 of the Town Planning and Development Act 1928 (as amended) resolves to amend the City of Albany's Town Planning Scheme No. 3 by:

- i) rezoning Lot 302, Location 21 Nanarup Rd, Lower Kalgan from 'Rural' and 'Special Site (Holiday Accommodation)' to 'Rural' and 'Special Site (Caravan Park and Holiday Accommodation)';
- ii) modifying the provision for the Special site zone to allow development in accordance with a development guide plan; and
- iii) amending the Scheme Maps accordingly.'
- 2. The amendment was assessed by the Environmental Protection Authority (EPA) as "Scheme Not Assessed (advice given)" and was advertised for public inspection until 5th August 2004.
- 3. At the close of the advertising period 5 submissions had been received (refer to the Elected Members' Report/Information Bulletin for a copy of each submission).
- 4. The amendment proposes to:
  - Permit the development of up to 74 caravan/camping sites and associated facilities; and
  - Modify the special site provisions to permit development in accordance with a subdivision guide plan.
- 5. A copy of the amendment documents was included in Council's April's agenda and is available on request.

### STATUTORY REQUIREMENTS

6. Section 7 of the Town Planning and Development Act provides the mechanism for a town planning scheme to be amended. Council must resolve to initiate a scheme amendment and then place the amending documents on public display. Any comments received must be considered by Council and a recommendation made to the Minister for Planning and Infrastructure on the course of action Council wishes to pursue (this is where this application currently sits in the process). Council can seek to progress the amendment without change, it can modify the amending documents to reflect the submissions received or it can recommend that the rezoning not proceed.

### DEVELOPMENT SERVICES REPORTS

### Item 11.3.2 continued

7. If Council resolves to decline to proceed with the rezoning or to grant final approval to the amendment, with or without modifications, the documents are then referred to the Minister for Planning and Infrastructure. The Minister can accept Council's recommendation or she can require her own modifications to the documents prior to them being gazetted and coming into force. The Minister can also decline to withdraw from the rezoning if she considers Council's decision is not consistent with orderly planning.

### **POLICY IMPLICATIONS**

- 8. There are various policies and strategies that have relevance to this proposal. They include:
  - The State Planning Strategy
  - The Western Australian Planning Commission Statement of Planning Policy No. 1 (SPP 1)
  - The Albany Regional Strategy (1994)
  - The Local Rural Strategy (1996)
- 9. The purpose of SPP 1 is to bring together existing State and regional policies that apply to land use and development in Western Australia. Local government is to have regard for Statements of Planning Policy when preparing a Town Planning Scheme or Town Planning Scheme Amendment.
- 10. The subject site is located within Oyster Harbour Precinct 15 of the City's Local Rural Strategy. The policy statement for this precinct states that land use proposal are to be determined in accordance with the general policies.
- 11. The Local Rural Strategy seeks to encourage and facilitate development, which is sympathetic to community and environmental considerations, but also does not impact upon surrounding rural pursuits.

### FINANCIAL IMPLICATIONS

12. There are no financial implications relating to this item.

### STRATEGIC IMPLICATIONS

13. There are no strategic implications relating to this item. The proposed use is an extension to an existing use and it is not considered that a precedent would be formed in this instance.

### **COMMENT/DISCUSSION**

14. The EPA advised that the centralised alternative wastewater treatment unit is a prescribed premise under Category 85, Schedule 1 of the Environmental Protection Regulations 1987 and will therefore require a works approval prior to construction and registration on completion.

### DEVELOPMENT SERVICES REPORTS

### Item 11.3.2 continued

- 15. The Albany office of the Department of Environment has raised a series of concerns over the sites ability to cater for an onsite effluent disposal system. Initial site testing showed that there was adequate separation between the effluent disposal system and the water table.
- 16. Concern has been raised regarding the potential for stormwater to recharge groundwater in the vicinity of the effluent disposal system thereby reducing its effectiveness.
- 17. Concern was raised over the potential volume of clearing that is proposed for the site. Discussions with the Albany office of the Department of Environment identified that unless clearing is required under the Bush Fires Act it will require a permit.
- 18. Concern has been raised over the lack of controls previously placed on the site. This amendment will insert specific controls into the Scheme, which can be enforced as conditions on a development approval.
- 19. A Schedule of Submissions has been prepared and attached in which staff have prepared a draft comment and recommendation for Council's consideration.

### RECOMMENDATION

### THAT:

- i) Council grant final approval to Amendment 234 to the City of Albany Town Planning Scheme No. 3 to Rezone Lot 302, Location 21 Nanarup Rd, Lower Kalgan from 'Rural' and 'Special Site (Holiday Accommodation)' to 'Rural' and 'Special Site (Caravan Park and Holiday Accommodation)' subject to the following modification;
  - a) a development control being included to ensure separation between stormwater and the wastewater disposal area.
- ii) the Schedule of Submissions be received, the comments on individual submissions be tabled and the recommendations contained therein be either Noted, Upheld or Dismissed as detailed; and
- the amending documents be appropriately signed in accordance with Section 7 of the Town Planning and Development Act and then forwarded to the Minister for Planning and Infrastructure for execution and gazettal.

Voting Requirem	ent Simple Requirement
 	• • • • • • • • • • • • • • • • • • • •

# ORDINARY COUNCIL MEETING MINUTES- 21/09/04 \*\* REFER DISCLAIMER \*\* DEVELOPMENT SERVICES REPORTS

### Item 11.3.2 continued

# MOVED COUNCILLOR WELLINGTON SECONDED COUNCILLOR JAMIESON

### THAT:

- i) Council grant final approval to Amendment 234 to the City of Albany Town Planning Scheme No. 3 to Rezone Lot 302, Location 21 Nanarup Rd, Lower Kalgan from 'Rural' and 'Special Site (Holiday Accommodation)' to 'Rural' and 'Special Site (Caravan Park and Holiday Accommodation)' subject to the following modification;
  - a) a development control being included to ensure separation between stormwater and the wastewater disposal area.
- ii) the Schedule of Submissions be received, the comments on individual submissions be tabled and the recommendations contained therein be either Noted, Upheld or Dismissed as detailed; and
- iii) the amending documents be appropriately signed in accordance with Section 7 of the Town Planning and Development Act and then forwarded to the Minister for Planning and Infrastructure for execution and gazettal.

**MOTION CARRIED 12-1** 

## ORDINARY COUNCIL MEETING MINUTES-21/09/04 \*\* REFER DISCLAIMER \*\* DEVELOPMENT SERVICES REPORTS

### Item 11.3.2 continued

# Town Planning & Development Act 1928 (As Amended) TPS3 Proposed Amendment No. 234 Schedule of Submissions

Recommended Decision	NOTED	NOTED	NOTED	DISMISS  NOTED  UPHOLD  DISMISS
Comment	Noted	Noted	Noted	a) There is in excess of 100m horizontal separation between the effluent disposal system and the highest known level of a waterbody; b) Department of Health guidelines stipulate a 0.5m vertical separation which is achieved in this instance; c) Noted d) Drainage will need to be managed to ensure it does not impact on the wastewater disposal site. e) Provisions for the special site requires all stormwater to be maintained on site. f) Clearing under the Bush Fires Act
Submission	No objections to the proposal, however discussions will need to be held regarding the provision of water services.	al	Supports the proposal	<ul> <li>a) Requires the effluent disposal system to have a horizontal separation of 50m to the highest known level of a waterbody;</li> <li>b) Requires the effluent disposal system to have a 0.9m vertical separation from highest known groundwater level or bedrock;</li> <li>c) The centralised alternative wastewater treatment unit is a prescribed premise under category 85, Schedule 1 of the Environmental Protections Regulations 1987 and will require a works approval prior to construction and registration on completion.</li> <li>d) Concerned over conflict between stormwater and the wastewater disposal site.</li> <li>e) Stormwater drainage needs to be managed and discharge into natural drainage systems prior to treatment is unacceptable;</li> <li>f) Area proposed for fuel reduction is remnant</li> </ul>
Submission Ratepayer/Resident or No.	Water Corporation PO Box 915 ALBANY WA 6330	Western Power Post Office PICTON WA 6229	Erujin Pty Ltd PO Box 210 BOYUP BROOK WA 6244	Department of Environment PO Box 525 ALBANY WA 6330
Submission No.	-1	2.	3.	4.

### DEVELOPMENT SERVICES REPORTS

### Item 11.3.2 continued

	Submission Ratepayer/Resident or No. Agency	Submission	Comment	Recommended Decision	
			will require a permit.		
o.ac	A & G Riches	a) Concerned over the size and number of caravan	a) Not a valid planning	DISMISS	
65-3	RMB 8601 Nanarup Rd	parks in the vicinity.	consideration.		
i Citario Ci	KALGAN WA 6330	b) Concerned over previous efforts at revegetating	b) Revegetation is shown an the	NOTED	
7.		the site.	guide plan and will to undertaken a condition of consent	17. (100 posterior)	
		c) Concerned over increased bushfire risk due to	c) A Bush Fire management plan has	NOTED	
		large numbers of people near bush on the site.	been prepared.		
		wastewater disposal area will	d) Refer to submission 4c).	NOTED	
		not be sufficient.			
		e) Concerned over the lack of screening impacting	e) Adjacent property is zoned 'Rural'	NOTED	
		on property values of neighbouring properties	and revegetation is shown on the		
		classed as 'rural retreats'.	development guide plan.		
		ites suitability for the	f) The amendment report outlines	DISMISS	
		proposed development.	management regimes and places		
		Company of the Compan	requirements on the development.		
		g) Concerned that the development will not	g) All requirements for the	DISMISS	
_		comply with all relevant standards when	development can be enforced as		
		developed.	part of the planning consent		
			process.		

# ORDINARY COUNCIL MEETING MINUTES- 21/09/04 \*\* REFER DISCLAIMER \*\* DEVELOPMENT SERVICES REPORTS

### 11.4 RESERVES PLANNING

Nil.

### ORDINARY COUNCIL MEETING MINUTES-21/09/04

### \*\* REFER DISCLAIMER \*\*

### DEVELOPMENT SERVICES REPORTS

### 11.5 DEVELOPMENT SERVICE COMMITTEES

### 11.5.1 Bushfire Management Committee Minutes – 1 September 2004

File/Ward : MAN 089 (All Wards)

**Proposal/Issue** : Committee items for Council consideration

**Reporting Officer(s)** : Executive Director Development Services

(R Fenn)

**Summary Recommendation**: That the minutes of the Bushfire

Management Committee held on 1

September 2004 be adopted.

### RECOMMENDATION

THAT the minutes of the Bushfire Management Committee held on 1 September 2004 be received (copy of minutes are in the Elected Members' Report/Information Bulletin) and the following motions be adopted:-

### Item 9.1

THAT Council endorses Mr Kevin Martin as Senior Fire control Officer- South West.

### Item 9.2

THAT Council endorse the appointment of City of Albany Bush Fire Control officers and Deputy Bush Fire Control Officers for the 2004/05 fire season, as per the appended list.

### Item 9.3

### That Council:

i) endorse the appointment of the following Brigade Officers from adjoining local governments as Bush Fire Control officers within the City of Albany:

Shire of Plantagenet:

Warren Forbes (Narrikup VBFB) John Russell (Porongurup VBFB)

Shire of Gnowangerup:

Colin King (Borden VBFB) Graham Moir (Borden VBFB)

Shire of Jerramungup:

Anthony Thomas (Boxwood VBFB); and

Shire of Denmark:

Chris Hoare (Denmark East VBFB)

ii) note the submission of the following City of Albany Brigade Officers as Bush Fire Control Officers in adjoining local governments:

Shire of Plantagenet:

John Hood (Kojaneerup VBFB)
Terry Bradshaw (Kojaneerup VBFB)
Tom Collins (Napier VBFB)
Lance Flett (Redmond VBFB)

### DEVELOPMENT SERVICES REPORTS

### Item 11.5.1 continued

Lance Flett (Redmond VBFB) Chris Norton (Highway VBFB)

Shire of Denmark:

Kevin Martin (Youngs VBFB)

Shire of Gnowangerup:

Peter Moir (Gnowellen VBFB)

Shire of Jerramungup:

Peter Moir (Gnowellen VBFB) Chris Gilmour (Wellstead VBFB)

### Item 9.4

THAT Council endorses the granting of optional perimeter firebreaks until 30 June 2005 as follows:

- i) Gnowellen, Wellstead, Kojaneerup, Greenrange, and South Stirlings brigade areas subject to the following conditions:
  - a) vacant land/absentee landowners must have firebreaks unless:
    - they reside within the above brigade districts of the City of Albany, or
    - they reside within the above brigade districts of the City of Albany, or
    - an employee resides on the property.
  - b) the above conditions may be varied upon application through the appropriate FCO. (eg appropriate hazard reduction in place of firebreaks for vacant land/absentee landowners)
  - c) removal of fire hazards surrounding buildings to an acceptable level etc, is still required when the option of installing perimeter firebreaks is utilised.
- ii) Manypeaks brigade area subject to the following conditions:
  - a) the landowner/manager resides in the Manypeaks Brigade area.
  - b) the landowner/manager has a dedicated fire-fighting appliance located within the Manypeaks brigade area, with a water capacity of not less than 400 litres.
- iii) Napier Brigade area subject to the following conditions:
  - a) optional perimeter firebreaks will only be granted for properties in excess of ten (10) hectares if:
  - b) the owner resides in the Napier Brigade area or within five (5) kilometres of the property.
  - c) the owner has a serviceable fire fighting unit, available at all times, which is comprised of a minimum of a 600 litre water tank and a 5hp motorised fire pump. The fire unit must also have at least 15 metres of 19mm fire hose, a reel fitted with the suitable fire nozzles and all equipment must be mounted on a vehicle, trailer or skid mounted unit.
  - d) Fire Control Officer must be notified in writing by those intending to have optional perimeter firebreaks no later than 23rd November 2003.
- iv) Kalgan Brigade area subject to the following conditions:
  - Owners and/or occupiers of land in the Kalgan brigade area have the option of installing perimeter firebreaks on their land for a period expiring on 30<sup>th</sup> June 2004 subject to:
  - a) parkland clearing around buildings and fuel dumps to a minimum distance of 20 metres.

### ORDINARY COUNCIL MEETING MINUTES- 21/09/04

### \*\* REFER DISCLAIMER \*\*

### DEVELOPMENT SERVICES REPORTS

### Item 11.5.1 continued

- b) access to all buildings being at least 4 metres wide and with a vertical clearance of 4 metres
- c) the above conditions may be varied upon application through the appropriate Fire Control Officer.
- v) That the City of Albany staff contact all brigades with optional perimeter firebreaks with the intention of submitting, no later than the February meeting of the Bushfire advisory Committee, a common set of standards for optional perimeter Firebreaks.

### Item 9.5

THAT the composition of the investigating committee be:

Charlie Butcher Chief Bush Fire Control Officer

Robert Fenn Executive Director Development Services

Steve Gray Administration Officer (Bushfire)

John Hood Deputy Chief Bush Fire Control Officer (North East)
Ken Johnson Deputy Chief Bush Fire Control Officer (South West)

Chris Gilmour Senior Fire Control Officer (North East)
Kevin Martin Senior Fire Control Officer (South West)

Brian Lester Manypeaks VBFB
Richard Metcalf FCO Manypeaks VBFB
Peter Moir FCO Gnowellen VBFB
Alan Hawley DFCO King River VBFB
Andrew Marshall FCO Torbay VBFB

Gerry Gregson DFCO Bornholm VBFB

Tony Ball Kalgan VBFB

and the initial meeting be set to refine the committees terms of reference and to commence discussions on senior officers roles and qualifications.

Voting Requirement Simple Majority

.....

### MOVED COUNCILLOR WOLFE SECONDED COUNCILLOR JAMIESON

THAT the minutes of the Bushfire Management Committee held on 1 September 2004 be received (copy of minutes are in the Elected Members' Report/Information Bulletin) and the following motions be adopted:-

### **Item 9.1**

THAT Council endorses Mr Kevin Martin as Senior Fire control Officer- South West.

### **Item 9.2**

THAT Council endorse the appointment of City of Albany Bush Fire Control officers and Deputy Bush Fire Control Officers for the 2004/05 fire season, as per the appended list.

### DEVELOPMENT SERVICES REPORTS

### Item 11.5.1 continued

### **Item 9.3**

### **That Council:**

i) endorse the appointment of the following Brigade Officers from adjoining local governments as Bush Fire Control officers within the City of Albany:

**Shire of Plantagenet:** 

Warren Forbes (Narrikup VBFB)
John Russell (Porongurup VBFB)

**Shire of Gnowangerup:** 

Colin King (Borden VBFB)
Graham Moir (Borden VBFB)

Shire of Jerramungup:

Anthony Thomas (Boxwood VBFB); and

**Shire of Denmark:** 

Chris Hoare (Denmark East VBFB)

ii) note the submission of the following City of Albany Brigade Officers as Bush Fire Control Officers in adjoining local governments:

**Shire of Plantagenet:** 

John Hood (Kojaneerup VBFB)
Terry Bradshaw (Kojaneerup VBFB)
Tom Collins (Napier VBFB)
Lance Flett (Redmond VBFB)
Lance Flett (Redmond VBFB)
Chris Norton (Highway VBFB)

**Shire of Denmark:** 

**Kevin Martin** (Youngs VBFB)

**Shire of Gnowangerup:** 

Peter Moir (Gnowellen VBFB)

Shire of Jerramungup:

Peter Moir (Gnowellen VBFB) Chris Gilmour (Wellstead VBFB)

### **Item 9.4**

THAT Council endorses the granting of optional perimeter firebreaks until 30 June 2005 as follows:

- i) Gnowellen, Wellstead, Kojaneerup, Greenrange, and South Stirlings brigade areas subject to the following conditions:
  - a) vacant land/absentee landowners must have firebreaks unless:
    - they reside within the above brigade districts of the City of Albany, or
    - they reside within the above brigade districts of the City of Albany, or
    - an employee resides on the property.
  - b) the above conditions may be varied upon application through the appropriate FCO. (eg appropriate hazard reduction in place of firebreaks for vacant land/absentee landowners)

### DEVELOPMENT SERVICES REPORTS

### Item 11.5.1 continued

- c) removal of fire hazards surrounding buildings to an acceptable level etc, is still required when the option of installing perimeter firebreaks is utilised.
  - ii) Manypeaks brigade area subject to the following conditions:
    - a) the landowner/manager resides in the Manypeaks Brigade area.
    - b) the landowner/manager has a dedicated fire-fighting appliance located within the Manypeaks brigade area, with a water capacity of not less than 400 litres.
- iii) Napier Brigade area subject to the following conditions:
  - a) optional perimeter firebreaks will only be granted for properties in excess of ten (10) hectares if:
  - b) the owner resides in the Napier Brigade area or within five (5) kilometres of the property.
  - the owner has a serviceable fire fighting unit, available at all times, which is comprised of a minimum of a 600 litre water tank and a 5hp motorised fire pump. The fire unit must also have at least 15 metres of 19mm fire hose, a reel fitted with the suitable fire nozzles and all equipment must be mounted on a vehicle, trailer or skid mounted unit.
    - c) Fire Control Officer must be notified in writing by those intending to have optional perimeter firebreaks no later than 23rd November 2004.
- iv) Kalgan Brigade area subject to the following conditions:

Owners and/or occupiers of land in the Kalgan brigade area have the option of installing perimeter firebreaks on their land for a period expiring on 30<sup>th</sup> June 2004 subject to:

- a) parkland clearing around buildings and fuel dumps to a minimum distance of 20 metres.
- b) access to all buildings being at least 4 metres wide and with a vertical clearance of 4 metres
- c) the above conditions may be varied upon application through the appropriate Fire Control Officer.
- v) That the City of Albany staff contact all brigades with optional perimeter firebreaks with the intention of submitting, no later than the February meeting of the Bushfire advisory Committee, a common set of standards for optional perimeter Firebreaks.

### **Item 9.5**

East)

THAT the composition of the investigating committee be:

Charlie Butcher	Chief Bush Fire Control Officer
Robert Fenn	<b>Executive Director Development Services</b>
Steve Gray	Administration Officer (Bushfire)
John Hood	Deputy Chief Bush Fire Control Officer (North

### DEVELOPMENT SERVICES REPORTS

### Item 11.5.1 continued

Ken Johnson	Deputy Ch	ief Bush Fire	Control Officer	(South
-------------	-----------	---------------	-----------------	--------

West)

Chris Gilmour Senior Fire Control Officer (North East)
Kevin Martin Senior Fire Control Officer (South West)

Brian Lester Manypeaks VBFB
Richard Metcalf FCO Manypeaks VBFB
Peter Moir FCO Gnowellen VBFB
Alan Hawley DFCO King River VBFB

Andrew Marshall FCO Torbay VBFB
Gerry Gregson DFCO Bornholm VBFB

Tony Ball Kalgan VBFB

and the initial meeting be set to refine the committees terms of reference and to commence discussions on senior officers roles and qualifications.

**MOTION CARRIED** 

13-0

Please note typographical error in section Item 9.4, iii) d) '2003' has been corrected in the recommendation to be '2004'.

### DEVELOPMENT SERVICES REPORTS

### 11.5.2 Albany Streetscape Advisory Committee Minutes – 2<sup>nd</sup> September 2004

File/Ward : MAN 161 (All Wards)

**Proposal/Issue** : Committee Items for Council Consideration

**Reporting Officer(s)** : Executive Director Development Services

(R Fenn)

**Summary Recommendation**: That the Minutes of the Albany Streetscape

Advisory Committee held on the 2<sup>nd</sup> September

2004 be adopted.

### RECOMMENDATION

THAT the minutes of the Albany Streetscape Advisory Committee held on 2<sup>nd</sup> September 2004 be received (copy of minutes are in the Elected Members' Report/ Information Bulletin) and the following motion adopted:-

### Item 5

THAT Council clarify the role, function and terms of reference for the Albany Streetscape Advisory Committee.

Voting Requirement Simple Majority

.....

### MOVED COUNCILLOR WATERMAN SECONDED COUNCILLOR WELLINGTON

THAT the minutes of the Albany Streetscape Advisory Committee held on 2<sup>nd</sup> September 2004 be received (copy of minutes are in the Elected Members' Report/Information Bulletin) and the following motion adopted:-

### Item 5

THAT Council clarify the role, function and terms of reference for the Albany Streetscape Advisory Committee.

**MOTION CARRIED 13-0** 

# Corporate & Community Services

**REPORTS** 

#### **CORPORATE & COMMUNITY SERVICES REPORTS**

### -REPORTS-

#### 12.1 FINANCE

#### 12.1.1 List of Accounts for Payment – City of Albany

File/Ward : FIN 040 (All Wards)

**Proposal/Issue** : N/A

**Subject Land/Locality** : N/A

**Proponent** : N/A

Owner : N/A

**Reporting Officer(s)** : Manager of Finance (S Goodman)

**Disclosure of Interest** : Nil.

**Previous Reference** : N/A

**Summary Recommendation**: Approve accounts for payment

**Bulletin Attachment** : Summary of Accounts

**Locality Plan** : N/A

#### **COMMENT/DISCUSSION**

1. The list of accounts for payment for the City of Albany is included in the Councillor Report/Information Bulletin and contains the following:-

Municipal Fund

TOTAL	_	\$2,573,693.27
Payroll	totalling	663,109.70
Electronic Fund Transfer	totalling	1,707,666.65
Cheques	totalling	202,917.92

Cancelled Cheques - 19573

2. As at 1<sup>st</sup> September 2004, the total outstanding creditors, stands at \$1,515,227.30.

#### **CORPORATE & COMMUNITY SERVICES REPORTS**

Item 12.1.1 continued.

#### RECOMMENDATION

THAT the following City of Albany accounts be passed for payment: 
Municipal Fund totalling \$2,573,693.27

Total \$2,573,693.27

.....

Voting Requirement Simple Majority

MOVED COUNCILLOR EVANS SECONDED COUNCILLOR WELLINGTON

THAT the following City of Albany accounts be passed for payment: Municipal Fund totalling \$2,573,693.27

Total \$2,573,693.27

#### CORPORATE & COMMUNITY SERVICES REPORTS

#### 12.2 ADMINISTRATION

# 12.2.1 Variation to Lease Agreement – Modification to Building Envelope - Lease 6 Baxteri Road, Cheyne Beach

File/Ward : A63751 (Hassell Ward)

Proposal/Issue : Variation to lease to accommodate construction

outside building envelope.

Subject Land/Locality : Reserve 878, Lease 6 Baxteri Road, Cheynes

Beach.

**Proponent** : J & S Gibbons

Owner : Crown (management order with City & leased

to Gibbons)

**Reporting Officer(s)**: Executive Director Development Services

(R Fenn)

**Disclosure of Interest** : Nil

Previous Reference : OCM 17/08/04 - Item 11.1.1

**Summary Recommendation**: Refuse to vary the lease documents.

**Bulletin Attachment** : Nil

**Locality Plan** : Nil.

#### **BACKGROUND**

1. At the August Council meeting, a report was submitted to Council dealing with the town planning merits of constructing an addition to the outbuilding located on lease 6 Baxteri Road, Cheyne Beach. It was resolved "THAT Council lay this item on the table until staff provide a report to Councillors on the legal, planning and potential future subdivision ramifications of a decision by Council not to uphold the leasehold covenant in respect of Lease 6 Baxteri Road, Cheynes Beach."

2. Councillors received a briefing on the 31<sup>st</sup> August 2004.

#### CORPORATE & COMMUNITY SERVICES REPORTS

Item 12.2.1 continued.

#### STATUTORY REQUIREMENTS

- 3. The Management Order for Reserve 848 has been issued to the City of Albany for the purpose of "Recreation, Camping and Holiday Accommodation" and with power to sub-lease part or all of the Reserve for a period not exceeding 21 years. Lease 6 was originally assigned to IR & LD Phippard in 1992. In 2004, via a transfer of lease agreement and Ministerial support, the original lease has been reassigned to J & S Gibbons.
- 4. The annexure to the lease agreement (the plan showing the building envelope) was altered in 1995, following the decision of the former Albany Shire Council to allow the construction of a verandah onto front and side of the constructed dwelling, outside the building envelope. The more detailed terms of the lease were not altered as a result of the 1995 Council decision or the subsequent reassignment.
- 5. The operative part of the lease agreement (in summary form) provides that;
  - The City will lease the described land for 21 years upon the terms and conditions contained in the lease document.
  - The lessees will undertake to meet their financial responsibilities to the lessor, to only use the premises on a temporary basis, to comply with and obey the provisions of all lawful and valid regulations, keep the leased area and buildings thereon in good condition, to maintain adequate insurance cover, to construct all buildings inside the defined building envelope annexed to the lease agreement and to not keep animals on the lease area.
- 6. The lease document further provides that the lessee shall construct a dwelling for holiday accommodation purposes on the leased area within two years of the date that the lease was entered into, to remove any buildings from the leased area upon the expiration of the lease and that there is no guarantee that a fresh lease will be obtained upon the expiration of the lease.
- 7. Under the City's Town Planning Scheme the lease is located on land zoned "Special Site Holiday Accommodation" where the only land use permitted is Holiday Accommodation.

#### **POLICY IMPLICATIONS**

8. At sections 2(u)(i) and 5(1)(ii) of the lease document it is stated that "the development shall be located within the building envelope shown on the plan annexed hereto and marked "A" or such other building envelope as the Lessor in its absolute discretion may prescribe". There is description in the lease on how that prescription should occur.

#### CORPORATE & COMMUNITY SERVICES REPORTS

#### Item 12.2.1 continued.

9. In 1995, the former Shire Council amended the building envelope (reflected as a notation on the amended lease documents) by passing the following resolution;

"That in accordance with the lease agreement, approval be granted to IR and LD Phippard for the construction of a verandah on the existing dwelling subject to the issue of planning scheme consent, subject to conditions as determined by the Director Development Services, and a building licence."

#### FINANCIAL IMPLICATIONS

10. There are no financial implications relating to this item.

#### STRATEGIC IMPLICATIONS

11. In September 2001, Council resolved:

"to advocate with the State Government for the preparation of a detailed structure plan over Reserve 878, being Location 7442 Cheyne Road, Cheyne Beach which would provide;

- A subdivisional layout over existing holiday home sites at Cheyne Beach and allow for the future subdivision and freehold titling of those holiday homes.
- An expansion of the number of holiday home sites at Cheyne Beach available for development.
- A review of the existing sites capable of being leased to commercial fishermen for development of housing and fishing infrastructure to determine the suitability of utilising that land for that purpose in the long term.
- An improvement in the quality of services and infrastructure available to the settlement in the long term.
- Improved recreational and tourism infrastructure within the expanded settlement for the broader community."
- 12. Of the 30 "holiday accommodation" leases at Cheynes Beach it would appear that Lease lot 6 is the only one to have its building envelope adjusted during the term of the lease.

#### **COMMENT/DISCUSSION**

13. The additional research undertaken on this lease, since the August meeting of Council, has highlighted a general non-acceptance by the current and previous lessee of the terms of the lease they signed to assume the private enjoyment of the lease site. Mr and Mrs Gibbons have only recently taken over the lease (June 2004) and it could be strongly argued that they would have been aware of the terms of the lease and they should have resolved those concerns prior to accepting the assignment of the lease.

#### CORPORATE & COMMUNITY SERVICES REPORTS

#### Item 12.2.1 continued.

- 14. Council is the Lessor and must determine in the first instance whether it wishes to relax or modify its lease requirements for this site. Once that decision is made, then the procedural requirements of issuing a planning approval and a building licence can be handled through administrative processes, pursuant to the scheme.
- 15. There appears to be no attempt by any other lessees at Cheynes Beach to want to construct buildings outside the declared envelope on their lease and a strong precedent would be set if this request was to be supported.

#### RECOMMENDATION

#### THAT Council;

- i) advise Mr and Mrs Gibbons that it is not prepared to change the prescribed building envelope, described in sections 2(u)(i) and 5(1)(ii) of the lease document, as they apply to lot number 6 of Reserve 878 Cheyne Beach, to facilitate the construction of shedding outside the defined building envelope declared upon that site; and
- ii) require Mr and Mrs Gibbons to take all reasonable steps to reinstate the natural vegetation that was removed from the balance of the demised premises without the Lessor's consent in writing and contrary to the terms of the lease for the site.

Voting Requirement Simple Majority

# MOVED COUNCILLOR JAMIESON SECONDED COUNCILLOR DEMARTEAU

#### **THAT Council;**

- i) advise Mr and Mrs Gibbons that it is not prepared to change the prescribed building envelope, described in sections 2(u)(i) and 5(1)(ii) of the lease document, as they apply to lot number 6 of Reserve 878 Cheyne Beach, to facilitate the construction of shedding outside the defined building envelope declared upon that site; and
- ii) require Mr and Mrs Gibbons to take all reasonable steps to reinstate the natural vegetation that was removed from the balance of the demised premises without the Lessor's consent in writing and contrary to the terms of the lease for the site.

#### CORPORATE & COMMUNITY SERVICES REPORTS

# 12.2.2 Proposed New Lease for Albany Women's Rest House Association Inc on a Portion of Reserve 19464

File/Ward : PRO 045 (Frederickstown Ward)

**Proposal/Issue** : New Lease

**Subject Land/Locality**: Reserve 19464, Albany Lot 826

**Proponent** : Albany Women's Rest House Association Inc

Owner : Crown Land – Department of Land Administration

(Managed by the City of Albany)

**Reporting Officer(s)** : Corporate Services Officer (N Franich)

**Disclosure of Interest** : Nil

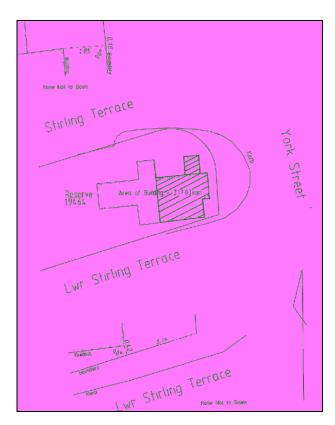
**Previous Reference** : Nil

**Summary Recommendation**: That Council approve the request for a new lease to be

prepared for a 21 year term from 1 January 2005

**Bulletin Attachment** : Nil

Locality Plan :



#### CORPORATE & COMMUNITY SERVICES REPORTS

Item 12.2.2 continued.

#### **BACKGROUND**

- 1. A request has been received from the Albany Women's Rest House Association Inc for Council to consider renewing their lease agreement which is due to expire on 31<sup>st</sup> December 2004. The current lease is for a term of 21 years, which commenced on 1<sup>st</sup> January 1984.
- 2. The Rest House is located on Reserve 19464 at the bottom of York Street and Council currently has a Management Order for the purpose of "Preservation of Historic Buildings" with power to lease for periods up to and including 21 years.

#### STATUTORY REQUIREMENTS

- 3. Section 3.58 of the Local Government Act 1995 "Disposing of Property" requires that Council may issue a lease over a property, however it must first give statewide public notice of its intention to do so and therein invite submissions from interested persons.
- 4. Council is however able to dispose of property by other means, provided that it gives statewide public notice (2 weeks) of the proposed disposition and invite submissions on the proposal.
- 5. Clause 30 of the Local Government (Function and General) Regulations 1996 provides an exemption to Council from the application of Section 3.58 of the Act if the land is being disposed of the a body, whether incorporated or not, the objects of which are of a charitable, benevolent, religious, cultural; educational, recreational, sporting or other like nature.
- 6. The Albany Women's Rest House Association Inc is clearly a benevolent body and therefore the proposed disposition of land is exempt from the provisions of Section 3.58 of the Act.
- 7. Section 18 (1) of the Land Administration Act 1997 requires that "a person must not without the prior approval in writing of the Minister assign, sell, transfer or otherwise deal with interests on crown land". A preliminary approval for this lease has been sought from the Department of Land Administration and the Minister's agreement in principle has been granted.

#### POLICY IMPLICATIONS

8. There are no policy implications relating to this item.

#### CORPORATE & COMMUNITY SERVICES REPORTS

Item 12.2.2 continued.

#### FINANCIAL IMPLICATIONS

- 9. The current rent is fixed at a peppercorn rental of \$2.00 per annum for the term of the lease. Council no longer enters into peppercorn rentals but charges a rental equivalent to the minimum GRV land rate to all not for profit groups. The rental is reviewed annually in accordance with Council's budget and is subject to GST. For the 2004/2005 financial year the Council adopted minimum land rate is \$466.00 per annum plus GST.
- 10. All costs associated with this proposed new lease are to be borne by the applicant including both legal and advertising fees.

#### STRATEGIC IMPLICATIONS

11. This request complies with Council's 'Albany 2020', which in part states as follows:

<u>"Managed healthy land/harbour environment</u> – To manage reserves for environmentally sustainable use, community enjoyment and benefit."

#### COMMENT/DISCUSSION

- 12. The Albany Women's Rest House Association Inc has written to Council asking for a new lease to be prepared for a term of 21 years commencing on 1<sup>st</sup> January 2005.
- 13. The leased building is heritage listed and must be maintained to a standard acceptable to Council and the Heritage Council of Western Australia.
- 14. The Rest House is utilised by the Citizens Advise Bureau who give free advice to the community on a variety of issues.
- 15. The building also contains public toilet facilities that the City of Albany maintains. The City of Albany has been maintaining this heritage listed building in the past and it is proposed to continue this into the future.

#### RECOMMENDATION

#### THAT;

i) subject to approval from the Minister for Lands; Council agree to the request from the Albany Women's Rest House Association Inc for a new lease to be prepared for a period of 21 years, from 1 January 2005 until 31 December 2025 on a portion of Reserve 19464 Lot 826;

#### CORPORATE & COMMUNITY SERVICES REPORTS

#### Item 12.2.2 continued.

- the rental be set at \$466.00 per annum, subject to GST, in accordance with Council's 2004/2005 minimum land rate figure, with rent reviews being carried out annually based on the minimum land rate set by Council's budget;
- the lease be prepared in accordance with Council's standard leasing terms and conditions, with all maintenance and repairs continuing to be carried out by the City of Albany in accordance with the Heritage Council of Western Australia requirements;
- iv) the Council agree to the City of Albany continuing to insure the premises on a cost recovery basis, with the Rest House continuing to insure their own building contents and public liability;
- v) all fees associated with this lease be payable by the Albany Women's Rest House Association Inc; and
- vi) the Common Seal of the City of Albany be affixed to the documentation.

Voting Requirement Simple Majority

# MOVED COUNCILLOR WATERMAN SECONDED COUNCILLOR WELLINGTON

#### THAT;

- i) subject to approval from the Minister for Lands; Council agree to the request from the Albany Women's Rest House Association Inc for a new lease to be prepared for a period of 21 years, from 1 January 2005 until 31 December 2025 on a portion of Reserve 19464 Lot 826;
- ii) the rental be set at \$466.00 per annum, subject to GST, in accordance with Council's 2004/2005 minimum land rate figure, with rent reviews being carried out annually based on the minimum land rate set by Council's budget;
- the lease be prepared in accordance with Council's standard leasing terms and conditions, with all maintenance and repairs continuing to be carried out by the City of Albany in accordance with the Heritage Council of Western Australia requirements;
- iv) the Council agree to the City of Albany continuing to insure the premises on a cost recovery basis, with the Rest House continuing to insure their own building contents and public liability;
- v) all fees associated with this lease be payable by the Albany Women's Rest House Association Inc; and
- vi) the Common Seal of the City of Albany be affixed to the documentation.

# ORDINARY COUNCIL MEETING MINUTES- 21/09/04 \*\* REFER DISCLAIMER \*\* CORPORATE & COMMUNITY SERVICES REPORTS

#### CORPORATE & COMMUNITY SERVICES REPORTS

#### 12.2.3 Proposed New Sublease for Amity Taxis on a Portion of Reserve 19464

File/Ward : PRO 045 (Frederickstown Ward)

**Proposal/Issue** : New Sublease

Subject Land/Locality : Reserve 19464, Albany Lot 826

**Proponent** : Amity Taxis

Owner : Crown Land – Department of Land

Administration (Managed by the City of Albany)

**Reporting Officer(s)** : Corporate Services Officer (N Franich)

**Disclosure of Interest** : Nil

**Previous Reference** : Nil

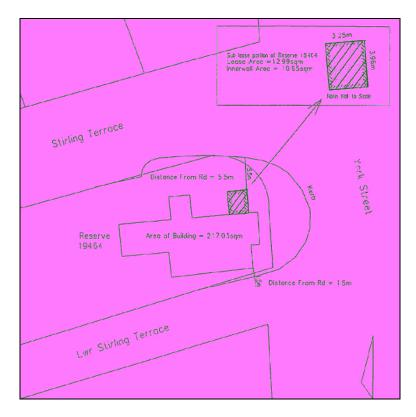
**Summary Recommendation**: That Council approve the request for a new

sublease to be prepared for a 10 year term from 1

January 2005

**Bulletin Attachment** : Nil

Locality Plan :



#### CORPORATE & COMMUNITY SERVICES REPORTS

Item 12.2.3 continued.

#### **BACKGROUND**

- 1. A request has been received from the Albany Women's Rest House Association Inc (Head Lessee) and Amity Taxis (Sub Lessee) for Council to consider renewing a sublease agreement to Amity Taxis which is due to expire on 31<sup>st</sup> December 2004. The current sublease is for a term of 4 years and 1 month, which commenced on 1<sup>st</sup> November 2000.
- 2. Amity Taxis is located on Reserve 19464 at the bottom of York Street and Council currently has a Management Order for the purpose of "Preservation of Historic Buildings" with power to lease for periods up to and including 21 years.

#### STATUTORY REQUIREMENTS:

- 3. Section 3.58 of the Local Government Act 1995 "Disposing of Property" requires that Council may issue a lease over a property, however it must first give statewide public notice of its intention to do so and therein invite submissions from interested persons.
- 4. Council is however able to dispose of property by other means, provided that it gives statewide public notice (2 weeks) of the proposed disposition and invite submissions on the proposal.
- 5. Clause 30 of the Local Government (Function and General) Regulations 1996 provides an exemption to Council from the application of Section 3.58 of the Act if the land is being disposed of the a body, whether incorporated or not, the objects of which are of a charitable, benevolent, religious, cultural; educational, recreational, sporting or other like nature.
- 6. Amity Taxis is a commercial body, however as the land has already been disposed of to the Head Lessee, the Albany Women's Rest House Association Inc, the proposed disposition of land to the Sub Lessee Amity Taxis, is not required.
- 7. Section 18 (1) of the Land Administration Act 1997 requires that "a person must not without the prior approval in writing of the Minister assign, sell, transfer or otherwise deal with interests on crown land". A preliminary approval for this lease has been sought from the Department of Land Administration and the Minister's agreement in principle has been granted.

#### POLICY IMPLICATIONS

8. There are no policy implications relating to this item.

#### CORPORATE & COMMUNITY SERVICES REPORTS

Item 12.2.3 continued.

#### FINANCIAL IMPLICATIONS

- 9. The current rent is \$3,055.00 per annum (paid weekly at \$58.75 per week). No GST is charged to Amity Taxis as the Albany Women's Rest House Association Inc receives all money from this sublease rental fee and they are not registered for GST purposes.
- 10. All costs associated with this proposed new sublease are to be borne by the applicant including any legal fees.

#### STRATEGIC IMPLICATIONS

11. This request complies with Council's 'Albany 2020', which in part states as follows:

<u>"Managed healthy land/harbour environment</u> – To manage reserves for environmentally sustainable use, community enjoyment and benefit."

#### **COMMENT/DISCUSSION**

- 12. Amity Taxis has written to Council asking for a new sublease to be prepared for a term of 10 years commencing on 1 January 2005.
- 15. The leased building is heritage listed and must be maintained to a standard acceptable to the Heritage Council of Western Australia.
- 16. The Albany Women's Rest House Association Inc lease area is utilised by the Citizens Advise Bureau, who sublease a small portion of the building for use by Amity Taxis as a taxi office.
- 17. In addition to providing a public transport service to Albany residents, Amity Taxis also have a positive effect on security around this heritage listed building being that they occupy the office 24 hours a day, 7 days a week, 365 days a year.

#### RECOMMENDATION

#### THAT;

- i) subject to approval from the Minister for Lands; Council agree to the request from Amity Taxis for a new sublease to be prepared for a period of 10 years, from 1<sup>st</sup> January 2005 until 31<sup>st</sup> December 2014 on a portion of Reserve 19464 Lot 826;
- ii) the rental be set at \$3,055.00 per annum (exclusive of GST), with all payment being made directly to the Head Lessee being Albany Women's Rest House Association Inc;

#### CORPORATE & COMMUNITY SERVICES REPORTS

#### Item 12.2.3 continued.

- iii) the sublease be prepared in accordance with Council's standard leasing terms and conditions, in line with the Head Lease;
- iv) Council agree to the City of Albany continuing to insure the premises on a cost recovery basis, with Amity Taxis continuing to insure their own contents and public liability;
- v) all fees associated with this sublease be payable by Amity Taxis; and
- vi) the Common Seal of the City of Albany be affixed to the documentation.

Voting Requirement Simple Majority

#### MOVED COUNCILLOR JAMIESON SECONDED COUNCILLOR WELLINGTON

#### THAT;

- i) subject to approval from the Minister for Lands; Council agree to the request from Amity Taxis for a new sublease to be prepared for a period of 10 years, from 1<sup>st</sup> January 2005 until 31<sup>st</sup> December 2014 on a portion of Reserve 19464 Lot 826;
- ii) the rental be set at \$3,055.00 per annum (exclusive of GST), with all payment being made directly to the Head Lessee being Albany Women's Rest House Association Inc;
- iii) the sublease be prepared in accordance with Council's standard leasing terms and conditions, in line with the Head Lease;
- iv) Council agree to the City of Albany continuing to insure the premises on a cost recovery basis, with Amity Taxis continuing to insure their own contents and public liability;
- v) all fees associated with this sublease be payable by Amity Taxis; and
- vi) the Common Seal of the City of Albany be affixed to the documentation.

#### CORPORATE & COMMUNITY SERVICES REPORTS

#### 12.2.4 Date for Future Local Government Elections

File/Ward : MAN 016 (All Wards)

Proposal/Issue : WALGA seeking Council support to have

election dates changed.

Subject Land/Locality : N/A

**Proponent** : WA Local Government Association

Owner : N/A

**Reporting Officer(s)** : Executive Director Corporate & Community

Services (WP Madigan)

**Disclosure of Interest** : Nil

**Previous Reference** : OCM 18/05/04 - Item 12.2.8

**Summary Recommendation**: That Council reiterate its previous decision and

support a continuation of the current election date

system for Mayor and Councillors.

**Bulletin Attachment** : Nil

**Locality Plan** : Nil

#### **BACKGROUND**

1. In April 2004, the West Australian Local Government Association sought Council's comment on a request from several of the Association's Zones that consideration be given to changing the date for the conduct of biennial Local Government Elections. Currently all elections are held on the first Saturday in May each two years, with the next election due in 2005.

- 2. Zones suggested a date later in the year such as September/October to allow all newly elected members to participate in the budget process for the following financial year, rather than being elected in May when a larger number of Councils have already established their budget parameters. With the proposed change to the budget timetable where Councils will be able to adopt the budget during June, this situation could be exacerbated.
- 3. Council considered the impact of changing the election date at its meeting held 18 May 2004, and resolved the following recommendation 12-3:

"THAT Council support a continuation of the current election date system for Mayor and Councillors."

#### CORPORATE & COMMUNITY SERVICES REPORTS

#### Item 12.2.4 continued.

- 4. WALGA has received responses from in excess of 100 member Councils, with over 60 members indicating their support for a broad change to the September/October period.
- 5. The State Council, in considering the report on the outcome of the request for comment from members, noted that a specific date was not proposed in the previous consultation process, and as such feels that before adopting a position on a possible date, the specific proposal of the third Saturday in October every two years should be canvassed with members.

#### STATUTORY REQUIREMENTS

6. Under Section 4.7 of the *Local Government Act 1995*, elections for a Mayor or President are to be held on the first Saturday in May each four years and in regard to the election of Councillors on the first Saturday in May every two years, with one half of the seats (or as near to) being filled for a four year term.

#### POLICY IMPLICATIONS

7. There are no policy implications relating to this item.

#### FINANCIAL IMPLICATIONS

8. There are no financial implications relating to this item.

#### STRATEGIC IMPLICATIONS

9. This request is in accordance with the City of Albany's 2020 Objectives and Council Activities:

"Port of Call – a reputation of professional excellence. Governance – to comply with the statutory requirements of the organisation."

#### **COMMENT/DISCUSSION**

- 10. The State Council at its April meeting decided to survey all members to determine if there is general support for the suggested change in date for the biennial Local Government elections from May to October. It was felt that this change would enable Elected Members to be better informed before having to vote on the adoption of the Local Government's annual budget.
- 11. WALGA has pointed out that as the Department of Local Government and Regional Development has already indicated that it is undertaking a review of the electoral provisions, it was seen as appropriate for the Association to develop a position on the proposal after consultation with members.

#### CORPORATE & COMMUNITY SERVICES REPORTS

#### Item 12.2.4 continued.

- 12. The general consensus from this consultation indicates support from members for a broad change to the September / October period, and this matter is once again brought to Council's attention to seek support for a specific date of the third Saturday in October every two years.
- 13. In reaching its decision at the 18 May 2004 meeting to continue its support of the current election date system for Mayor and Councillors, Council believes the role of the elected member involves a great deal more than the annual budget process, and with greater emphasis being given to asset preservation and long term budgetary plans, the emphasis on the budgetary process is lessened.
- 14. The proposal was further analysed by the City's Manager of Finance, who, while acknowledging that it would allow new Councillors to participate meaningfully in the next budget process, this initial period would include a budget in which they had no impact.
- 15. It is also believed that an election held shortly after the annual rating levy, could politicise any rate increase.

#### RECOMMENDATION

THAT Council reiterate its previous decision and support a continuation of the current election date system for Mayor and Councillors.

Voting Requirement Simple Majority

# MOVED COUNCILLOR EVANS SECONDED COUNCILLOR WOLFE

THAT Council reiterate its previous decision and support a continuation of the current election date system for Mayor and Councillors.

#### CORPORATE & COMMUNITY SERVICES REPORTS

#### 12.2.5 Extended Trading Hours within the City of Albany

File/Ward : LEG 005 (All Wards)

**Proposal/Issue** : Extended Trading Hours

Subject Land/Locality : City of Albany Municipality

**Proponent** : City of Albany

Owner : City of Albany

**Reporting Officer(s)** : Chief Executive Officer (A Hammond)

**Disclosure of Interest** : Nil

**Previous Reference** : SCM 27/07/04 - Item 6.0

OCM 20/07/04 - Item 12.2.5 OCM 20/08/02 - Item 12.2.1 OCM 19/03/02 - Item 12.7.2

**Summary Recommendation**: That Council recommend to the Minister to

extended trading hours within the municipality

of the City of Albany.

**Bulletin Attachment** : Nil

Locality Plan : Nil

#### **BACKGROUND**

1. At the Ordinary Council Meeting on 19 March 2002, it was resolved:

"THAT Council request the Albany Chamber of Commerce, Albany Merchants Association and Albany Visitors Centre to undertake a joint survey of their membership by the 15<sup>th</sup> May 2002 on the issue of extended trading hours and the results of that survey be used to prepare a proposal for consideration by the Council that provides for transition from the current situation to a situation that accommodates extended trading. The proposal to be subject to 30 days community consultation prior to being submitted to Council for consideration."

2. Subsequently at the Ordinary Council Meeting on 20 August 2002, it was resolved:

"THAT Council supports the Albany Chamber of Commerce and Industry Inc proposal to deregulate trading hours as follows:

#### CORPORATE & COMMUNITY SERVICES REPORTS

#### Item 12.2.5 continued

THAT the City of Albany adopt extended retail trading for the Christmas school holiday period (i.e. The standard Christmas school holidays determined by the Education Department of WA), with the exception of Christmas Day, and the Easter holidays excluding Good Friday. That the hours be limited to between 8.00am and 6.00pm on Monday, Tuesday, Wednesday and Friday. 8.00am to 5.00pm on Saturday. 8.00am to 9.00pm on Thursday and 9.00am to 5.00pm on Sunday. Albany Chamber of Commerce and Industry recommends that this be definitely considered as a 'trial' for two years with a review at the end of June 2004. This review should involve all relevant parties, namely the Albany Visitor Centre, Albany Chamber of Commerce and Industry and the Albany Merchants Association, and should definitely allow for a period of public consultation."

- 3. The trial has now ended and a complete review of trading hours was carried out.
- 4. At the Ordinary Council Meeting of 20 July 2004 it was resolved:

"That Council recommend to the Minister for Consumer and Employment Protection to extend the retail trading hours for the municipality of the City of Albany for three years until 30<sup>th</sup> April 2007 as follows:

December 1<sup>st</sup> to April 30<sup>th</sup>. (Summer period)

 Monday to Friday
 8.00 a.m. - 6.00 p.m.

 Saturday
 8.00 a.m. - 6.00 p.m.

 Sunday
 10.00 a.m - 6.00 p.m.

Public holidays (excluding Good

Friday and Christmas Day) 12.00 p.m. - 6.00 p.m.

May 1<sup>st</sup> to November 30<sup>th</sup> (Winter period)

Monday to Saturday including

Public Holidays 8.00 a.m. - 6.00 p.m"

5. Then at the Special Council Meeting of 27 July 2004 it was resolved:

"THAT Council rescind the decision take at the Ordinary Council Meeting on Tuesday 20<sup>th</sup> July 2004, at item 12.2.5 which states: -

THAT Council recommend to the Minister for Consumer and Employment Protection to extend the retail trading hours for the municipality of the City of Albany for three years until 30<sup>th</sup> April 2007 as follows:

December 1<sup>st</sup> to April 30<sup>th</sup>. (Summer period)

 Monday to Friday
 8.00 a.m. - 6.00 p.m.

 Saturday
 8.00 a.m. - 6.00 p.m.

 Sunday
 10.00 a.m. - 6.00 p.m.

Public holidays (excluding Good

Friday and Christmas Day) 12.00 p.m. - 6.00 p.m.

#### CORPORATE & COMMUNITY SERVICES REPORTS

#### Item 12.2.5 continued

May 1<sup>st</sup> to November 30<sup>th</sup> (Winter period) Monday to Saturday including Public Holidays 8.00 a.m. - 6.00 p.m

THAT consideration of any future motion for seven (7) day trading within the City of Albany be deferred until a Council working party and Council Officer prepare a suitable motion for consideration by Council. This motion is to be circulated to the public and members of the public including businesses invited to submit comments following which the motion will be presented to Council for consideration."

#### STATUTORY REQUIREMENTS

6. Under the Retail Trading Hours Act 1987, Section 15 empowers the Minister to vary trading hours.

#### **POLICY IMPLICATIONS**

7. There are no policy implications relating to this item.

#### FINANCIAL IMPLICATIONS

8. There are no financial implications relating to this item.

#### STRATEGIC IMPLICATIONS

- 9. In the City of Albany's 2020 Charting our Course, the following Port of Call is identified:
  - A reputation for professional excellence
  - Governance
  - To comply with statutory requirements of the organisation

#### **COMMENT/DISCUSSION**

- 10. A Council working party met to discuss the ongoing issue of extended retail trading hours and has recommended that the following course of action be taken.
- 11. Extended retail trading is recommended for the Christmas School Holiday period and the Easter Holidays, excluding Christmas Day and Good Friday. The opening hours in the extended retail trading period will be:
  - 8.00am to 6.00pm Monday, Tuesday, Wednesday and Friday
  - 8.00am to 9.00pm on Thursday
  - 8.00am to 5.00pm on Saturday and
  - 9.00am to 5.00pm on Sunday

#### CORPORATE & COMMUNITY SERVICES REPORTS

#### Item 12.2.5 continued

12. Also proposed is to allow for the existing extended trading hours rights at the Woolworths Chester Pass Road premises continue for an interim period and then be transferred to the new supermarket premises currently under construction at the same location. Extended trading rights would cease for the vacated premises. Any future review of trading hours would not be undertaken until 2009."

#### RECOMMENDATION

THAT Council recommend to the Commissioner for Fair Trading that:

- i) extended retail trading hours be permitted for the Christmas school holiday period and the Easter holidays excluding Christmas Day, Good Friday and Anzac Day (until noon) with the opening hours being
  - 8.00am to 6.00pm Monday, Tuesday, Wednesday and Friday;
  - 8.00am to 9.00pm on Thursday;
  - 8.00am to 5.00pm on Saturday; and
  - 9.00am to 5.00pm on Sunday;
- existing extended trading rights covering Woolworths' operations on Chester Pass Road continue for an interim period and then be transferred to the proposed new Woolworths Supermarket currently under construction at the same location. Extended trading rights are to cease as soon as the current premises is vacated or upon the commencement of trading of the new facility which ever occurs sooner; and
- iii) a review of trading hours will not be undertaken until 2009.

Voting Requirement Simple Majorit	y

Councillor Barton declared an interest and left the chambers at 8.25pm.

The nature of Councillor Barton's interest is that she is an employee of Coles.

Councillor Lionetti declared an interest and left the chambers at 8.25pm.

The nature of Councillor Lionetti's interest is that he is a retailer.

Councillor Waterman declared an interest and left the chambers at 8.25pm.

The nature of Councillor Waterman's interest is that she is a retailer.

Councillor Wellington declared an interest and left the chambers at 8.25pm.

The nature of Councillor Wellington's interest is that he is a retailer.

Andrew Hammond left the Chambers at 8.27pm.

Andrew Hammond returned to the Chamber at 8.29pm

# MOVED COUNCILLOR DEMARTEAU SECONDED COUNCILLOR EVANS

# ORDINARY COUNCIL MEETING MINUTES- 21/09/04 \*\* REFER DISCLAIMER \*\* CORPORATE & COMMUNITY SERVICES REPORTS

#### THAT Council recommend to the Commissioner for Fair Trading that:

- i) extended retail trading hours be permitted for the Christmas school holiday period and the Easter holidays excluding Christmas Day, Good Friday and Anzac Day (until noon) with the opening hours being
  - 8.00am to 6.00pm Monday, Tuesday, Wednesday and Friday;
  - 8.00am to 9.00pm on Thursday;
  - 8.00am to 5.00pm on Saturday; and
  - 9.00am to 5.00pm on Sunday; and
- ii) existing extended trading rights covering Woolworths' operations on Chester Pass Road continue for an interim period and then be transferred to the proposed new Woolworths Supermarket currently under construction at the same location. Extended trading rights are to cease as soon as the current premises is vacated or upon the commencement of trading of the new facility which ever occurs sooner.

#### **MOTION CARRIED 6-3**

#### Reason:

If clause iii was included in the motion it would effectively result in Council undergoing another trial period. After a two year trial period a decision should be made.

Councillor Paver wished for his vote against this motion be recorded.

Councillor Barton returned to the Chamber at 8.42pm Councillor Lionetti returned to the Chamber at 8.42pm Councillor Waterman returned to the Chamber at 8.42pm Councillor Wellington returned to the Chamber at 8.42pm

#### CORPORATE & COMMUNITY SERVICES REPORTS

#### 12.2.6 Management of Child Infant Health Clinics

File/Ward : PRO 006 (Frederickstown/ Vancouver &

Breaksea Wards)

Proposal/Issue : Management of Child Infant Health Clinics

Subject Land/Locality : Albany Suburban Lot 60, Parker Street Portion

of Plantagenet Location 6906, Reserve 26860

**Proponent** : City of Albany

Owner : City of Albany

**Reporting Officer(s)** : Corporate Services Officer (J Twaddle)

**Disclosure of Interest** : Nil

**Previous Reference** : Nil

**Summary Recommendation**: That Primary Health Services pays all operating

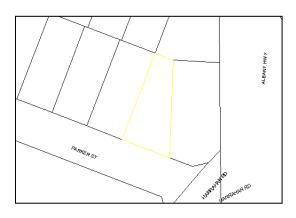
and maintenance costs associated with the Child

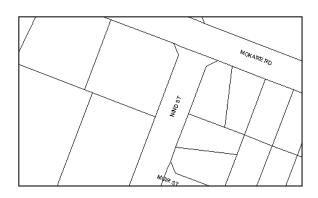
**Infant Health Clinics** 

**Bulletin** : State Government Policy

Locality Plan :







#### CORPORATE & COMMUNITY SERVICES REPORTS

Item 12.2.6 continued.

#### **BACKGROUND**

- 1. On 22<sup>nd</sup> June 1953 the State Government developed a "Policy on the government of Child Infant Health Clinics", which is contained in the Elected Member's Report/Information Bulletin.
- 2. Three Child Infant Health Clinics are located within the municipality of the City of Albany.
- 3. Collie Street Clinic is located on Albany Town Lot 186 being City of Albany freehold land on Certificate of Title Volume 1322 Folio 503.
- 4. Parker Street Clinic is located on Albany Suburban Lot 60 being City of Albany freehold land on Certificate of Title Volume 1228 Folio 679.
- 5. Mokare Road Clinic is located on Plantagenet Location 6906 being a portion of Reserve 26860, which is vested in the City of Albany for community purposes.

#### **STATUTORY REQUIREMENTS:**

- 6. Section 18 (1) of the Land Administration Act 1997 states that a person must not, without the prior approval in writing of the Minister assign, sell, transfer or otherwise deal with interests on crown land.
- 7. Section 3.58 of the Local Government Act 1995 "Disposing of Property" requires that Council may issue a lease over a property, however it must first give statewide public notice of its intention to do so and therein invite submissions from interested persons.
- 8. Council is however able to dispose of property by other means, provided that it gives Statewide public notice (2 weeks) of the proposed disposition and invite submissions on the proposal.

#### POLICY IMPLICATIONS

9. There are no policy implications relating to this item.

#### FINANCIAL IMPLICATIONS

- 10. The City of Albany currently pays all charges associated with building and contents insurance, cleaning, gardening, water rates and consumption, electricity, gas and maintenance. The City of Albany's total annual contribution is approximately \$25,000.00.
- 11. The costs associated with management of these facilities have escalated considerably over recent years by an average of 17 percent.

#### CORPORATE & COMMUNITY SERVICES REPORTS

Item 12.2.6 continued.

#### STRATEGIC IMPLICATIONS

12. There are no strategic implications relating to this item.

#### **COMMENT/DISCUSSION**

- 13. On 4<sup>th</sup> February 2004 the WA Country Health Service Great Southern Health Region wrote to Council, requesting the negotiation of a formal agreement for the management of the Child Infant Health Clinics.
- 14. As no formal Lease was originally entered into, each party was unsure of their responsibilities, and as the WA Country Health Service has not indemnified the City of Albany against their actions, the City of Albany is still liable for these properties over which the City has no control.
- 15. On 17<sup>th</sup> February 2004 a meeting was held with representatives from the WA Country Health Service Great Southern Health Region and the City of Albany and it was agreed that the best way to formalise the management of the clinics and indemnity issues, was to execute Lease agreements for each site.
- 16. It was proposed that the Lease agreements contain all provisions of Council's standard leasing terms and conditions, with the following additional clause: "The Lessor will carry out scheduled maintenance as outlined in the Building Master Plan only."
- 17. The 15-year scheduled maintenance for all three clinics would be undertaken at a cost of over \$65,000.00 to Council, which was proposed to be collected from the WA Country Health Service Great Southern Health Region by way of Lease fees over the 15-year Lease terms.
- 18. On 10<sup>th</sup> August 2004 the Great Southern Health Region advised that the WA Country Health Service would not be entering into Lease agreements as the WA Country Health Service relied on the long-standing government policy dated 22 June 1953, to provide direction with relation to the management of the Clinics.
- 19. On 10<sup>th</sup> August 2004, the City of Albany obtained the 'Policy of Government on Infant Health Centres'. Under this policy 'the building must be vested in the Government or local authority and must not be used for any purpose other than an Infant Health Centre'. The City of Albany complies with this policy, as all buildings are constructed on either City of Albany freehold land or reserves managed by the City of Albany, however Collie Street Infant Health Clinic is being used by Great Southern Health Region as additional office/staff training space.

#### CORPORATE & COMMUNITY SERVICES REPORTS

Item 12.2.6 continued.

#### RECOMMENDATION

THAT Council advise the WA Country Health Service – Great Southern Health Region that they must either:-

i) Enter into Lease Agreements for the Child Infant Health Clinics;

OR

ii) Remit to the City of Albany all costs associated with the management, operation, maintenance and insurance of the clinics, and provide the City of Albany with a declaration stating that they indemnify the City of Albany against all their actions whilst occupying the sites;

OR

iv) Vacate the premises.

Voting Requirement Simple Majority

The Executive Director of Corporate and Community Services advised that the applicant has requested that this item be withdrawn until the next Ordinary Councill Meeting of Council.

# ORDINARY COUNCIL MEETING MINUTES- 21/09/04 \*\* REFER DISCLAIMER \*\* CORPORATE & COMMUNITY SERVICES REPORTS

	Nil.
12.5	TOWN HALL
	Nil.
12.6	ALBANY LEISURE AND AQUATIC CENTRE
	Nil.
12.7	GREAT SOUTHERN REGIONAL CATTLE SALEYARDS

12.3 LIBRARY SERVICES

12.4 DAY CARE CENTRE

Nil.

Nil.

# ORDINARY COUNCIL MEETING MINUTES- 21/09/04 \*\* REFER DISCLAIMER \*\* CORPORATE & COMMUNITY SERVICES REPORTS

#### CORFORATE & COMMUNITY SERVICES REFORM

### 12.8 CORPORATE & COMMUNITY SERVICES COMMITTEE

: SER 047 (All Wards)
: Committee Items for Council Consideration.
: Executive Director Corporate & Community Services (WP Madigan)
: That the Minutes of Albany Town Hall Theatre Advisory Committee held on 4 <sup>th</sup> August 2004 be adopted.
d as a member of the Town Hall Theatre Advisory
Voting Requirements Absolute Majority
wn Hall Theatre Committee held on 4 <sup>th</sup> August 2004 be the Elected Members Report/Information Bulletin).  **Voting Requirement Simple Majority**

THAT the minutes of Albany Town Hall Theatre Committee held on 4<sup>th</sup> August 2004 be received (copy of minutes are in the Elected Members Report/Information Bulletin).

MOTION CARRIED 13-0 ABSOLUTE MAJORITY

#### CORPORATE & COMMUNITY SERVICES REPORTS

# 12.8.2 Disability Services and Community Access Advisory Committee meeting minutes – 11<sup>th</sup> August 2004

File/Ward : MAN 134 (All Wards)

**Proposal/Issue** : Committee Items for Council Consideration.

**Reporting Officer(s)** : Executive Director Corporate & Community

Services (WP Madigan)

**Summary Recommendation**: That the Minutes of Disability Services and

Community Access Advisory Committee held

on 11th August 2004 be adopted.

#### RECOMMENDATION

THAT the minutes of Disability Services and Community Access Advisory Committee held on 11<sup>th</sup> August 2004 be received (copy of minutes are in the Elected Members Report/Information Bulletin).

Voting Requirement Simple Majority

#### MOVED COUNCILLOR EVANS SECONDED COUNCILLOR DEMARTEAU

THAT the minutes of Disability Services and Community Access Advisory Committee held on 11<sup>th</sup> August 2004 be received (copy of minutes are in the Elected Members Report/Information Bulletin).

#### CORPORATE & COMMUNITY SERVICES REPORTS

#### 12.8.3 Albany Arts Advisory Committee meeting minutes – 11th August 2004

File/Ward : MAN 116 (All Wards)

**Proposal/Issue** : Committee Items for Council Consideration.

**Reporting Officer(s)** : Executive Director Corporate & Community

Services (WP Madigan)

Summary Recommendation : That the Minutes of Albany Arts Advisory

Committee held on 11th August 2004 be

adopted.

#### RECOMMENDATION

THAT the minutes of Albany Arts Advisory Committee held on 11<sup>th</sup> August 2004 be received (copy of minutes are in the Elected Members Report/Information Bulletin).

Voting Requirement Simple Majority

.....

#### MOVED COUNCILLOR WATERMAN SECONDED COUNCILLOR JAMIESON

THAT the minutes of Disability Services and Community Access Advisory Committee held on 11<sup>th</sup> August 2004 be received (copy of minutes are in the Elected Members Report/Information Bulletin).

#### CORPORATE & COMMUNITY SERVICES REPORTS

#### 12.8.4 Seniors Advisory Committee meeting minutes – 19<sup>th</sup> August 2004

File/Ward : MAN 131 (All Wards)

**Proposal/Issue** : Committee Items for Council Consideration.

**Reporting Officer(s)** : Executive Director Corporate & Community

Services (WP Madigan)

**Summary Recommendation**: That the Minutes of Seniors Advisory

Committee held on 19th August 2004 be

adopted.

#### RECOMMENDATION

THAT the minutes of Seniors Advisory Committee held on 19<sup>th</sup> August 2004 be received (copy of minutes are in the Elected Members Report/Information Bulletin).

Voting Requirement Simple Majority

.....

# MOVED COUNCILLOR EVANS SECONDED COUNCILLOR WEST

THAT the minutes of Seniors Advisory Committee held on 19<sup>th</sup> August 2004 be received (copy of minutes are in the Elected Members Report/Information Bulletin).

ORDINARY COUNCIL MEETING MINUTES- 21/09/04

\*\* REFER DISCLAIMER \*\*

WORKS & SERVICES REPORTS

# **Works & Services**

# **REPORTS**

# ORDINARY COUNCIL MEETING MINUTES- 21/09/04 \*\* REFER DISCLAIMER \*\* WORKS & SERVICES REPORTS

### -REPORTS-

13.1	WAS	STE	MAN	AGEN	<b>MENT</b>

Nil.

#### 13.2 ASSET MANAGEMENT

Nil.

#### WORKS & SERVICES REPORTS

#### **13.3 WORKS**

#### 13.3.1 Request for Tree Removal – Thomas Street

File/Ward : SER 173 (Frederickstown Ward)

**Proposal/Issue** : Removal of Pine Trees

**Subject Land/Locality** : Road Verge – Thomas Street

**Proponent** : Albany Residential College

Owner : City of Albany

**Reporting Officer(s)** : Parks & Reserves Co-ordinator (M Richardson)

**Disclosure of Interest** : Nil

**Previous Reference** : Nil

**Summary Recommendation**: That the pine trees be removed from the verge

at Thomas Street with conditions.

**Bulletin Attachment**: Nil.

**Locality Plan** : Nil.

#### **BACKGROUND**

- 1. Council has received correspondence from Albany Residential College requesting permission to remove 6 pine trees from the Thomas Street road verge adjacent to the manager's residence. The College have stated the following reasons for the removal of the trees:
  - a. Concern for student safety with the possibility of falling pinecones.
  - b. Roots from the trees are damaging the Thomas Street road surface.
  - c. Pine needles dropping from the trees are causing a build up of litter on the roof and in the gutters of the manager's house. The build up of needles is causing drainage issues as well as contributing to a fire risk. The college have offered to remove the trees at their expense.
- 2. Albany Residential College have recently removed 34 large pine trees from their property because of the damage the root systems were causing to car parks and internal roads. The safety of students and damage to cars with regards to the risk of falling pinecones were also reasons the trees were removed.

#### STATUTORY REQUIREMENTS

There are no statutory requirements relating to this item.

#### WORKS & SERVICES REPORTS

#### Item 13.3.1 continued

#### POLICY IMPLICATIONS

4 Council does not have a Street Tree Policy; Council officers are currently developing a policy for Council's consideration.

#### FINANCIAL IMPLICATIONS

5 There are no financial implications relating to this item.

#### STRATEGIC IMPLICATIONS

In the City of Albany's 2020 Plan, Charting Our Course, the following Port of Call is identified:

#### Port of Call

Quality parks, gardens and reserves maintaining their feature status.

#### **Objective: -**

• To develop safe, functional and aesthetically pleasing streetscapes.

#### COMMENT/DISCUSSION

- 7. The six pine trees are approximately 15 metres in height and have a pronounced lean over Thomas Street. The trees were planted in a close grouping which has consequently caused 4 of the trees to be of a poor shape or spindly in form. There is a small amount of dead wood in the lower branches but the trees appear to be structurally sound. The group has 1 dominant tree of reasonable shape and another tree that has been severely invaded by ivy. There is high probability the ivy covered tree will be dead or structurally unsound in the next 5-10 years and will require removal.
- Pine trees are an introduced species non-indigenous to Australia. Pine trees have the potential to cause injury to pedestrians and damage to vehicles because of the size and weight of their cones when dropped from a height. The seasonal feeding of Black Cockatoos can contribute to this problem. Pine trees have also demonstrated that they are inappropriate for street planting because of past instances of damage to road surfaces due to their shallow and wide spreading root system.
- The damage to the Thomas Street road surface has been assessed by the City Works Manager. The tree roots have penetrated the gravel sub base of the road and significantly compromised its structural integrity. The damaged road section will require boxing out and a complete reconstruction in the future.
- To prevent any further damage occurring to the road the trees require either removal or remedial pruning of the trees root system and the installation of a root barrier. If the root system is pruned the stability of the tree will be compromised.

#### WORKS & SERVICES REPORTS

#### Item 13.3.1 continued

- Pine needles are of a size that evade gutter guards and would contribute to the cleaning of gutters on a regular basis. The dropping of pine needles could be seen as an inconvenience but not as a reason to remove the trees on its own merit.
- The residents located across the road from the college have expressed concern regarding the possible removal of the pine trees stating that they will lose a significant buffer against westerly winds (see attachments). The residents have also stated that the removal of the trees will be detrimental to the appearance of the street.
- While there is some substance to the claims, wind protection is offered by the college buildings and a vegetation buffer on the resident's western boundary, more appropriate trees can be planted on the verge to improve the streetscape.

#### RECOMMENDATION

THAT Council approve Albany Residential College request to remove the 6 pine trees from the Thomas Street verge adjacent to the manager's residence, subject to Albany Residential College meeting all costs and the Albany Residential College to plant Eucalyptus Torqata, Eucalyptus Maculata and Eucalyptus Scoparia after the pine trees have been removed within a 3 month period.

Voting Requirement Simple Majority

#### MOVED COUNCILLOR WOLFE SECONDED COUNCILLOR WELLINGTON

THAT Council approve Albany Residential College request to remove the 6 pine trees from the Thomas Street verge adjacent to the manager's residence, subject to Albany Residential College meeting all costs and the Albany Residential College to plant Eucalyptus Torqata, Eucalyptus Maculata and Eucalyptus Scoparia after the pine trees have been removed within a 3 month period.

#### **MOTION CARRIED 10-2**

Councillor Paver wished for his vote to be recorded against this motion.

# ORDINARY COUNCIL MEETING MINUTES- 21/09/04 \*\* REFER DISCLAIMER \*\* WORKS & SERVICES REPORTS

15 THOMAS ST MOUNT CLARENCE ALBANY, WA, 6330 TEL (08) 9842 1950

3-1-AUGUST 2004

EMAIL SevCrisp@westnet.com.au

- 1 SEP 2004

JEANY REC

Item 13.3.1 continued

Mr Mike Richardson City of Albany PO Box 484 Albany, WA, 6331

Re Verge trees on west side of Thomas St

Dear Mr Richardson

Thank you for keeping us informed of the situation regarding remaining pines on the west side of Thomas St.

Since the removal of the majority of the trees by the Residential College, there has been a dramatic increase in the effects of strong winds, from which we were previously protected. We noticed this earlier after the clearing of the pines for the construction of the oval and the recent clearing has exacerbated the situation. Mr and Mrs Cooper below us in Thomas St have also commented on the increased wind effects since the most recent tree removal took place and, like ourselves and Dr and Mrs Wisniewski at Old Surrey, were horrified at what appeared to be a needless removal of these trees.

While we realise that the remaining pines will ultimately be removed, we ask you to consider leaving them in place in the shorter term, while proceeding with replanting the verge along the west side of the street and allowing the new trees to become significant in size before removing the remaining pines. We realize that this may be a difficult operation but, if it can be done in this way, there will be a considerable windbreak advantage for all the properties to the east.

Given the general appearance and nature of the whole area we also believe that a significant verge planting program, down the whole of the west side of Thomas St, will screen and protect the heritage listed properties on the east side from the less than presentable view seen from their side of the street

We ask that you keep us informed on this issue and its schedule for appearance on the agenda for the Council Meeting, at which we are prepared to speak.

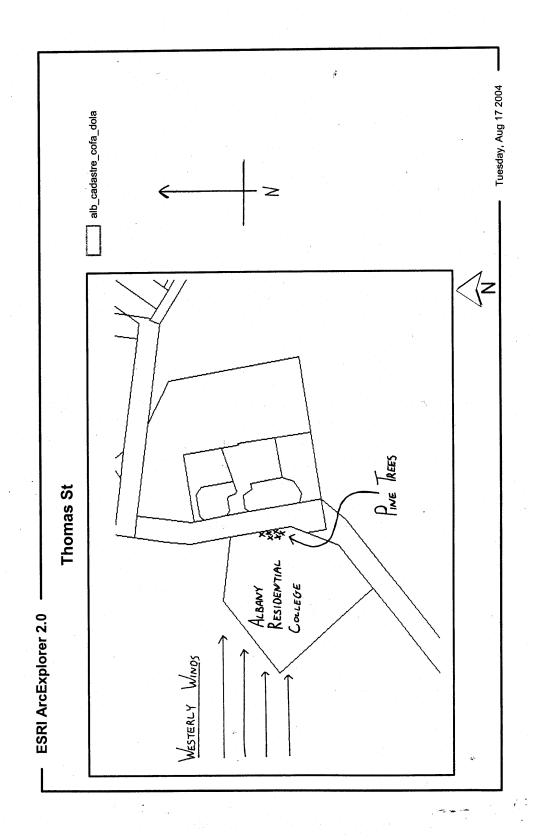
Yours faithfully

Jennifer A Crisp

R Severin Crisp

Copy to Mr Andrew Hammond, CEO, City of Albany

#### ORDINARY COUNCIL MEETING MINUTES- 21/09/04 \*\* REFER DISCLAIMER \*\* WORKS & SERVICES REPORTS



#### WORKS & SERVICES REPORTS

#### 13.3.2 Contract C04005 – Supply of Concrete Drainage Products until June 2006

File/Ward : C04005 (All Wards)

Proposal/Issue : Supply of Concrete Drainage Products until

June 2006 by Public Tender

Subject Land/Locality : N/A

**Proponent** : N/A

Owner : N/A

**Reporting Officer(s)** : Depot Services Co-ordinator (J Harbach)

**Disclosure of Interest** : Nil

**Previous Reference** : Nil

**Summary Recommendation**: That Council accepts tenders from suppliers

as detailed for the supply of concrete

drainage products to June 2006.

**Bulletin Attachment** : N/A

**Locality Plan** : N/A

#### **BACKGROUND**

1. Council's current contract for supply of concrete drainage products expired on June 30<sup>th</sup> 2004. In order for Council to maintain the current level of commitment for these works, Council is required to tender for this service.

- 2. A request for tenders was published in the West Australian on 16<sup>th</sup> June 2004 and in the Albany Advertiser on 17<sup>th</sup> June 2004 with a copy in the Albany Extra on 18<sup>th</sup> June 2004 for the Supply of concrete drainage products.
- 3. The tender documents included tender evaluation criteria using the weighted attribute method. This method scores the evaluation criteria and weights their importance to determine an overall point score for each tender. The criteria used for this tender is documented below:

Criteria	% Weight
Cost	60
Relevant Skills & Experience	20
Tenderer's Resources	10
Demonstrated Understanding of Required Tasks	10
TOTAL	100%

#### WORKS & SERVICES REPORTS

#### Item 13.3.2 continued

#### STATUTORY REQUIREMENTS

- 4. Regulation 11 of the Local Government (Functions and General) Regulations 1996 state that tenders must be called if the consideration under the contract is, or is expected to be more or worth more than \$50,000.
- 5. Regulation 18 of the Local Government (Functions and General) Regulations 1996 outlines a number of requirements relating to choice of tender. Council is to decide which of the acceptable tenders is the most advantageous to Council; it may also decline to accept any tender.
- 6. Regulation 19 requires Council to advise each tenderer is writing the result of Council's decision

#### **POLICY IMPLICATIONS**

7. The City of Albany Regional Price Preference Policy is applicable to this item.

#### FINANCIAL IMPLICATIONS

8. Council expended in the order of \$140,000 during the 2003/2004 financial year and it will be expected that a similar sum will be expended in this coming financial year and will be budgeted from with Capital works and maintenance budget.

#### STRATEGIC IMPLICATIONS

9. In the City of Albany's 2020 Plan Charting Our Course, the following Port of Call is identified:

#### Port of Call

Managed healthy land/harbour environment.

#### Objective: -

 To provide the community with an effective & environmentally appropriate drainage network and to reduce polluted discharge to and from the storm water system.

#### **COMMENT/DISCUSSION**

- 10. A complete list for the supply of reinforced concrete pipes, box culvert components, pre cast headwalls, chambers and other drainage products together with various size requirements was supplied as part of the tender. All tenderers were required to submit pricing for those products that they could supply to Council.
- 11. A total of six specifications were issued, three tender submissions were received by the close of the tender period. Of these, two were local companies claiming Regional Price Preference.
- 12. Clause 23 in the 'Conditions of Tendering' gives Council the right to accept any Tender or part of any Tender. Following the analysis of the submitted tenders, it is recommended that Council exercise this right.

#### WORKS & SERVICES REPORTS

#### Item 13.3.2 continued

13. A cost analysis taking into consideration the most commonly used types of products and quantities previously purchased was carried out on all of the concrete products to ensure that Council achieves the most advantageous price. The following tables summarise the results from the tender evaluation.

Tenderer	Reinforced Concrete Pipes	Pre Cast Headwalls	Box Culvert Crowns, Link Slabs and Bases	Concrete Chambers	Other Concrete Drainage Products
	WEIGHTING	WEIGHTING	WEIGHTING	WEIGHTING	WEIGHTING
Squires Transport	55	55	55	49	49
Rocla Pipleline					
Products	49	49	49	43	43
PN & ER Newmans	47.4	53.4	35.4	61.8	60.6

<sup>\*</sup>Refer to Appendix A for the schedule of rates at the end of this report.

- 14. Squires Transport is now the agents for Rocla Pipeline Products; prices submitted by Squires Transport are based on pricing from Rocla. Whilst there are variances in the pricing for box culvert crowns, slabs and bases, the units are bought as one item not individual pieces. Council normally uses the smaller box culverts, therefore Squires Transport offer the most advantageous price to Council for these products. Squires Transport were the preferred tenderer for the supply of reinforced concrete pipes, pre cast headwalls and box culvert crowns, link slabs and bases.
- 15. Prices submitted by PN & ER Newman are based on prices to supply most products from Humes Concrete with the remaining products manufactured by their company. Whilst there is variation in the pricing for chambers, Council normally uses the 1050 x 1200 sized chambers, therefore PN & ER Newman offer the most advantageous price to Council for these products. This is also the situation with the manhole covers, pit bases and gully grates. PN & ER Newman was the preferred tenderer for the supply of concrete chambers and for other concrete drainage products.

#### RECOMMENDATION

#### THAT Council:

- i) award the tender C04005 to Squires Transport for the supply of various sized reinforced concrete pipes, pre cast headwalls and box culvert crowns, link slabs and bases to the City of Albany until June 2006; and
- ii) award the tender C04005 to PN & ER Newman's Quality Concrete Products for the supply of various sized chambers and other concrete drainage products to the City of Albany until June 2006.

Voting Requirement Simple Majority

MOVED COUNCILLOR DEMARTEAU SECONDED COUNCILLOR SANKEY

# ORDINARY COUNCIL MEETING MINUTES- 21/09/04 \*\* REFER DISCLAIMER \*\* WORKS & SERVICES REPORTS

#### **THAT Council:**

- iii) award the tender C04005 to Squires Transport for the supply of various sized reinforced concrete pipes, pre cast headwalls and box culvert crowns, link slabs and bases to the City of Albany until June 2006; and
- iv) award the tender C04005 to PN & ER Newman's Quality Concrete Products for the supply of various sized chambers and other concrete drainage products to the City of Albany until June 2006.

**MOTION CARRIED 13-0** 

#### ORDINARY COUNCIL MEETING MINUTES-21/09/04

#### \*\* REFER DISCLAIMER \*\*

#### WORKS & SERVICES REPORTS

#### Item 13.3.2 continued

#### APPENDIX A

#### REINFORCED CONCRETE PIPES

Item No.	Internal Diameter	Unit	Class	Newmans	Rocla	Squires
				<b>Price Per Metre</b>	<b>Price Per Metre</b>	<b>Price Per Metre</b>
1	300mm	m	2	38.00	29.94	29.94
		m	3	44.00	35.53	35.53
		m	4	51.80	44.28	44.28
2	375mm	m	2	48.00	42.36	42.36
		m	3	53.80	50.79	50.79
		m	4	67.00	62.69	62.69
3	450mm	m	2	73.70	59.62	59.62
		m	3	84.80	70.83	70.83
		m	4	92.40	88.10	88.10
4	525mm	m	2	88.00	75.95	75.95
		m	3	104.40	90.26	90.26
		m	4	122.60	112.32	112.32
5	600mm	m	2	109.50	97.29	97.29
		m	3	130.00	116.51	116.51
		m	4	164.60	114.14	114.14
6	675mm	m	2	130.00	109.22	109.22
		m	3	154.00	140.67	140.67
		m	4	205.00	161.25	161.25
7	750mm	m	2	160.00	133.14	133.14
		m	3	192.70	171.48	171.48
		m	4	240.00	196.57	196.57
8	900mm	m	2	225.00	201.32	201.32
		m	3	275.00	258.46	258.46
		m	4	374.00	297.35	297.35

#### **BOX CULVERT CROWNS**

Item No.	Measurement	Unit	Newmans	Rocla	Squires
			Price	Price	Price
20	600 x 300	each	182.00	126.40	126.40
21	600 x 450	each	199.00	149.31	149.31
22	900 x 600	each	269.00	225.46	225.46
23	1200 x 300	each	301.00	270.55	270.55
24	1200 x 600	each	360.00	328.57	328.57
25	1200 x 1200	each	473.00	423.19	423.19

#### **BOX CULVERT LINK SLABS**

Item No.	Measurement	Unit	Newmans	Rocla	Squires
			Price	Price	Price
20	600 x 300	each	110.00	85.01	85.01
21	600 x 450	each	110.00	85.01	85.01
22	900 x 600	each	168.00	108.11	108.11
23	1200 x 300	each	195.00	233.96	233.96
24	1200 x 600	each	195.00	233.96	233.96
25	1200 x 1200	each	195.00	233.96	233.96

#### **BOX CULVERT BASES**

Item No.	Measurement	Unit	Newmans	Rocla	Squires
			Price	Price	Price
20	600 x 300	each	95.00	53.22	53.22
21	600 x 450	each	95.00	53.22	53.22
22	900 x 600	each	135.50	78.23	78.23
23	1200 x 300	each	170.00	183.70	183.70
24	1200 x 600	each	170.00	183.70	183.70
25	1200 x 1200	each	170.00	183.70	183.70

#### **WORKS & SERVICES REPORTS**

#### APPENDIX A (cont.)

#### PRECAST HEADWALLS TO SUIT PIPES OF INTERNAL DIAMETER LISTED

Item No.	Internal Diameter	Unit	Newmans	Rocla	Squires
			Price Per Unit	Price Per Unit	Price Per Unit
34	300	each	280.00	240.24	240.24
35	375	each	280.00	270.27	270.27
36	450	each	280.00	270.27	270.27
37	600	each	410.00	294.53	294.53

#### **CHAMBERS**

Item No.	Internal	Unit	Newmans	Rocla	Squires
	Diameter		Price Per Unit	Price Per Unit	Price Per Unit
38	900 x 1200	each	220.00	187.11	187.11
	1050 x 1200	each	195.00	216.22	216.22
	1200 x 1200	each	215.00	274.43	274.43
39	900 x 900	each	127.00	140.34	140.34
	1050 x 900	each	165.00	162.16	162.16
	1200 x 900	each	198.00	205.82	205.82
40	900 x 600	each	88.00	93.55	93.55
	1050 x 600	each	100.00	108.11	108.11
	1200 x 600	each	110.00	137.21	137.21
41	900 x 300	each	55.00	46.78	46.78
	1050 x 300	each	60.00	54.05	54.05
	1200 x 300	each	70.00	68.61	68.61

#### OTHER CONCRETE DRAINAGE PRODUCTS

Item No.		Newmans	Rocla	Squires
	Description	Price/Unit	Price/Unit	Price/Unit
45	Manhole cover with lid to suit 900	120.00	130.92	130.92
	1050	130.00	174.97	174.97
46	1200	165.00	222.16	222.16
47	Side entry frame	118.00	105.63	105.63
48	Side entry lid	192.00	184.77	184.77
49	Deflector slab (right or left sided) plain	289.00	248.66	248.66
50	Pit base 900	66.00	89.06	89.06
	1050	66.00	-	-
	1200	77.00	-	-
51	Heavy duty gatic lids (solid lid or grated) to suit 1200	-	503.84	503.84
52	Gully grate with frame to suit 1050	276.00	291.50	291.50

#### WORKS & SERVICES REPORTS

#### 13.3.3 Contract C04008 – Winning & Supply of Gravel – Marbellup Gravel Pit

File/Ward : C04008 (All Wards)

Proposal/Issue : Winning & Supply of Gravel – Marbellup

Gravel Pit by Public Tender for the

2004/2005 Financial Year.

Subject Land/Locality : N/A

**Proponent** : N/A

Owner : N/A

**Reporting Officer(s)** : Depot Services Co-ordinator (J Harbach)

**Disclosure of Interest** : Nil

**Previous Reference** : Nil

**Summary Recommendation**: That Council award tender C04008 to AD

Contractors Pty Ltd for the production of gravel as per schedule of rates submitted.

**Bulletin Attachment**: Nil.

**Locality Plan** : N/A

#### **BACKGROUND**

1. Council has budgeted this year to construct several roads, including Lower Denmark Road and to gravel re-sheet numerous others including Piggott Martin and Corio Roads, as well as carrying out routine road maintenance.

- 2. Council has operated a gravel pit at Marbellup for several years within the requirements of the Extractive Industry Licence. It has been estimated that approximately 24,000m³ of large sieved graved (-100mm) and 15,000m³ of normal gravel (-37mm) will be sourced from this pit in the current financial year to construct and re-sheet the budgeted roads.
- 3. A request for tenders was published in the Albany Advertiser on 15<sup>th</sup> July 2004 with a copy in the Albany Extra on 16<sup>th</sup> July 2004 and in the West Australian on 17<sup>th</sup> July 2004 for the Winning & Supply of Gravel Marbellup Gravel Pit.
- 4. The tender documents included tender evaluation criteria using the weighted attribute method. This method scores the evaluation criteria and weights their importance to determine an overall point score for each tender. The criteria used for this tender is documented below:

#### WORKS & SERVICES REPORTS

#### Item 13.3.3 continued

Criteria	% Weight
Cost	60
Relevant Skills & Experience	20
Safety Management	10
Reliability of Tendered	10
TOTAL	100%

#### STATUTORY REQUIREMENTS

- 5. Regulation 11 of the Local Government (Functions and General) Regulations 1996 state that tenders must be called if the consideration under the contract is, or is expected to be, more, or worth more, than \$50,000.
- 6. Regulation 18 of the Local Government (Functions and General) Regulations 1996 outlines a number of requirements relating to choice of tender. Council is to decide which of the acceptable tenders is the most advantageous to Council; it may also decline to accept any tender.
- 7. Regulation 19 requires Council to advise each tenderer is writing the result of Council's decision.

#### **POLICY IMPLICATIONS**

8. The City of Albany Regional Price Preference Policy is applicable to this item.

#### FINANCIAL IMPLICATIONS

9. The savings against the estimated cost will allow for lower cost of road construction during the life of this tender. Actual savings can only be determined at the end of each job, as works will always vary from estimates. The cost of supplying gravel was estimated for each road project. The average cost allowed was determined to be between \$4.50-6.00/m³ depending on the quality of gravel. The average cost for this tender is \$3.37/m³.

#### STRATEGIC IMPLICATIONS

10. In the City of Albany's 2020 Plan Charting Our Course, the following Port of Call is identified:

#### Port of Call

Transport systems and services designed to meet current future needs.

#### **Objective:**

#### **Transport infrastructure planning**

• To plan Albany's transport infrastructure to meet future needs complementary to the City's form and sense of place.

#### WORKS & SERVICES REPORTS

#### Item 13.3.3 continued

#### Port of Call

Transport systems and services designed to meet current future needs.

#### **Objective:**

#### Management of transport infrastructure and services

- To effectively and efficiently manage the City's transport infrastructure
- To provide a high quality service;
- To meet community expectations;
- To minimize whole life costs; and
- In alignment with transport plans.

#### **COMMENT/DISCUSSION**

11. A total of twelve specifications were issued, the following table summarises those submissions received by close of the tender period.

Description	Quantity	AD Contractors Pty Ltd	Vancouver Waste Services	Palmer & Raynor Earthmoving Pty Ltd
<b>Preliminaries</b>		Nil	Nil	Nil
Clearing	6 hectares	\$4,800.00	\$3,000.00	\$7,200.00
Topsoil Removal	6 hectares	\$4,800.00	\$4,800.00	\$6,600.00
Gravel	24,000m <sup>3</sup> –100mm	\$64,800.00	\$72,000.00	\$76,560.00
Production	15,000 m <sup>3</sup> –35mm	\$57,000.00	\$61,500.00	\$69,300.00
TOTAL		\$131,400.00	\$141,300.00	\$159,660.00
Weighting		66.8	62	54.8

- 12. All tenderers were evaluated and given equal weighting in relevant skills and experience, safety management and reliability of tenderer. All three companies were able to claim Regional Price Preference.
- 13. Following evaluation of the tender submissions, it was recommended that the tender from AD Contractors Pty Ltd was the most advantageous option to Council. Whilst all tenderers were found to be of equal weighting, AD Contractors supplied the lowest pricing for this tender.

#### RECOMMENDATION

THAT Council award the tender C04008 to AD Contractors Pty Ltd for the Winning and Supply of Gravel at Marbellup Pit at the Schedule of Rates submitted.

Voting Requirement Simple Majority

# ORDINARY COUNCIL MEETING MINUTES-21/09/04 \*\* REFER DISCLAIMER \*\* WORKS & SERVICES REPORTS

# MOVED COUNCILLOR DEMARTEAU SECONDED COUNCILLOR WOLFE

THAT Council award the tender C04008 to AD Contractors Pty Ltd for the Winning and Supply of Gravel at Marbellup Pit at the Schedule of Rates submitted.

**MOTION 13-0** 

#### WORKS & SERVICES REPORTS

#### 13.3.4 Contract C04014 – Supply & Delivery of a Skid Steer Loader

File/Ward : C04014 (All Wards)

**Proposal/Issue** : Supply & Delivery of a Skid Steer Loader by

Public Tender

Subject Land/Locality : N/A

**Proponent** : N/A

Owner : N/A

**Reporting Officer(s)** : Depot Services Co-ordinator (J Harbach)

**Disclosure of Interest** : Nil

**Previous Reference** : Nil

**Summary Recommendation**: That Council award the tender C04014 to

Jem Truck sales for the supply & delivery of

a Skid Steer Loader.

**Bulletin Attachment** : Nil

**Locality Plan** : N/A

#### BACKGROUND

1. Council, at the adoption of the 04/05 financial years budget, approved the purchase of a skid steer loader. This loader will be used in the Works teams to continue to satisfy current work requirements. The skid steer loader that is currently being used by the works teams is to be re-located to Hanrahan Road to be utilized at the Materials Resource Facility (MRF). In order for Council to maintain the current level of commitment for these works, Council is required to tender for this equipment.

- 2. A request for tenders was published in the Albany Advertiser on 5<sup>th</sup> August 2004 with a copy in the Albany Extra on 6<sup>th</sup> August 2004 and in the West Australian on 7<sup>th</sup> August 2004 for the Supply & Delivery of a Skid Steer Loader.
- 3. The tender documents included tender evaluation criteria using the weighted attribute method. This method scores the evaluation criteria and weights their importance to determine an overall point score for each tender. The criteria used for this tender is documented below:

Criteria	% Weight
Cost	50
Relevant Maintenance & Operational Suitability	40
Reliability of Tenderer	10

#### ORDINARY COUNCIL MEETING MINUTES-21/09/04

#### \*\* REFER DISCLAIMER \*\*

#### **WORKS & SERVICES REPORTS**

TOTAL	100%
-	

Item 13.3.4 continued.

#### STATUTORY REQUIREMENTS

- 4. Regulation 11 of the Local Government (Functions and General) Regulations 1996 state that tenders must be called if the consideration under the contract is, or is expected to be, more, or worth more, than \$50,000.
- 5. Regulation 18 of the Local Government (Functions and General) Regulations 1996 outlines a number of requirements relating to choice of tender. Council is to decide which of the acceptable tenders is the most advantageous to Council. It may also decline to accept any tender.
- 6. Regulation 19 requires Council to advise each tenderer is writing the result of Council's decision.

#### POLICY IMPLICATIONS

7. There are no policy implications relating to this item.

#### FINANCIAL IMPLICATIONS

- 8. \$60,000.00 has been allocated in the 2004/2005 budget for the purchase of this skid steer loader.
- 9. Should Council choose to purchase the recommended skid steer loader at a cost of \$43,281.00 (excluding. GST), this will result in an under expenditure of \$16,719.00 (excluding GST) on this item. These savings should be used to offset any other over expenditure within the capital plant purchases throughout the year.

#### STRATEGIC IMPLICATIONS

10. In the City of Albany's 2020 Plan Charting Our Course, the following Port of Call is identified:

#### Port of Call

Port systems and services designed to meet current and future needs.

#### Objective: .

To effectively and efficiently manage the City's transport infrastructure:

- To provide a high quality service;
- To meet community expectations;
- To minimise whole life costs;

#### **COMMENT/DISCUSSION**

11. A total of five specifications were issued. The following table summarizes three submissions received by the close of the tender period.

Tenderer	<b>Loader Offered</b>	<b>Total Price (exc. GST)</b>	Weighting
Jem Truck Sales	Bobcat S130	\$43,281.00	67
Westrac Equipment	Caterpillar 226BAC	\$51,950.00	55

#### WORKS & SERVICES REPORTS

Liftrite Toyota Toyota 4	SDK8 H \$56,250.00	47
--------------------------	--------------------	----

Item 13.3.4 continued

- 12. The Bobcat S130 represented the lowest nett cost to Council. The current Bobcat skid steer has proven itself to be operator friendly and reliable. Feed back from regular operators of the machine indicated that they were satisfied with the comfort, performance and manoeuvrability of this model of machine.
- 13. If Council accepts this recommendation, the existing attachments can be utilised on the replacement machine, as they will not be required on the machine being relocated to the MRF.

#### RECOMMENDATION

THAT Council award tender C04014 to Jem Truck Sales for the Supply & Delivery of the Bobcat S130 at a nett cost to Council of \$43,281.00 (excl GST).

Voting Requirement Simple Majority

# MOVED COUNCILLOR WOLFE SECONDED COUNCILLOR EMERY

THAT Council award tender C04014 to Jem Truck Sales for the Supply & Delivery of the Bobcat S130 at a nett cost to Council of \$43,281.00 (excl GST).

**MOTION CARRIED 13-0** 

#### WORKS & SERVICES REPORTS

#### 13.3.5 Contract C04009 - Purchase & Removal of Second Hand Timber

File/Ward : C04009 (All Wards)

Proposal/Issue : Purchase and Removal of Second Hand Timber

from Hanrahan Road Landfill Site.

Subject Land/Locality : Hanrahan Road Landfill Site

**Proponent** : N/A

Owner : N/A

**Reporting Officer(s)** : Manager City Services (S Massimini)

**Disclosure of Interest** : Nil

**Previous Reference** : Nil

**Summary Recommendation**: That Council accepts that no suitable tenders

were received.

**Bulletin Attachment** : Nil

**Locality Plan** : N/A

#### **BACKGROUND**

1. Council currently receives various types and quantities of timber at the Hanrahan Road Landfill Site from the public wishing to dispose of these materials. A stockpile has developed which will be required to be disposed of.

- 2. A request for tenders for the Purchase and Removal of Second Hand Timber was published in the West Australian on 30<sup>th</sup> June 2004 and the Albany Advertiser on 1<sup>st</sup> July 2004 and a copy in the Albany Extra on 2<sup>nd</sup> July 2004.
- 3. The tender documents included tender evaluation criteria using the weighted attribute method. This method scores the evaluation criteria and weights their importance to determine an overall point score for each tender. The criteria for this tender is documented below:

Criteria	% Weight
Cost	60
Relevant Skills and Experience	10
Safety Management	10
Reliability of Tenderer	20
Total	100

#### WORKS & SERVICES REPORTS

#### Item 13.3.5 continued

#### STATUTORY REQUIREMENTS

- 4. Regulation 11 of the Local Government (Functions and General) Regulations 1996 requires Council to publicly tender of the contract is, or is expected to be, more, or worth more, than \$50,000.
- 5. Regulation 18 of the Local Government (Functions and General) Regulations 1996 outlines a number of requirements relating to choice of tender. Council is to decide which of the acceptable tenders is the most advantageous to Council. It may also decline to accept any tender.
- 6. Regulation 19 requires Council to advise each tenderer in writing the result of Council's decision.

#### **POLICY IMPLICATIONS**

7. There are no policy implications relating to this item.

#### FINANCIAL IMPLICATIONS

8. Council receives income for the disposal of timber and masonry/building products to the Hanrahan Road Landfill Site at a rate of \$5.00 per tonne or part thereof. This charge is to cover the cost of stockpiling and managing the materials and to keep them out of landfill.

#### STRATEGIC IMPLICATIONS

9. In the City of Albany's 2020 Plan Charting Our Course, the following Port of Call is identified:

#### Port of Call

The continual development of Council services & facilities to meet the needs of all stakeholders

#### **Objective:**

To provide a clean, efficient and effective waste collection service.

#### **COMMENT/DISCUSSION**

- 10. Specifications were issued to three possible tenderers, with one non-conforming tender submissions received by the close of the tender period. The non-conforming tender failed to meet provisions relating to insurance and Occupational Health & Safety requirements.
- 11. Tenderers were required to submit a Price per Tonne for the removal of timber for reuse/recycling.

# ORDINARY COUNCIL MEETING MINUTES-21/09/04 \*\* REFER DISCLAIMER \*\* WORKS & SERVICES REPORTS

#### Item 13.3.5 continued

#### RECOMMENDATION

THAT Council: -

- i) not award any tender; and
- ii) make an addition to the budget schedule of fees and charges for timber removed from site, this shall be charged at \$55.00 per tonne and delegation to the C.E.O. to dispose of any salvageable timber as required.

Voting Requirement Absolute Majority

••••••

## MOVED COUNCILLOR JAMIESON SECONDED COUNCILLOR WEST

**THAT Council: -**

- i) not award any tender; and
- ii) delegate to the C.E.O to dispose of salvage timber from landfill at a charge of \$10.00 per tonne (in. GST) on an as is where is basis and the new charge to be advertised.

MOTION CARRIED 13-0 ABSOLUTE MAJORITY

#### WORKS & SERVICES REPORTS

#### - AMENDED RECOMMENDATION -

#### 13.3.5 Contract C04009 – Purchase & Removal of Second Hand Timber

In the initial recommendation the price was set at \$55.00 per tonne, later this was considered too high given the condition and type of the wood/timber products available.

#### RECOMMENDATION

THAT Council: -

- i). not award any tender; and
- ii) make an addition to the budget schedule of fees and charges for timber removed from site, this shall be charged at \$55.00 per tonne and delegation to the C.E.O. to dispose of any salvageable timber as required.

#### AMENDED RECOMMENDATION

**THAT Council: -**

- i) not award any tender; and
- ii) delegate to the C.E.O. to dispose of salvage timber from landfill at a charge of \$10 per tonne (inc. GST) on an as is where is basis and the new charge to be advertised.

Voting Requirement Absolute Majority
 •••••

#### WORKS & SERVICES REPORTS

#### 13.3.6 Contract C04012 Supply & Delivery of Global Positioning System

File/Ward : C04012 (All Wards)

Proposal/Issue : Supply & Delivery of Global Positioning

System

Subject Land/Locality : N/A

**Proponent** : N/A

Owner : N/A

**Reporting Officer(s)** : Assets Plan Coordinator (S Broad)

**Disclosure of Interest** : Nil

**Previous Reference** : Nil

**Summary Recommendation**: That Council accepts the tender C04012 offer

from Stadia Instruments for the Supply & Delivery of a Global Positioning System

Topcon GM 21080401

**Bulletin Attachment** : Nil

**Locality Plan** : N/A

#### **BACKGROUND**

1. The greater than anticipated cost for drainage survey work, identified from the calling of tenders in May/June 2004, together with the need to provide an efficient and reliable means of accurate in-house data collection for asset management purposes, resulted in the budget decision to purchase a Global Positioning System (GPS).

- 2. The requirement was for the GPS to be:
  - Accurate over a distance of at least 12 km from the base station,  $\pm$  10mm on the horizontal and  $\pm$  20mm on the vertical.
  - Lightweight, portable and with a battery life of at least 1 operational working day.
  - Reliable with good servicing support from the supplier.
  - Software compatible with the City of Albany asset management platform for ease of data transfer and for storage on the information technology system.

Investigations were carried out by the Asset Surveyor to develop a specification and tenders were called.

#### ORDINARY COUNCIL MEETING MINUTES-21/09/04

### \*\* REFER DISCLAIMER \*\* WORKS & SERVICES REPORTS

#### Item 13.3.6 continued

- 3. Request for tenders for the supply and delivery of the GPS was published in the West Australian on the 17<sup>th</sup> August 2004 and the Albany Advertiser on 5<sup>th</sup> August 2004 with a copy in the Albany Extra on the 6<sup>th</sup> August 2004.
- 4. The tender documents included tender evaluation criteria using the weighted attribute method. This method scores the evaluation criteria and weighted their importance to determine a point score for each tender. The criteria and weighting used to assess tender submissions are below.

Criteria	% Weight
Cost	35
Performance & Reliability	35
Relevant skills & experience of tenderer	10
Training and Support	20

#### STATUTORY REQUIREMENTS

- 5. Regulation 11 of the Local Government (Functions and General) Regulations 1996 requires Council to publicly tender if the contract is, or is expected to be, more, or worth more, than \$50,000.
- 6. Regulation 18 of the Local Government (Functions and General) Regulations 1996 outlines a number of requirements relating to choice of tender. Council is to decide which of the acceptable tenders is the most advantageous to Council. It may also decline to accept any tender.

#### **POLICY IMPLICATIONS**

7. There are no policy implications relating to this item.

#### FINANCIAL IMPLICATIONS

8. Purchase of the Global Positioning System as included in the 2004/2005 budget at \$65,000.

#### STRATEGIC IMPLICATIONS

9. In the City of Albany's 2020 Plan Charting Our Course, the following Port of Call is identified:

#### Port of Call

Transport systems & services designed to meet current & future needs.

#### **Objective:**

To plan Albany's transport infrastructure to meet future needs complimentary to the City's form and sense of place.

#### WORKS & SERVICES REPORTS

#### Item 13.3.6 continued

#### **COMMENT/DISCUSSION**

- 10. The tender specification detailed requirements and invited the submission of prices for supply of a Global Positioning System, which satisfied the criteria. Tenderers were also invited to submit alternative tenders if they so wished.
- 11. Fourteen specifications were issued, with five submissions received by the close of the tender period. Of the submissions, none were from local suppliers.
- 12. A panel of four officers carried out the evaluation. The following table summarizes the submissions received.

Tenderer	Price	Performance & Reliability Score	Relevant Skills & Experience	Training & Support Score	Price Weighting Score	Total Score after Evaluation
Associated	\$45,537.60	70	Score 50	80	350	550
Instrumentation	ψ+3,337.00	70	30	00	330	330
CR Kennedy &	\$50,000.00	175	50	80	261	566
Co						
Stadia	\$61,600.00	245	50	160	198	653
Instruments						
	\$64,460.00	280	50	80	170	580
Micronics						
Haefeli-Lysnar	\$82,445.00	105	50	120	0	275

- 13. The GPS offered by Stadia Instruments rated competitively across all criteria. It is compatible with current software used by the City of Albany and the information technology network. The equipment is portable, user friendly and does not require a backpack which complements compliance with Occupational Health and Safety requirements for the use of safety vests.
- 14. In addition to the normal 12 month warranty, Stadia Instruments offered to supply replacement hire equipment free of charge should warranty problems occur. Beyond the warranty period, backup equipment will be supplied at half the normal hire rate.
- 15. Training offered by Stadia Instruments will consist of a full working week in Albany to set up the equipment and train the necessary personnel. Stadia will also provide ongoing support via phone or email at no charge.

#### RECOMMENDATION

THAT Council accepts the tender CO4012 offer from Stadia Instruments from the supply and delivery of a Global Positioning System GM21080401 for \$61,600.

	Voting	Requ	ıiremei	ıt Si	mple	Ma <sub>q</sub>	jori	ity
•••••	• • • • • • • •	• • • • • •	• • • • • • •	• • • •	• • • • •		• • • •	. <b></b>

# ORDINARY COUNCIL MEETING MINUTES-21/09/04 \*\* REFER DISCLAIMER \*\* WORKS & SERVICES REPORTS

# MOVED COUNCILLOR DEMARTEAU SECONDED COUNCILLOR JAMIESON

THAT Council accepts the tender CO4012 offer from Stadia Instruments from the supply and delivery of a Global Positioning System GM21080401 for \$61,600.

#### **MOTION CARRIED 13-0**

The Executive Director Works and Services informed Council of the typographical error in the table in the comment/discussion section and the correct price of \$45,537.60 for Associated Instrumentation has been made in these minutes.

# ORDINARY COUNCIL MEETING MINUTES-21/09/04 \*\* REFER DISCLAIMER \*\* WORKS & SERVICES REPORTS

# WORKS & SERVICES REPORTS 13.4 AIRPORT MANAGEMENT

#### 13.5 RESERVES PLANNING & MANAGEMENT

Nil.

Nil.

### 13.6 WORKS & SERVICES COMMITTEES

Nil.



# **REPORTS**

#### GENERAL MANAGEMENT SERVICES REPORTS

#### 14.1 STRATEGIC DEVELOPMENT

#### 14.1.1 Sale of Surplus Land

File/Ward : PRO 138 (All Wards)

Proposal/Issue : Disposal of Surplus Land

**Subject Land/Locality**: Various

**Proponent** : N/A

Owner : City of Albany

**Reporting Officer(s)**: Project/Admin Officer(W Parker) and

Manager – Finance (S Goodman)

**Disclosure of Interest** : Nil

**Previous Reference** : Nil

**Summary Recommendation**: That Council authorise the sale of up to 9

properties in 2004/05

**Bulletin Attachment** : Nil

Locality Plan : Nil

#### **BACKGROUND**

1. The adopted 2004/05 Budget included revenue of \$ 1 million from the sale of surplus land to fund Asset Masterplans. It is now proposed to identify land to be offered for sale to achieve the necessary revenue prior to 30<sup>th</sup> June 2005.

#### STATUTORY REQUIREMENTS

2. Section 3.58 of the Local Government Act 1995 – "Disposing of Property" requires that Council dispose of property to the highest bidder at public auction, or by public tender to the person making the most acceptable tender, or by some other method after giving Statewide public notice of the proposed disposition.

#### POLICY IMPLICATIONS

3. There are no policy implications relating to this item.

#### FINANCIAL IMPLICATIONS

4. Sale of surplus land is necessary to partially fund the Asset Masterplan expenditure for the year.

#### GENERAL MANAGEMENT SERVICES REPORTS

Item 14.1.1 continued.

#### STRATEGIC IMPLICATIONS

5. In the City of Albany's 2020 – Charting Our Course, the following Ports of Call are identified:

"The continual development of Council services and facilities to meet the needs of all stakeholders"

#### **COMMENT/DISCUSSION**

6. The blocks of land proposed for sale have been selected on the basis of current appropriate zoning and the ability to clear them prior to 30<sup>th</sup> June 2005. Properties which require rezoning, or may be subject to a future subdivision decision have been excluded. The proposed property sales are:

Assessment #	Address	Zoning	Note
A73695	11 Kitson St, Gledhow	Industrial	1
A160111	60 Regent St, Gledhow	Residential	
A138003	29-31 Cockburn Rd, Mira Mar	Multiple	
A136982	11-23 Vancouver St, Albany	Residential –special	
		Site 5	
A134091	132 North Rd, Yakamia	Future Urban	1
A134122	134 North Rd, Yakamia	Future Urban	1
A134154	136 North Rd, Yakamia	Future Urban	1
A134186	138 North Rd, Yakamia	Future Urban	1
A141222	47-55 Cockburn Rd, Mira Mar	Residential	2

#### Notes:

- a) May be sold individually or in combination. Zoning for North Road blocks as per the Yakamia Structure Plan.
- b) Will require a caveat to ensure that the buyer installs suitable underground drainage.
- 7. The estimated sales value for the above properties exceeds the total requirement as per the 2004/05 budget to allow for the eventuality that not all properties will be sold prior to 30<sup>th</sup> June 2005.

<sup>&</sup>quot;Quality parks, gardens and reserves maintaining their feature status"

<sup>&</sup>quot;Outstanding municipal and privately owned heritage assets"

<sup>&</sup>quot;Transport systems and services designed to meet current and future needs"

#### GENERAL MANAGEMENT SERVICES REPORTS

#### Item 14.1.1 continued.

- 8. Expressions of interest will be sought from local real estate agents for the marketing of the properties and the conducting of an auction in late November or early December 2004. Reserves for the auction would be set at a level no less that the most recent valuations. If the City's revenue requirement is not satisfied at the auction due to properties being passed in, other methods would be used to sell one or more of the remaining blocks. To allow the auction to be carried out prior to Christmas, it is proposed that the Chief Executive Officer be given delegated authority to award a tender to the successful real estate agent.
- 9. If the auction results in net proceeds in excess of the City's 04/05 revenue requirement, any surplus funds would be transferred to reserves to assist in funding the 05/06 asset management program.

#### RECOMMENDATION

#### THAT Council:

i) authorise the sale of the following properties:

Assessment #	Address
A73695	11 Kitson St, Gledhow
A160111	60 Regent St, Gledhow
A138003	29-31 Cockburn Rd, Mira Mar
A136982	11-23 Vancouver St, Albany
A134091	132 North Rd , Yakamia
A134122	134 North Rd, Yakamia
A134154	136 North Rd, Yakamia
A134186	138 North Rd , Yakamia
A141222	47-55 Cockburn Rd, Mira Mar

- ii) give the Chief Executive Officer delegated authority to award a tender for marketing /auctioning the properties; and
- agree that in the event of net sales proceeds exceeding the 2004/05 budget allowance, any surplus funds be transferred to a reserve to assist in funding the 2005/06 asset management program.

Voting Requirement Absolute Majority

# MOVED COUNCILLOR EVANS SECONDED COUNCILLOR PAVER

#### **THAT Council:**

i) authorise the sale of the following properties:

Assessment #	Address
--------------	---------

#### GENERAL MANAGEMENT SERVICES REPORTS

A73695	11 Kitson St , Gledhow
A160111	60 Regent St, Gledhow
A138003	29-31 Cockburn Rd, Mira Mar
A136982	11-23 Vancouver St, Albany
A134091	132 North Rd , Yakamia
A134122	134 North Rd , Yakamia
A134154	136 North Rd , Yakamia
A134186	138 North Rd , Yakamia
A141222	47-55 Cockburn Rd, Mira Mar

- ii) give the Chief Executive Officer delegated authority to award a tender for marketing /auctioning the properties; and
- iii) agree that in the event of net sales proceeds exceeding the 2004/05 budget allowance, any surplus funds be transferred to a reserve to assist in funding the 2005/06 asset management program.

MOTION CARRIED 13-0 ABSOLUTE MAJORITY

#### ORDINARY COUNCIL MEETING AGENDA – 21/09/04 \*\*REFER DISCLAIMER\*\* GENERAL MANAGEMENT SERVICES REPORTS

# 14.2 ORGANISATIONAL DEVELOPMENT

#### 14.3 ECONOMIC DEVELOPMENT

Nil.

Nil.

#### 14.4 GENERAL MANAGEMENT SERVICES COMMITTEES

Nil.