

- 01) NATIONAL ANZAC CENTRE
- 02 SUBMARINERS MEMORIAL
- 02) SUBMARINERS MEMORIA AMPHITHEATRE +
- 0 10 20 40m
- (03) OUTDOOR EDUCATIONAL SPACE
- 04) NATURE PLAYGROUND
- (05) CONVOY WALK
- (06) CARPARK UPGRADE

PRINCESS ROYAL FORTRESS

A PLAN TO CONSERVE + ENHANCE + CREATE AN ENDURING LEGACY



CARPARK + TRAFFIC CIRCULATION

Reconfiguration of vehicle access, drop off and parking to provide better accessibility to Princess Royal Fortress and National Anzac Centre.

Enhance the historical setting with restricted parking (buses and disabled) on the Parade Ground and interpreting the original configuration of the historical parade ground.



VISITOR AMENITIES

Build upon recent infrastructure upgrades to support site activation and improve visitor experiences. Additional facilities would include shelters, picnic facilities, toilets, footpath connections, lighting, seating, drink fountains and bike racks.

Provide a central way-finding and orientation point at the entry to Princess Royal Fortress that could be accentuated with artwork.



SUBMARINERS MEMORIAL AMPHITHEATRE

In 1942, with the rapid advance of the Japanese forces, Albany and Fremantle were chosen as major US submarine bases for the protection and maintenance of the US submarines throughout WWII. A memorial dedicated to all those who lost their lives in submarine warfare is based adjacent to the National Anzac Centre with a memorial service held here each year.

Currently the space has poor accessibility and a poor outlook. There is potential for an enhanced setting, infrastructure services and landscape.





ADAPTIVE REUSE OF BUILDINGS

Adaptive reuse of the Forts buildings to optimise use and participation. For example indoor designated educational spaces, cafe opportunities.

Strategically plan for future expansion of improved visitor amenities and removal of non-significant buildings





- 01 NATIONAL ANZAC CENTRE
- (02) GARRISON RESTAURANT
- 03 GATHERING + PICNIC AREA
- 04) CAR PARK + PARADE GROUND
- 05) TOILETS
- 06 GUARD HOUSE
- 07 FORTS STORE- POTENTIAL TO REFURBISH HERITAGE BUILDING AS A COFFEE OUTLET

- BARRACKS BUILDING POTENTIAL **BUILDING EXTENSION** OPTION - LOCATED OVER AND INCORPORATED WITH HISTORIC **BUILDING FOOTINGS**
- CARLYLES FUNCTION CENTRE -POTENTIAL TO REFURBISH HERITAGE BUILDING TO INCLUDE A COFFEE OUTLET
- NEW BUILDING LOCATED OVER AND INCORPORATED WITH HISTORIC BUILDING FOOTINGS
- MARRIED QUARTERS POTENTIAL TO REFURBISH HERITAGE BUILDING AS A COFFEE OUTLET

PRINCESS ROYAL FORTRESS: BUILDING EXTENSION OR REFURBISHMENT

A PLAN TO CONSERVE + ENHANCE + CREATE AN ENDURING LEGACY

DRAFT

CONCEPT PLAN ONLY, SUBJECT TO DETAIL DESIGN



FORTS STORE BUILDING REFURBISHMENT

BENEFITS + OPPORTUNITIES

- Multi purpose facility for administration, education and research, public amenities such as toilets and coffee operation
- Central location

CONSIDERATIONS

- Heritage implications
- Relocation of existing gift shop



CARLYLES FUNCTION CENTRE BUILDING REFURBISHMENT

BENEFITS + OPPORTUNITIES

- Multi purpose facility cafe and function centre
- Location is not central and easily accessible as a cafe and quick takeaway coffee option



BUILDING EXTENSION

BENEFITS + OPPORTUNITIES

- Multi purpose facility for administration, education and research, public amenities such as toilets and coffee operation
- Opportunity to incorporate and interpret the original heritage building footings

CONSIDERATIONS

• Heritage implications





OVERVIEW

The National Anzac Centre is a self-financed facility with revenue from entry fees financing the operations and maintenance budgets of the Centre, as well as the other adjacent attractions within Princess Royal Fortress.

Construction of the National Anzac Centre was financed by the State and Federal Government in 2014, but is owned and run by the City of Albany. The National Anzac Centre is considered a national asset with features that rival our sister museums across the country.


In 2019 the National Anzac Centre marked 5 years of successful operation. With over 346,000 tickets sold plus more visitors to the heritage precinct to date.



NATIONAL ANZAC CENTRE

A PLAN TO CONSERVE + ENHANCE + CREATE AN ENDURING LEGACY





Continue to provide and build engaging visitor experience by taking a strategic and dynamic approach to museum collection and display material, in order to repeat visitation and maintain contemporary relevance of the museum.

Renew, refresh and improve the National Anzac Centre to ensure interpretive experiences remain relevant, engaging and consistently high quality.



Phase One

- Loan renewals
- Viewing hall upgrades blinds, painting and new wall interpretive panels and show case display
- Convoy table rebuild and relocation to the Viewing Hall
- Conversion of the Convoy Room into a theatrette/temporary exhibition gallery - creating a dual-purpose screening room (for content with audio-track) and a larger exhibition space.



New inoperative panels installed

- Curation of new content
- Curation of temporary exhibitions

Phase Two

- Audio commentary and enhanced iPad experience in the Viewing Hall
- All abilities accessibility to the Reflection Pool in the Remembrance Gallery

DRAFTCONCEPT PLAN ONLY, SUBJECT TO DETAIL DESIGN



PARTNERSHIPS

Develop and implement cross-promotional strategies in partnership with the WA Museum to manage NAC cultural and commemorative assets.

Albany





- (01) NATIONAL ANZAC CENTRE
- 02) SUBMARINERS MEMORIAL AMPHITHEATRE
- 03 ELEVATED HERITAGE WALKWAY
- 04) GUN EMPLACEMENT
- 05 CONVOY LOOKOUT
- (06) CONVOY WALK

DRAFT

07) NATURE PLAYGROUND + MARITIME GUNS

CONCEPT PLAN ONLY, SUBJECT TO DETAIL DESIGN

IRRERUP HERITAGE DISCOVERY WALK

A PLAN TO CONSERVE + ENHANCE + CREATE AN ENDURING LEGACY



GUN EMPLACEMENTS

Facility upgrades, balustrade and formalised pathways improve the safety, enjoyment and interpretation of these 'hidden treasures' of the Forts guns and tunnel complex. Accessible via the Convoy Walkway and elevated heritage walkway.



HERITAGE DISCOVERY WALK

An iconic all accessible heritage walkway to the summit of Mt Adelaide (Irrerup), linking historic assets and attractions within the Princess Royal Fortress precinct, offering stunning vies and vistas, a bushland experience. The walkway will create an easy and accessible visitor loop, which could be tour guided, connecting major points of interest; National Anzac Centre forecourt and lawn area, submariners amphitheater, naval guns display, through native bushland to the underground magazine store and gun emplacements, then up to the summit flagstaff and lookout, travelling back down convoy walk past Forts galleries and exhibitions to the parade ground.



visitors and locals alike.



Surrounding granite outcrops are important Aboriginal ceremonial grounds, and

the jarrah, marri and yate bushland hold significant aesthetic value. The precinct

is the honeypot, the orientation, the microcosm of all that the mounts offer to

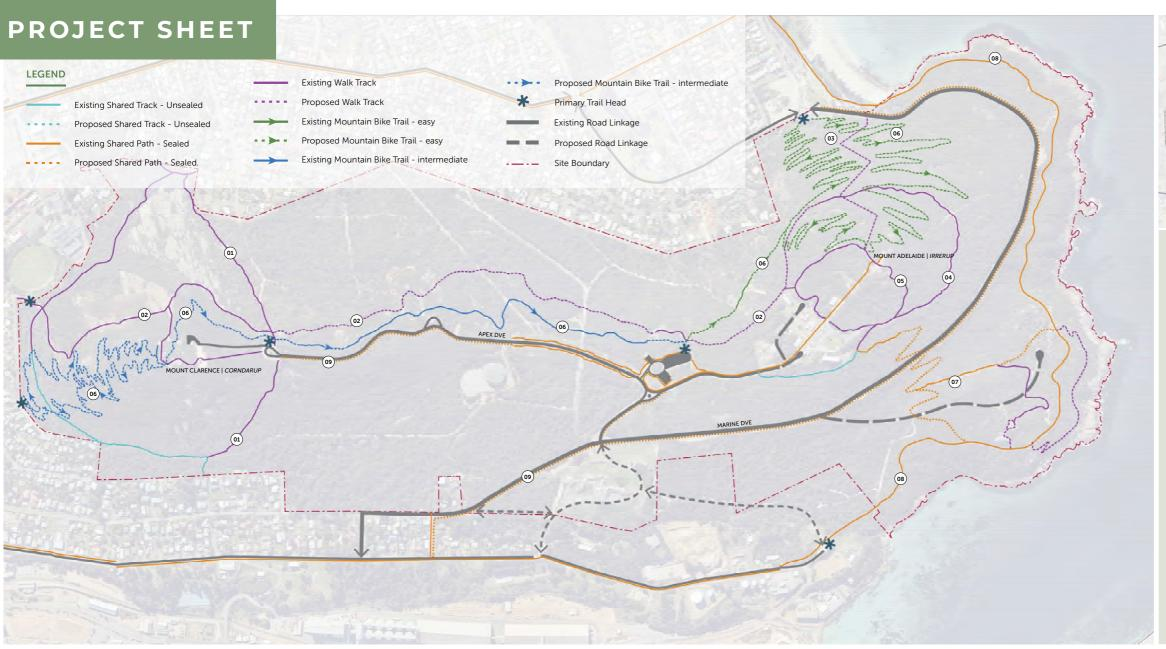
of the historic Forts precinct, providing new vistas, points of appreciation and interpretation of the Princess Royal Harbour, King George Sound and remnant forts heritage.





Creating a memorable elevated walkway experience through the tree canopy

Albany





TRAIL CLOSURE + REHABILITATION PLAN

TRAIL TYPE	Total Trail (length m)	Existing Trail (length m)	Proposed Trail (length m)
Walk Trail	6,456	3,877	2,579
Mountain Bike Trail Easy (Green)	6,410	77	6,333
Mountain Bike Trail Intermediate (Blue)	5,188	1,111	4,077
Dual Use Sealed Trail	2,065	949	1,116
TOTAL	20,119	6,014	14,105

- (01) MT CLARENCE (CORNDARUP) NATURE TRAIL
- (02) GRANITE LINK WALK TRAIL
- (03) IRRERUP LADDER
- 04) MT ADELAIDE (IRRERUP) NATURE WALK TRAIL
- (05) MT ADELAIDE (IRRERUP) DISCOVERY WALK TRAIL
- (06) MOUNTS MOUNTAIN BIKE LINK TRAIL
- (07) MOUNTS BOTANIC LINK TRAIL
- 08) PORT TO POINT COASTAL TRAIL
- (09) ALBANY WATERFRONT TO MT CLARENCE SEALED PATH

NOTE: ALL FIRE BREAKS WILL REMAIN AS SHARED USE CONNECTORS



DRAFT CONCEPT PLAN ONLY, SUBJECT TO DETAIL DESIGN



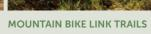
ICONIC TRAIL NETWORK

A PLAN TO CONSERVE + ENHANCE + CREATE AN ENDURING LEGACY



ICONIC TRAIL NETWORK





A single-use link MTB link trail network through Mt Clarence (Corndarup) + Mt Adelaide (Irrerup) connecting surrounding precincts of Middleton Beach, City Centre and Waterfront and linking geographical features to provide fun and



WALK LINK TRAILS

Single use link trails for walkers along the northern slope of the ridge, connecting Mt Clarence (Corndarup) + Mt Adelaide (Irrerup) nature trails. The link between Mt Adelaide + Middleton Beach will include a steep climb and is an opportunity to provide a unique natural and recreational experience (similar to Perth's 'Jacobs Ladder'), with steps, landings and panoramic views.



DRIVE TRAILS

Clear and legible, well sign posted road network with designated turn-around, drop-off and parking areas at key destinations. Marine drive offers panoramic views with potential to upgrade lookout nodes. Key areas of potential are linkages to Port cottages area and also to access down to Lower Plantagenet Battery area.

the city, and catering to a range of different trail users, styles, levels of difficulty and experience (active, passive, heritage, nature) - whilst ensuring the protection challenging experiences. The trails will cater for beginner to intermediate riders. of the sites' environmental, cultural and heritage values.

Development of a balanced, site responsive trail network system (walkers and

riders) - linking major destinations, neighbourhoods and activity nodes within









THE MOUNTS COASTAL TRAIL

A PLAN TO CONSERVE + ENHANCE + CREATE AN ENDURING LEGACY

DRAFT
CONCEPT PLAN ONLY, SUBJECT TO DETAIL DESIGN





DEVELOPMENT POTENTIAL

With the rich layers of Indigenous, settlement, maritime and war history set against the unique coastal natural environmental assets, the coastal trail has untapped development potential to become a world-class cultural tourism destination. An immersive dual use walk connecting key precincts from Albany City Centre through the Mounts parkland to Middleton Beach and Emu Point linking sites of natural, cultural and historical significance.



CONNECTING HERITAGE SITES

The Coastal Trail will enhance Albany's coastal precinct which is currently home to various significant landmarks including; King George Sound, Albany Port, Lawley Park, Lower Plantagenet Battery, rifle range and gun emplacements, Ataturk Channel and monument, Point King lighthouse and Baudin memorial, as well as linking in with the National Anzac Centre and the proposed botanic garden displays, through to King George Sound and Ellen Cove jetty.



INTERPRETATION + STORY TELLING

Interpretation around key themes based around: Our Community, Our Culture, Significance of Place, Our Heritage and Our Environment. Continue to roll out a consistent, clear and legible brand and way-finding system so that visitors are able to easily navigate and interpret locations and learn stories in a diverse network of activities and locations.



SCULPTURES BY THE SEA

There is potential to enhance this coastal trail with a curated collection of three dimensional artworks, articulating the exhilarating and untamed identity existent in its landscape and coastline. The objective will be to implement a high-quality international sculpture trail, increasing cultural understanding, driving visitation, generating economic benefits and activating Albany's parks, beaches and public spaces. The coastal trail is an opportunity for Albany to display a permanent public art experience unlike anywhere else and offers a catalyst for West Australia's artistic and cultural capital.

Image Credit: Shifting Horizons, April Pine, Sculptures by the Sea Bondi 2018



BOTANIC LINK: RECONNECTING UPPER + LOWER FORTS

A PLAN TO CONSERVE + ENHANCE + CREATE AN ENDURING LEGACY



HERITAGE SIGNIFICANCE

The Princess Royal Fortress (opened in 1893) is a valued local asset of national historical significance, with significant potential to expand and improve the experience of the National Anzac Centre and Mounts community precinct - by recognising the cultural and historical significance of the place, focusing on the continued discovery, interpretation and improved visibility of unique stories, people and places.



RE-CONNECT + RESTORE

Physically re-connect upper Princess Royal Fortress and lower Plantagenet Battery sites through trails and interpretive reveals of hidden sites and history. Restore and interpret original batteries and landscape settings (including gun emplacements, magazines, shell stores and bunkers). Target appeal and participation of different user groups / generations through the adaption of heritage assets and development of more relevant and engaging conent and experiences.



BOTANIC LINK

Inspiring, informing, living research centre, connecting people with the local flora and fauna. The Mounts Botanic Link celebrates the spectacular, unique and diverse flora and fauna of the Albany south coast region and is envisioned to be part of the worldwide network of botanic gardens committed to plant conservation. The natural landscape will be displayed for the enjoyment and education of visitors and can be used for research into plant classification and biology. The Gardens can also cultivate plants threatened in the wild.



DRAFT

CONCEPT PLAN ONLY, SUBJECT TO DETAIL DESIGN

An iconic architectural pedestrian overpass at the intersection of the Botanic Garden link walkway and Marine Drive, marking the historic re-connection of



the upper and lower Forts precincts.

Precedent image: Webb Bridge, Denton Corker Marshall and Robert Owen, Docklands Melbourne

Precedent image: Vancouver Land Bridge, Jones & Jones Architecture





- (01) TRAILHEAD AT MIDDLETON BEACH
- (02) MARINE DVE OVERPASS
- (03) LOOKOUT PLATFORMS
- (04) IRRERUP LADDER (830m)
- (05) CONVOY LOOKOUT
- 06 GUN EMPLACEMENTS
- CONVOY WALK + PRINCESS ROYAL FORTRESS

MOUNT ADELAIDE IRRERUP LADDER

A PLAN TO CONSERVE + ENHANCE + CREATE AN ENDURING LEGACY



HEALTHY ACTIVE COMMUNITY

The project will improve the social well-being and interaction of the regional community and foster positive cultural outcomes with a strong sense of place.



ENVIRONMENTAL SUSTAINABILITY

Protection and conservation of the fragile granite ecosystems by elevating the steps over granite outcrops and avoiding sites with critical flora. Home to more native plants than Perth's Kings Park, the bushland is largest precinct on the mounts. There are distinctive and localised Albany coastal headland vegetation on the mounts, dominated by low woodlands, forest and thickets, and then the diverse granite outcrop vegetation layers, all responding to differential soil depth and moisture.









TRAIL-HEAD, SHELTER + WAY-FINDING

A trail-head located at the base of Mt Adelaide in Middleton Beach will be the gateway to the Mounts link trails including the Irrerup Ladder. The shelter will display way-finding and interpretation of the site.

The existing Convoy Lookout on Mt Adelaide will form the summit trail head and the start of the Irrerup ladder descent.

Precedent image: Jacob's Ladder, Kings Park Escarpment, Perth WA

The Irrerup Ladder forms the final link in the single use link trail for walkers

The link between Mt Adelaide + Middleton Beach will include a steep climb

and is an opportunity to provide a unique natural and recreational experience

(similar to Perth's 'Jacob's Ladder'), with steps, landings and panoramic views.

along the northern slope of the ridge, connecting Mt Clarence (Corndarup) +

IRRERUP LADDER

Mt Adelaide (Irrerup) nature trails.

Precedent image: City of Rockingham

Precedent image: Heathcote Reserve, Applecross WA, Landmark Access Structures

Precedent image: Easet Point Park Pavilions, Lake Ontario by Plant Architects





- (01) WATERFRONT TO MOUNTS
- 02 SUMMIT TO SUMMIT LINK PATH
- (03) MARINE DRIVE ROUNDABOUT
- 04) MARINE DRIVE CYCLE PATH
- 05 MARINE DRIVE LOOKOUT
- (06) MT CLARENCE SUMMIT, PADRE WHITE LOOKOUT
- 07 DESERT MOUNTED CORPS **MEMORIAL**
- (08) CARPARK, TRAIL HEAD

- (10) CARPARK, TRAIL HEAD
- PRINCESS ROYAL FORTRESS
- (12) NATIONAL ANZAC CENTRE MT ADELAIDE SUMMIT,
- CONVOY LOOKOUT **IIIII** EXISTING SEALED SHARED PATH
- PROPOSED SEALED SHARED PATH PROPOSED ASPHALT CYCLE PATH

SHARED PATH LINKS: WATERFRONT - MOUNTS - MIDDLETON BEACH

A PLAN TO CONSERVE + ENHANCE + CREATE AN ENDURING LEGACY









SAFE CONNECTIONS + TOURISM INFRASTRUCTURE

A priority in delivering the Mounts iconic trail network will be the creation of safe and accessible connections from the Albany Waterfront, City Centre and Middleton Beach up to Princess Royal Fortress on Mt Adelaide and the Desert Mounted Corps Memorial on Mt Clarence. The link paths will provide critical links betwen major destinations, neighbourhoods and activity nodes and promote formal recreation and tourism utilisation of the trails and assets within the Mounts Precinct. The Port of Albany has become a regular stop over for cruise ships and there is an urgent need to enhance the visitor experience by improving pedestrian infrastructure and wayfinding from the cruise ship berth.



Formalise the intersection of Burgoyne Rd, Forts Rd and Marine Dve with a roundabout at the intersection and entry statement for the Mounts Precinct. A cycle path along the length of Marine Dve will provide a safe cycle connection from Middleton Beach to the Mounts and City Centre, alleviating pressure of higher speed cyclists currently utilising the Port to Point Coastal Trail. A major refresh of the popular but aging Marine Dve Lookout and parking facility to create a more accessible, informative and dramatic experience, enhancing coastal views and interpretive opportunities over King George Sound, and improving connections to coastal trails and parkland.

WATERFRONT TO MOUNTS LINK PATH


An extension of the sealed path along Burgoyne Road and Forts Road providing an accessible path from the Albany Waterfront up to Princess Royal Fortress. Besides providing a link for residents and visitors to the CBD, this path is seen as critical to providing a safe link for Cruise Ship visitors to the National Anzac Centre and Mounts precinct.



SUMMIT TO SUMMIT LINK PATH

An extension of the sealed path along Apex Drive providing an accessible path between the Avenue of Honour and Desert Mounted Corps Memorial. The path extension will create a continuous pedestrian link from the Mt Clarence summit to the Mt Adelaide summit. This path is particularly important to ensure that walkers are not forced onto dedicated Bike Trails in the Mounts precinct.

PROJECT SHEET



LEARNING, DISCOVERY + STORIES

A PLAN TO CONSERVE + ENHANCE + CREATE AN ENDURING LEGACY



ENVIRONMENT CENTRE

A network of linked educational spaces and experiences supporting the discovery of the site's rich nature, culture and history. New designated indoor and outdoor spaces and facilities, and the adaptive reuse of existing Forts buildings, will be tailored to support school groups, guided tours and storytelling events, and connected to related traffic, parking and pedestrian upgrades.



LEARNING + EDUCATION

Engage the next generation and facilitate a better understanding of the site and region through leading research, education and interpretation – increasing the potential for the discovery and interpretation of natural environment and rich layers of history, through protecting and enhancing natural assets; facilities and built fabric; collections and displays; stories and memories.



INTERPRETATION

Site-wide interpretation strategy connecting stories, interpreting information, connecting view lines to adjacent precincts and neighborhoods, key themes based around: Our Community, Our Culture, Significance of Place, Our Heritage and Our Environment.

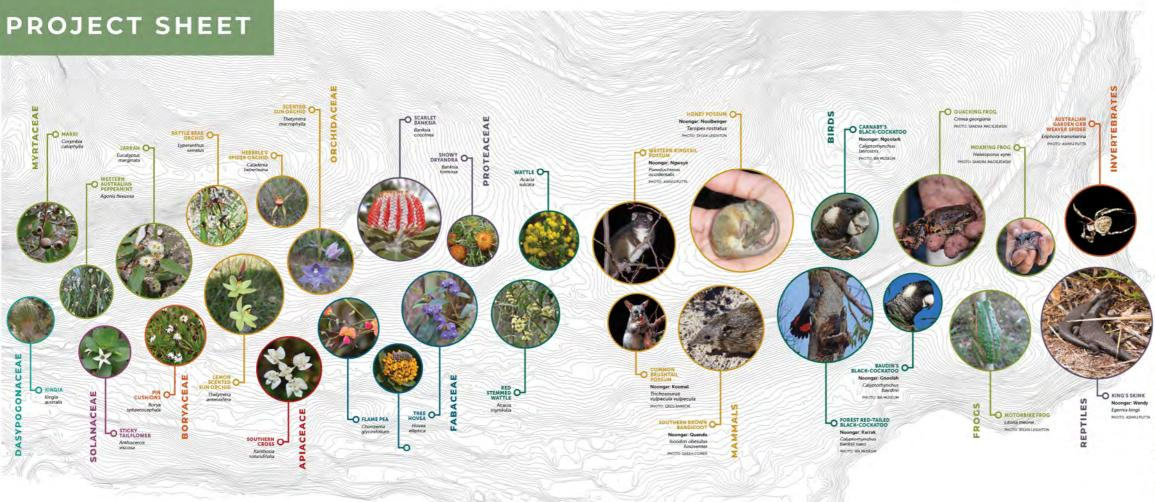


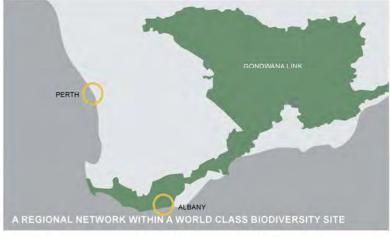


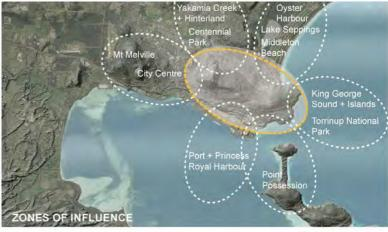


NATURE PLAYGROUND

Development of a place to play and promote nature based activities, located at Princess Royal Fortress in the area of the existing maritime gun artefacts and native bushland.







WESTERN AUSTRALIA'S 1ST REGIONAL BOTANIC GARDEN

A PLAN TO CONSERVE + ENHANCE + CREATE AN ENDURING LEGACY









Botanic gardens are crucial in the educate of horticulture and landscaping, plants and biological communities, and raising community awareness about biodiversity and plant conservation. The Mounts Botanic Garden is located within one of the world's most bio-diverse and botanically important hot spots. Key objectives are to:

- Conserve and enhance natural bushland and rare granite outcrop environments aligned with best practice natural reserve management.
- Strategically implement key nodes of visitor infrastructure to support local community and major events, including a tourist and education hub, a
- network of iconic link trails and lookouts, high quality public spaces and display gardens, glass houses, plant nursery facilities and visitor facilities.
- Ensure best practice future management promoting sustainable practices and value systems for caring for country, completing the biological inventory, researching the major threatening processes and monitoring and taking appropriate action to conserve those species and communities most at risk.



DISPLAY GARDENS

Collect, display and interpret the botanical riches of the Great Southern in the grounds of the National Anzac Centre, Princess Royal Forts, and upper Botanic Link precinct descending to the Coastal Trail. The gardens seek to create a living collection and memorable experience of our world class biodiversity.

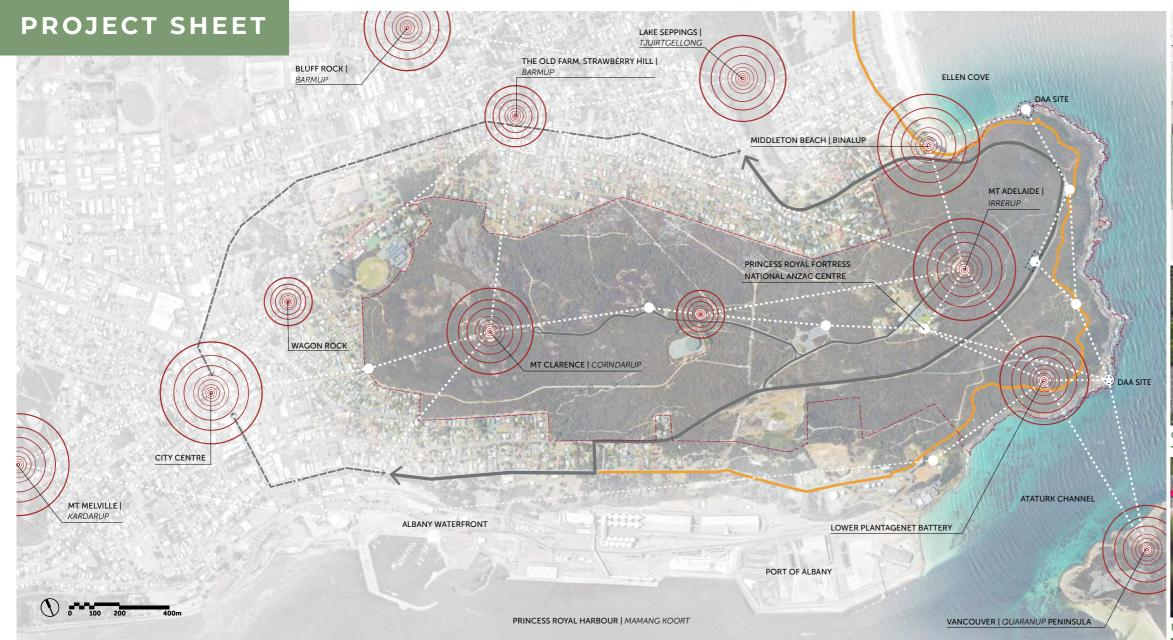


RESEARCH FACILITY + INFRASTRUCTURE

Consolidate a node of site infrastructure through adaptive reuse and new construction to support the working operations, research and management functions of the Bushland Botanic Gardens, including visitor hub, glasshouse, plant nursery and storage facilities.

Image Credit: Kings Park Botanic Garden Festival, Tourism Australia

Precedent image: idA Greenhouse, Grueningen Switzerland







OUTDOOR GATHERING SPACES




NOONGAR MENANG: ABOUT COUNTRY

A PLAN TO CONSERVE + ENHANCE + CREATE AN ENDURING LEGACY

DRAFT CONCEPT PLAN ONLY, SUBJECT TO DETAIL DESIGN





RECOGNISING NOONGAR MENANG CULTURE

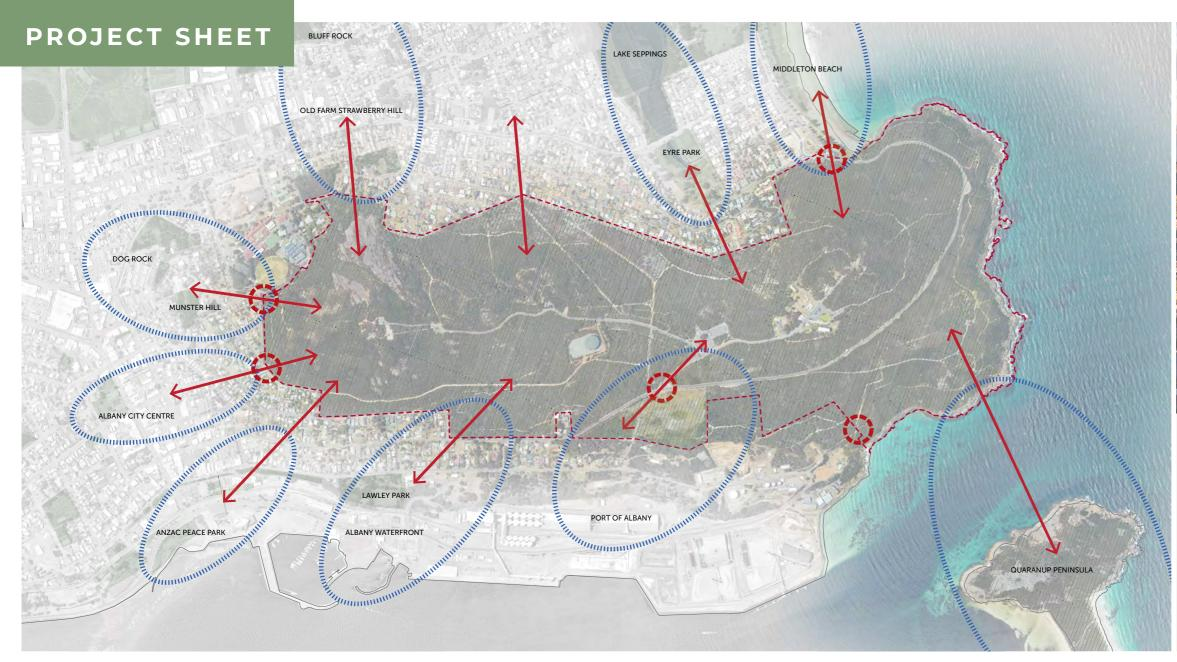
Explore and develop opportunities for how public art, storytelling and interpretation can act as a mechanism for cultural exchange, creative expression and place enhancement and creates new layers of narrative and substance to the locality, while cherishing and showcasing the existing qualities and character of the place.


THE DALE PANORAMA (ACTUAL SIZE 3.0M)

In 1833, a young army officer, Lieutenant Robert Dale visited Albany, when he sketched a sweeping panorama of the landscape from the summit of Mt Clarence and subsequently printed in London the following year (1834). The Dale Panorama, while not the earliest image of the town, is certainly the most far-reaching and comprehensive pictorial summary of life just after European settlement. It is also an evocative portrayal of European-Menang relationships which gave rise to the description of Albany as the 'Friendly Frontier'. In the foreground, Dale painted details of the native flora, so foreign to English eyes. Much of his drawing was botanically accurate, although many of the plants are no longer evident on Mt Clarence. The sightlines glimpsed in the original Dale Panorama can still be traced today.

BOTANIC GARDENS + DUAL-NAMING OF PLACES

The artwork has inspired a cultural overlay which underpins the botanic gardens: an imperative to tell the story of Albany from different perspectives. The trails through the Mounts Botanic Gardens is the equivalent of walking a modern-day Dale Panorama that shows Albany as it is today. Botanic Gardens also make important contributions toward cultural exchange and storytelling with the opportunity to help recognise Menang Noongar culture as central to the region's identity. The City is also working together with traditional owners, the Menang people, on another signifcant project, 'Dual-Naming', to jointly dual-name places across the City. The project was sparked by the Yurlmun exibition in 2016, which featured 14 historic Noongar artefacts collected by English settlers on loan to Albany from the British Museum.





GATEWAY NEIGHBOURHOODS

The challenge and the opportunity is to implement a visitor orientation and wayfinding strategy to refine the exisitng hierarchy of park 'gateway' entry points of arrival, activity nodes and network of destinations to help user navigation and promote and improve visitor experience. Also to link-site wide projects, events, programmes and initiatives across the City. Analysing the economic and social importance of Mt Adelaide and Mt Clarence and the site's context as a central hub of activity within Albany the surrounding area is dissected into a number of Gateway Neighbourhoods. Each of the surrounding neighbourhoods contain various assets, with their own distinct social, environmental and economic contributions.

GATEWAY NEIGHBOURHOODS

A PLAN TO CONSERVE + ENHANCE + CREATE AN ENDURING LEGACY



CITY CENTRE



ALBANY WATERFRONT





LAWLEY PARK



MIDDLETON BEACH





DRAFT



OLD FARM AT STRAWBERRY HILL MARINE DRIVE INTERSECTION

TRAILHEAD + WAYFINDING POINTS

Analysing the economic and social importance of Mt Adelaide and Mt Clarence and the site's context as a central hub of activity within Albany the surrounding area is dissected into a number of 'Gateway Neighbourhoods'. Each of these neighbourhoods contain various assets, with their own distinct social, environmental and economic contributions. The distinct character of these neighborhoods are influenced by their aspect and land-use.

- To the north lies residential neighborhoods and significant sites including; Middleton Beach, Lake Seppings, Eyre Park, Old Strawberry Hill Farm and Bluff Rock.
- To the east lies a more urbanised environment, punctuated by Munster Hill and Dog Rock. Significant sites include; Albany Senior High School, York Street and Albany City Centre.

PORT OF ALBANY

- The south interfaces with the remarkable Princess Royal Harbour and historic harbour-side sites including; Peace Park, Stirling Terrace, Albany Waterfront, Lawley Park and the industrialised interface with the Albany Port, highlighting inland rural economies.
- To west is the awe-inspiring coastal interface. Marine Drive and the coastal boardwalk provide multiple vantage points and long views and vistas over Ataturk Channel and Kind George Sound.

Precedent image: Ipper Park Plaza Wayfinding Shelter