

HAVE YOUR SAY...

The City of Albany is inviting the community to have its say on the Mt Clarence | Irrerup, Mt Adelaide | Corndarup Master Plan.

It is intended the Master Plan will provide a comprehensive long-term vision for the Mounts, that respects and enhances its significant natural, cultural, social and recreational assets and its unique landscape setting.

The City of Albany values the community's thoughts and is seeking feedback on the project vision and the Master Plan's draft strategies, projects and initiatives.

To complete the online survey go to: www.surveymonkey.com/r/HC5X8XY

business of your choice.

Hardcopies of the documents are available for viewing at the information sessions, at the City of Albany North Road reception and Albany Public Library. Each completed survey will go into a draw for a \$100 voucher to a local

MASTER PLAN

MT ADELAIDE IRRERUP MT CLARENCE CORNDARUP

A PLAN TO CONSERVE + ENHANCE

DRAFT SUMMARY

13.06.2019

ALBANY WESTERN AUSTRALIA

BACKGROUND CONTEXT PROJECT OVERVIEW



PROJECT OVERVIEW

MT ADELAIDE, MT CLARENCE AND SURROUNDING ENVIRONS IS A PLACE OF UNIQUE SOCIAL, CULTURAL AND NATURAL VALUE, CONTAINING ASSETS OF NATIONAL SIGNIFICANCE INCLUDING THE PRINCESS ROYAL FORTRESS, DESERT MOUNTED CORPS MEMORIAL AND NATIONAL ANZAC CENTRE.

The world-class natural environment of the Mounts is exceptional in many ways – in its ancient geology, sculptured granitic landforms with world-class views of the harbours and hinterland, and its abundant native vegetation rich in wildflowers and birdlife.

The site's Aboriginal cultural and natural values are considerable and should also be recognised in any future growth and development model.

Sought after increases in visitor attraction and experiences will require diversification, further investment and detailed planning. The potential economic, social and cultural benefits from ongoing and sustainable growth and development of the Mounts Precinct is well understood for Albany and the broader region.

PURPOSE OF THE MASTER PLAN

THE MOUNTS MASTER PLAN WILL PROVIDE A COMPREHENSIVE LONG TERM VISION FOR MT CLARENCE AND MT ADELAIDE WHICH RESPECTS AND ENHANCES ITS SIGNIFICANT NATURAL, CULTURAL, SOCIAL AND RECREATIONAL ASSETS AND ITS UNIQUE LANDSCAPE SETTING.

The master plan will establish a clear vision and refined set of guiding principles, which in turn drives an overarching but flexible framework and simple criteria to guide project outcomes, as well as identify strategies and inform decision-making to guide sustainable investment and management over time.

OBJECTIVES

THE MASTER PLAN ADDRESSES THE NEED TO ESTABLISH A STRATEGIC APPROACH TO ACHIEVE:

- a long term vision and strategic objectives for the site;
- an integrated master plan with long-term context;
- sustainable management and protection of significant natural and cultural assets;
- a strong market identity and brand;
- prioritised implementation;
- enhanced community ownership and place activation;
- increase visitation to tourism assets and commercial enterprises (such as National Anzac Centre);
- a strong governance framework;
- outcomes that will target a diverse range of user groups and generations.

DRAFT



PROJECT AREA + STRATEGIC CONTEXT

THE MASTER PLAN PROJECT AREA ENCOMPASSES APPROXIMATELY 242 HECTARES, BOUNDED BY THE CITY CENTRE, PRINCESS ROYAL HARBOUR AND MIDDLETON BEACH.


The project area is made up of a number of reserves on Crown land, with management responsibilities held primarily by City of Albany and a number of key stakeholders. Water storage, reticulation and power supply infrastructure and easements all occur within the reserves. A number of Aboriginal Heritage sites have been identified within the project area and are protected under the Aboriginal Heritage Act 1972.

TIMEFRAME

The master plan vision, objectives and action/implementation plans will be based on 25+ year timeframe:

Horizon 1 (short term): next 8 years (2026)
Horizon 2 (medium term): next 16 years (2035)
Horizon 3 (long term): 25+ years (2045)

BACKGROUND CONTEXT HISTORY + STORIES



DRAFT



BACKGROUND CONTEXT PROJECT PROCESS + KEY DRIVERS

KEY DRIVERS

EIGHT KEY DRIVERS HAVE BEEN **IDENTIFIED WHICH DEFINE A** DIVERSITY OF SUSTAINABLE ASSETS AND OPPORTUNITIES.

Each key driver is expected to impact different areas of social and economic development within the City of Albany and the wider South Coast region, with the primary intention to bolster Mt Adelaide and Mt Clarence's position as the center and focus of activity for other areas of influence.



MENANG CULTURAL HERITAGE

Tell stories, interpret and share significant Aboriginal heritage of the landscape. Develop and grow enterprise development work and education programs that will acknowledge and celebrate the role of traditional owners, through legacy projects which engender respect and shared custodianship.



ANZAC LEGACY

Commemorate, interpret and share our unique connection to the Anzac story, providing a world-recognised cultural pilgrimage for Australians and visitors to remember those who served





DRAFT



Engage the next generation and facilitate a better understanding of the site and the region through leading research and education programs. Increase the potential for discovery and interpretation of natural environment and rich layers of history through protecting and enhancing natural assets; facilities and built fabric; collections and



ENTERPRISE + ECONOMY

Develop and support enterprise that is financially sustainable and resilient to change, supports local business and creates jobs, and positions the park and the facilities within it as a world class visitor destination, ultimately extending visitor stays in Albany and contributing to growth in the region's economy



DIVERSITY OF EXPERIENCE

Provide a diverse range of activities and experiences that will delight, educate, engage and sustain visitation. Create a vibrant and inclusive place that encourages passive and active recreation, art and creativity and engages people through authentic and memorable experiences.

PHASE 8

Integrated Master Plan Report + Action Plan



BACKGROUND CONTEXT CHARACTER PRECINCTS + NEIGHBOURHOODS



CHARACTER PRECINCTS

NINE PRECINCTS HAVE BEEN IDENTIFIED. EACH WITH ITS CHARACTER, IDENTITY AND UNIQUE INTERFACE WITH THE SURROUNDING ENVIRONMENT AND NEIGHBOURHOODS.

PRINCESS ROYAL FORTRESS

Positioned atop Mt Adelaide | Irrerup the precinct looks south out past the islands through the entrance to King George Sound, and east across Oyster Harbour to the rural hinterland of Albany

Est. 1893 as the first coastal defences for the colony and trade routes, the precinct is rich in military history. Today the site layers a wealth of historical, contemporary, cultural, commemorative and natural assets

Surrounding granite outcrops are important Aboriginal ceremonial grounds, and the jarrah, marri and yate bushland hold significant aesthetic value. The precinct is the honeypot, the orientation, the microcosm of all that the Mounts offer to visitors and locals alike.

THE RIDGE

Entry to the Park is through this precinct and thus an important orientation point for visitors. Apex Drive with its Avenue of Honour Trees, links the two summits of Mt Clarence and Mt Adelaide The Apex Drive Avenue honours those killed in the two World Wars and the Korean War. Bushland adjacent to Apex Drive, a Noongar Aboriginal burial site persists unnoticed save for the spectacular summer flowers of the Mooodiar or Christmas trees that adorn the deep sand adjacent. The precinct is a reflective space for two cultures commemorating lost loved ones together.

DESERT MOUNTED CORPS

The Desert Mounted Corps Memorial and Padre White Lookout stands at the summit of Mt Clarence | Corndarup, from offers world-class views of the surrounding landscapes and a visual link across the Town Centre to Mt Melville Kardarup. The precinct is the site of Albany's Anzac Day dawn service each year and provides infrastructure to host significant crowds and visitation

COASTAL EDGE + MARINE DRIVE

A rich maritime history prevails, from traditional Aboriginal times, early explorers and a long standing shipping industry. The coastal boardwalk and trail is a sensory rich experience following the rugged granite coastal edge and undulating dunes offering close encounters with native fauna and marine life. Marine Drive, hugging the slope of Mt Adelaide, is considered one of Australia's most spectacular short scenic routes. Multiple lookouts and vantage points provide views over the coast line, islands and working port infrastructure.

THE RANGE

The Range precinct provides a direct link between the upper and lower fortress and gun emplacements.

The south-east slope of Mt Adelaide proved suitable for troop's small-arms practice during war time, and the low coastal vegetation was cleared to enable this military use. Today the disturbed bushland is dotted with historical features memories and untold stories

PORT INTERFACE

Historically an industrial site, this cleared and now degraded landscape has potential to be formalised as the entry gateway for the Mounts

Views over the working operations of the port highlight the inland rural economies that the Port of Albany serves.

URBAN EDGE

Interface with the sites surrounding neighbourhoods. The character of this precinct transitions from residential neighbourhoods to the urban character of the Town Centre and through to industrial port activities.

Mt Adelaide and Mt Clarence forms the backdrop for educational sites like Albany Senior High School and the recreational backyard for numerous residents. A number of formal and informal entry points punctuate the site bringing numerous environmental issues as well as a lack of orientation and wayfinding.

DRAFT



LEGEND

P1	PRINCESS ROYAL FORTRESS	
P2	RIDGE	
P3	DESERT MOUNTED CORP	
P4)	GRANITE OUTCROP	
P5	RANGE	
P6	COASTAL EDGE + MARINE DRIVE	
P7	PORT INTERFACE	
P8	URBAN EDGE	
P9	BUSHLAND	
	Parks	
	Gateway Neighbourhoods	
*	Mount Summit	
	Site Boundary	

GATEWAY NEIGHBOURHOODS

For the purpose of analysing the economic and social importance of Mt Clarence and Mt Adelaide and the site's context as a central hub of activity within Albany, the surrounding areas have been dissected into a number of Gateway Neighbourhoods. Each contain various supporting assets, with their own distinct social, environmental and/or economic contributions.

GRANITE OUTCROP

The granite outcrop vegetation is rich in rare microcommunities of plants. Sheet rock on seeps has a biofilm of dark cyanobacteria that is notoriously slippery when wet. Drier rock is usually covered with crustose lichens. Moss forms green and grey mats where the shallowest of soils can take hold. They are sensitive ecosystems, easily damaged and the home to vulnerable threatened plant species found on the Mounts.

BUSHLAND

Home to more native plants than Perth's Kings Park, the bushland is the largest precinct on the Mounts. There are distinctive and localized Albany coastal headland vegetation types on the Mounts, dominated by low woodlands, forest and thickets, and the diverse granite outcrop vegetation layers, all responding to differential soil depth and moisture.

HAVE YOUR SAY ... **PROJECT WORKING VISION**

The City is seeking feedback on the project's working vision and would like to know what your vision is for Mt Adelaide, Mt Clarence. Refer to question 14 of the survey to provide your feedback.





PRINCESS ROYAL FORTRESS



LOCAL COMMUNITY



NATIONAL ANZAC CENTRE



REGIONAL BOTANIC GARDENS



NATURE PLAY

WORKING VISION

'Regional Australia's iconic coastal parkland and botanic gardens, showcasing world recognised and inspirational natural, cultural, heritage and recreational experiences and commemorating the Anzac legacy.'





IDENTITY + BRANDING





EDUCATION + INTERPRETATION

DRAFT









VISITOR FACILITIES + SITE-WIDE INFRASTRUCTURE



PUBLIC ART + CULTURE PROGRAMME

HAVE YOUR SAY... **MASTER PLAN STRATEGIES**

Ten key Master Plan Strategies have been identified through the planning process. The City would like your feedback on these strategies and how you would like to see them prioritised. Refer to question 15 of the survey to provide your feedback.



PRINCESS ROYAL FORTRESS

The Princess Royal Fortress (opened in 1893) encompassing the Princess Royal Battery, Plantagenet Battery and surrounding landscape, is a valued local asset of national historical significance, with significant potential to expand and improve the experience of the National Anzac Centre and Mounts community precinct - by recognising the cultural and historical significance of the place, focusing on the continued discovery, interpretation and improved visibility of unique stories, people and places.

KEY PROJECTS + INITIATIVES

- Buildings and infrastructure adaptive reuse
- The guns of the fortress
- Connect the upper and lower forts



EDUCATION + INTERPRETATION

Engage the next generation and facilitate a better understanding of the site and region through leading research, education and interpretation - increasing the potential for the discovery and interpretation of natural environment and rich layers of history, through protecting and enhancing natural assets; facilities and built fabric; collections and displays; stories and memories.

KEY PROJECTS + INITIATIVES

- School education program
- Tertiary knowledge and innovation program
- Development of designated educational spaces
- Site-wide signage and interpretation strategy



LOCAL COMMUNITY

Foster local ownership and pride and enhanced community participation - embedding programs, services and activity to enhance social cohesion, sustainability and prosperity, and promote intergenerational experiences - targeting everyone From family networks and kids, to seniors.

KEY PROJECTS + INITIATIVES

- 'Friends of the Mounts' group
- Volunteer guides programme
- Ongoing stakeholder and community engagement



REGIONAL BOTANIC GARDENS

The establishment of a world-recognised regional botanic garden network showcasing the regions unique landscape, biodiversity and natural environment - providing inspirational experiences to enhance life - and key to the adoption of sustainable and adaptive management practices that will implement appropriate uses and enhance significant natural environments and places.

KEY PROJECTS + INITIATIVES

- Display gardens and collections
- Botanic Gardens infrastructure
- Natural reserves and landscape management



NATIONAL ANZAC CENTRE

Continue to provide and build an engaging visitor experience over the short, medium and long term, by taking a strategic and dynamic approach to museum collection and display material, in order to encourage repeat visitation and maintain contemporary relevance of the museum.

KEY PROJECTS + INITIATIVES

Refresh projects, content and collections



MT ADELAIDE IRRERUP MT CLARENCE CORNDERUP ALBANY WESTERN AUSTRALIA

IDENTITY + BRANDING

Development of a consistent, clear and legible brand and wayfinding system so that visitors are able to easily identify, navigate and interpret locations in a diverse network of activities and destinations.

KEY PROJECTS + INITIATIVES

- Redefine the brand
- Visitor orientation and wayfinding strategy
- Connecting destinations and attractions



NATURE PLAY

The Mounts can provide unique experiences for nature based play to enhance its community and visitor appeal - encouraging kids playing outdoors and in nature and to inspire positive environmental awareness, cognitive, emotional and physical development, through discovery learning and connection with nature.

KEY PROJECTS + INITIATIVES

- Nature playground at Princess Royal Fortress
- Nature-based activities and experiences
- Water linkage recreation opportunities



CONNECTING PLACES + EXPERIENCES

Development of a balanced, site responsive trail network system - linking major destinations, neighbourhoods and activity nodes within the city, and catering to a range of different trail users, styles, levels of difficulty and experience (active, passive, heritage, nature) - whilst ensuring the protection of the sites' environmental, cultural and heritage values.

KEY PROJECTS + INITIATIVES

- Driving and public transport experience
- Walking trail network
- Mountain bike trail network
 - Iconic Mt Adelaide | Irrerup trail
 - Iconic coastal trail
 - Connecting to adjacent neighbourhoods





DRAFT





PUBLIC ART + CULTURE PROGRAMME

Create new public art experiences and lasting cultural tourism products, assets and infrastructure to support engaging visitor experiences, deliver a significant cultural legacy, and help create a vibrant place for current and future generations - towards a new identity as the cultural capital of regional Western Australia.

KEY PROJECTS + INITIATIVES

- Place vitality and events programme
- Heritage and cultural significance plan
- Noongar Menang culture: about country-Boodja
- Dual naming



VISITOR FACILITIES + SITE-WIDE INFRASTRUCTURE

Identify, refurbish and enhance key infrastructure and public realm assets to ensure the continued successful operation and continually improving visitor experience within the broader Mounts precinct (Mt Adelaide, Mt Clarence and environs), and revitalised Princess Royal Fortress (PRF) and National Anzac Centre precinct.

KEY PROJECTS + INITIATIVES

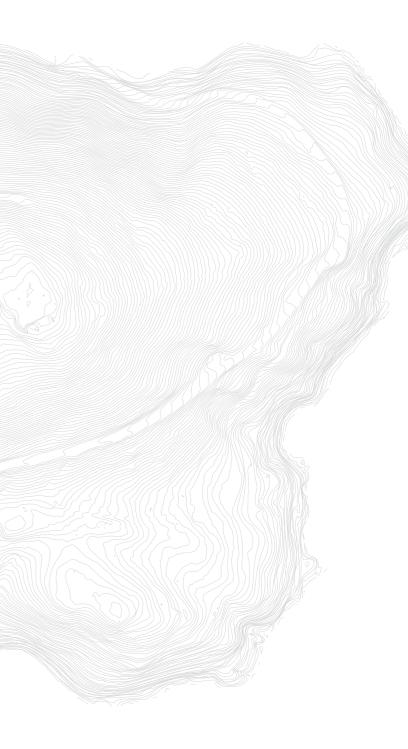
- Visitor and tourism services hub
- Vehicle access and parking strategy
- Infrastructure upgrades and essential services

APPENDICES

APPENDIX 1: MASTER PLAN - DRAFT KEY PROJECTS + INITIATIVES
APPENDIX 2: DRAFT KEY PROJECTS + INITIATIVES - SITE PLAN
APPENDIX 3: DRAFT KEY PROJECTS + INITIATIVES - DETAIL PLAN
APPENDIX 4: TRAIL NETWORK CONCEPT PLAN







APPENDIX 1 MASTER PLAN - DRAFT KEY PROJECTS + INITIATIVES

PRINCESS ROYAL FORTRESS

BUILDINGS + INFRASTRUCTURE ADAPTIVE REUSE

- strategically plan for the future expansion of improved visitor amenities, and removal of non-significant buildings
- maximise the impact of heritage building assets (such as Barracks Gallery) to optimise visitor and community use
- audit and refine current collections and exhibition to stories of local provenance only

THE GUNS OF THE FORTRESS

 restore and interpret original batteries and landscape settings (including gun emplacements with guns, magazines, shell stores, bunkers)

CONNECT THE UPPER AND LOWER FORTS

• physically re-connect upper Princess Royal Fortress and lower Plantagenet Battery sites through trails and interpretive reveals of hidden sites and history

EDUCATION + INTERPRETATION

SCHOOL EDUCATION PROGRAM

 promote development of school-based education and excursion programs linked to existing curricula and national strategies for international education

TERTIARY KNOWLEDGE + INNOVATION PROGRAM

• promote development of MOUs with institutions such as UWA and Curtin Uni to deliver environmental, recreational, horticultural and tourism-based research

DEVELOPMENT OF DESIGNATED EDUCATIONAL SPACES

- outdoor spaces for tour group gathering and storytelling
- indoor adaptive reuse of the Forts buildings to optimise use and participation

SITE-WIDE SIGNAGE + INTERPRETATION STRATEGY

- connecting stories, interpreting information, connecting view lines to adjacent precincts and neighborhoods
- key themes based around: Our Environment, Noongar Menang Culture, Colonial Heritage, Military Heritage

LOCAL COMMUNITY

'FRIENDS OF THE MOUNTS' GROUP

- recognise the high community values of the site
- conservation and bushland management
- horticulture and education
- volunteer support networks and special projects

VOLUNTEER GUIDES PROGRAMME

establish a volunteer guides programme

ONGOING STAKEHOLDER + COMMUNITY ENGAGEMENT

- foster a sense of community ownership and public
 empowerment
- refresh and expand communication strategy
- collaboration and partnership focus with community groups, commercial enterprises and government agencies, such as: Kings Park and Botanical Gardens, UWA, WA Museum, National Archives, Australian War Memorial Arts organisations
- broaden global references and context for international visitors

IDENTITY + BRANDING

REDEFINE THE BRAND

- understand the perception of the Albany Heritage Precinct and develop a strong cohesive brand (such as 'The Mounts') that incorporates a collection of existing brand elements
- develop communications, marketing and promotions plan aligned with Albany Visitor Centre and Amazing South Coast brand

VISITOR ORIENTATION + WAYFINDING STRATEGY

 redefine the existing hierarchy of park 'gateway' entry and points of arrival, activity nodes and network of destinations to help user navigation and promote and improve the visitor experience

CONNECTING DESTINATIONS + ATTRACTIONS

 explore ways to integrate adjacent neighborhood reserves and connect to places, such as; Visitor Centre

REGIONAL BOTANIC GARDENS

DISPLAY GARDENS + COLLECTIONS

 staged implementation of curated, developed display gardens aligned with best practice, celebrating local and regional landscape biodiversity

BOTANIC GARDENS INFRASTRUCTURE

 provide a node of consolidated infrastructure to support the working operations and management of the Botanic Gardens, may include: a visitor hub, glass houses and plant nursery

NATURAL RESERVES + LANDSCAPE MANAGEMENT

- conserve and enhance natural bushland and rare granite outcrop environments aligned with best practice natural reserve management practices
- good future management promoting sustainable practices and value systems for caring for country, completing the biological inventory, researching the major threatening processes and monitoring and taking appropriate action to conserve those species and communities most at risk

NATURE PLAY

NATURE PLAYGROUND AT PRINCESS ROYAL FORTRESS

 development of a place to play and promote development of nature based activities, located at Princess Royal Fortress in the area of maritime gun artefacts

NATURE-BASED ACTIVITIES + EXPERIENCES

- explore potential for short-term low impact recreational, educational and eco-tourism camping facilities within the Princess Royal Fortress precinct
- programme of inspired outdoor experiences through events, catering for children and family-based activities
- opportunities for nature play in the broader landscape

WATER LINKAGE RECREATION OPPORTUNITIES

 development of marine interface activities i.e. fishing (rock and boat), SUPs, kayaking, swimming, paragliding

NATIONAL ANZAC CENTRE

REFRESH PROJECTS, CONTENT + COLLECTION

- review, refresh and improve to ensure interpre experiences remain relevant, engaging and consistently high quality
- develop and implement cross-promotion stra partnership with WA Museum to manage NAC and commemorative assets

CONNECTING PLACES + EXPERIENCES

DRIVING + PUBLIC TRANSPORT EXPERIENCE

- enhance the iconic Marine Drive/Forts Road/# Drive/Avenue of Honour driving experiences
- park gateways and orientation nodes, ocean experience lookouts, access ways, pedestrian

WALKING TRAIL NETWORK

- staged implementation of a walking trail network (renewal/enhancement/new)
- ensure a wide range of experiences for differences for differences for differences and visitors
- incorporate shared network as appropriate (di users)

MOUNTAIN BIKE TRAIL NETWORK

- staged implementation of the AHP Trails Netw Concept Plan, as adopted by Council Decemb
- ensure wide range of experiences for different community members and visitors
- incorporate shared network as appropriate (dif users)

ICONIC MT ADELAIDE | IRRERUP TRAIL

 circular walk around the summit of Mt Adelaide providing visitors with a short walk linking histo assets within the Princess Royal Fortress, iconia and a bushland experience

ICONIC COASTAL TRAIL

 enhance the iconic coastal walk trail from Mide Beach to the Port and Town Centre, showcasin information and linking sites of natural, cultural historical significance

CONNECTING TO ADJACENT NEIGHBOURHOO

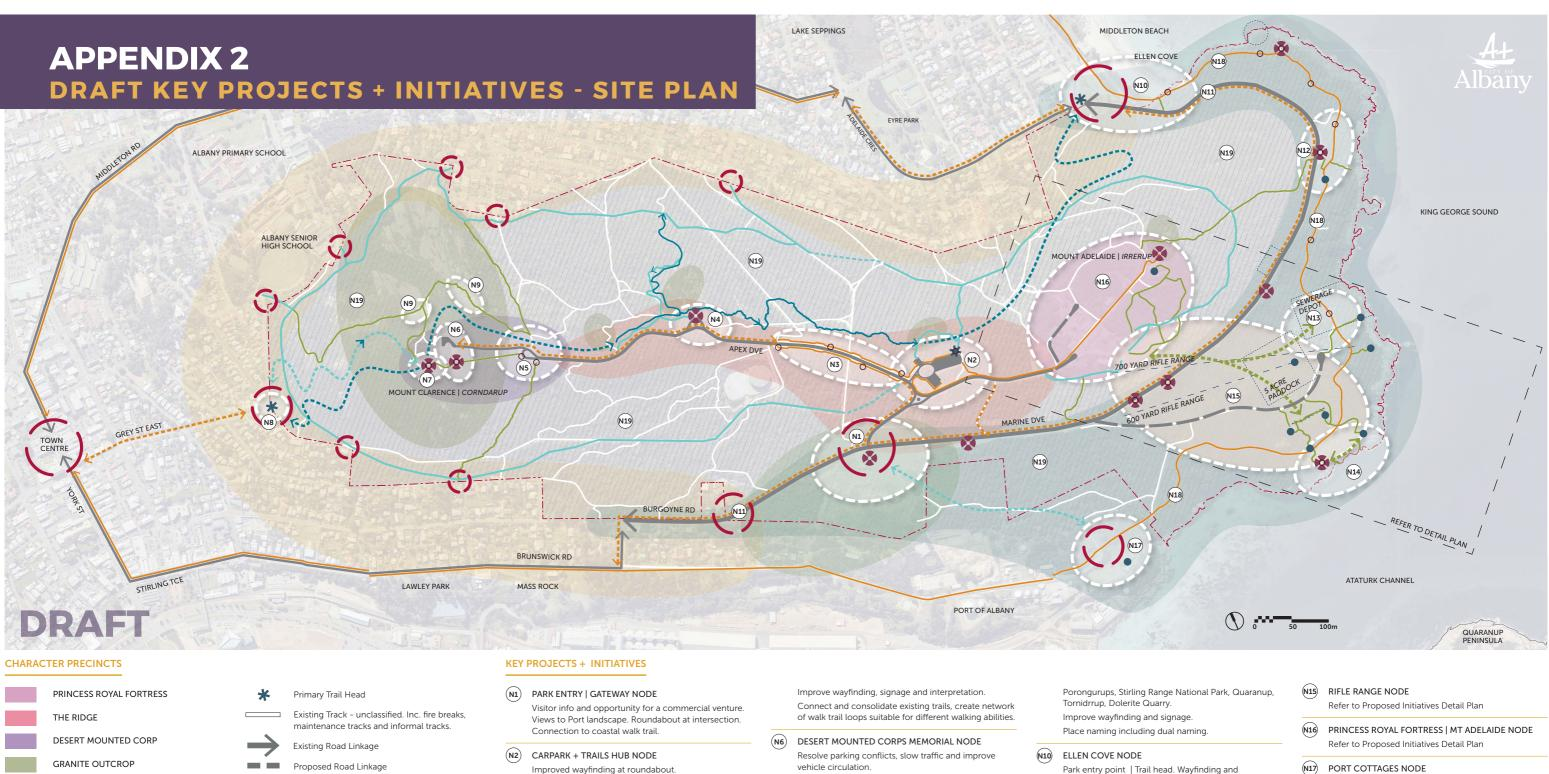
 develop physical connections with adjacent neighborhoods, such as Middleton Beach, Tow Centre, Lawley Park, Anzac Peace Park, Center Park

If you would like to participate in a workshop to help prioritise and provide comment on these key projects and initiatives, please register your interest by completing the online survey.

DRAFT



	PUBLIC ART + CULTURE			
INS	PLACE VITALITY + EVENTS PROGRAMME			
retative	 develop a year round seasonal events, exhibition and place programming strategy specific to the site i.e.'Festival of the Mounts' 			
trategies in C cultural	 explore opportunities for the Mounts to mark the bicentennial of the founding of Western Australia's firs British Colony in Albany 2026 – a cultural milestone o national significance 			
	 link site-wide projects, events, programmes and initiatives to City-wide arts and culture strategy, incorporating key cultural assets 			
	HERITAGE + CULTURAL SIGNIFICANCE PLAN			
/Apex 5 n links	 identify cultural and commemorative assets within the precinct and reference to the history of Albany and region, such as: Desert Mounted Corps Memorial, Camp Quaranup, Cemetery, St John's Church, Strawberry Hill Farm, WA Museum and other City Heritage assets 			
	 enhance partnerships and improved access to natural, cultural or heritage sites and associated information 			
work rent	 nominate the place for listing as a national heritage site and a place of outstanding heritage significance to Australia 			
different	NOONGAR MENANG CULTURE: ABOUT COUNTRY- BOODJA			
	 recognising Menang Noongar culture as central to the regions' identity 			
t <i>work</i> nber 2016	 promote and support Aboriginal tourism operators, though development of outdoor gathering spaces 			
nter 2016	DUAL NAMING			
different	 progress and implement dual naming across the Mounts and surrounding landscapes (places, elements locations) 			
iide, storic onic views	VISITOR FACILITIES + SITE-WIDE INFRASTRUCTURE			
onic views	VISITOR + TOURISM SERVICES HUB			
liddleton	 provide a central, well-connected and active arrival and orientation system within Princess Royal Fortress to support visitor operation and tourism product services 			
ural and	VEHICLE ACCESS + PARKING STRATEGY			
ODS	 protect and provide better accessibility to the site e.g. car/bus parking overflow, entry access turn-around 			
own	INFRASTRUCTURE UPGRADES + ESSENTIAL SERVICES			
tennial	 build upon recently completed works to support site activation e.g. footpaths, lighting, bins, seating, shelters 			



	PRINCESS ROYAL FORTRESS		
	THE RIDGE		
	DESERT MOUNTED CORP		
	GRANITE OUTCROP		
	THE RANGE		
	COASTAL EDGE + MARINE DRIVE		
	PORT INTERFACE		
	URBAN EDGE		
	BUSHLAND		
GENERAL	LEGEND		
	Existing Shared Track - Unsealed		
>	Proposed Shared Track Linkage - Unsealed		
	Existing Shared Path - Sealed		
·>	Proposed Shared Path Linkage - Sealed.		
	Existing Walk Track		

Proposed Walk Track Linkage

Existing Mountain Bike Trail

Proposed Mountain Bike Trail Linkage -

--->

F	Prima	ry Tra	ail H	ead

- ____ Site Boundary
- * May include some or all of the following:
 - PROPOSED ACTIVITY NODE -Increased amenity, planting, safety + security,
 - events, integrated public art, interpretation, education + wayfinding, technology.
 - GATEWAY Define character of key entry | gateway nodes. Signage, dual naming, lighting, integrated art,
 - interpretation and wavfinding LOOKOUT
 - Improved parking + amenities, themed interpretation, maintain views with vegetation management
 - HERITAGE SITE | ENVIRONMENTAL FEATURE -To be protected and enhanced
- Ο SHELTER OR REST POINT -Shelter, seats, bins, interpretation and wavfinding

Improved wayfinding at roundabout. Enhance trail hub. Improve wayfinding and promote links to the mounts and surrounding precincts. Public toilet facilities and commercial opportunity Consolidate existing trails and develop a series of walk trail loops suitable for different walking abilities. Environmental and Menang interpretation along walks Named walks to create a strong identity.

- (N3) AVENUE OF HONOUR NODE Recognised as a contemplative and respectful space. Appropriate events and programming. Slow traffic, improve facilities, encourage visitors to dwell. Improve maintenance of trees and plaques. Integrated public art opportunities.
- (N4) APEX DRIVE LOOKOUT NODE

Wayfinding and interpretation. Integrated art and storytelling opportunities ie. the 1843 Dale Panorama.

CARPARK NODE

(N5)

Resolve parking conflicts, slow traffic and improve vehicle circulation.

Upgrade public toilet facility. Improve lighting and night safety.

vehicle circulation

Improve wayfinding and interpretation. Connect and consolidate existing trails, create network of walk trail loops suitable for different walking abilities.

PADRE WHITE LOOKOUT NODE

(N7)

Integrated art and storytelling opportunities ie. the 1843 Dale Panorama. Improve wayfinding and interpretation.

Connect and consolidate existing trails, create a network of walk trail loops suitable for different walking abilities.

(N8) TRAIL HEAD | ENTRY NODE Gateway entry point with wayfinding and signage.

(N9) GRANITE CROSSING NODES

Consolidate and upgrade existing trails. Boardwalk sections of the trail over sensitive granite outcrops to prevent erosion and ensure protection. Interpretation of natural environment including granite outcrop ecosystem, geology and Menang cultural heritage

Establish links to broader landscape through storytelling and orientation - Dog Rock, Bluff Rock,

Park entry point | Trail head. Wayfinding and interpretation. Integrated art opportunities. Facilities and commercial opportunity for water based recreational activities

(N11) MARINE DRIVE

Entry statement at either end of Marine Drive. Resurface road with red asphalt to announce arrival into a tourist precinct. Slow traffic speeds. Reinstate representation of historic gates - precise location TBC. Shared path along length of Marine Drive linking Lawley Park and Town Centre to Middleton Beach

(N12) ROTARY LOOKOUT NODE

Wayfinding and interpretation

- (N13) COASTAL PARKLAND NODE Opportunity for Coastal Parkland and Botanic garden in degraded historic sewerage depot site and 5 acre paddock. Vehicle access from Marine Drive and carpark. Picnic, shelter and BBQ facilities
- POINT KING LIGHTHOUSE + COASTAL NODE (N14) Upgrade lookout and provide coastal link from lookout and Ataturk Memorial to Point King Lighthouse

MT ADELAIDE | IRRERUP. MT CLARENCE | CORNDARUP MASTER PLAN

Upgrade existing carpark and lookout facilities.

Opportunity for a commercial venture. Carpark and gateway entry point for coastal walktrail.

(N18) COASTAL WALK TRAIL

Upgrade of the coastal walk trail, linking sites of natural, cultural and historical significance with interpretation, seating nodes and public art.

(N19) BUSHLAND AREAS

Protection of areas of excellent vegetation condition and granite outcrop management. Conserve bushland buffer around site perimeter.

Repurpose existing degraded areas as activity nodes Consolidate and upgrade existing trails to prevent erosion and ensure protection of bushland and granite outcrops

Environmental and Menang interpretation opportunities.

* Proposed initiatives to minimise impacts on flora and fauna, in particular threatened and priority species, will be in accordance with the City of Albany Environmental Code of Conduct

APPENDIX 3 DRAFT KEY PROJECTS + INITIATIVES - DETAIL SITE PLAN



GENERAL LEGEND

Existing Shared Track - Unsealed

Proposed Shared Track Linkage - Unsealed) Existing Shared Path - Sealed Proposed Shared Path Linkage - Sealed. ---> Existing Walk Track Proposed Walk Track Linkage · Existing Mountain Bike Trail Proposed Mountain Bike Trail Linkage -·--> Primary Trail Head *

—

Existing Track - unclassified. Inc. fire breaks, maintenance tracks and informal tracks.

Existing Road Linkage

Proposed Road Linkage

Site Boundary

* May include some or all of the following:

PROPOSED ACTIVITY NODE -

Increased amenity, planting, safety + security, events, integrated public art, interpretation, education + wayfinding, technology.

GATEWAY -Define character of key entry | gateway nodes.

Signage, dual naming, lighting, integrated art, interpretation and wayfinding LOOKOUT -

- Improved parking + amenities, themed interpretation, maintain views with vegetation management
- HERITAGE SITE | ENVIRONMENTAL FEATURE -To be protected and enhanced
- SHELTER OR REST POINT -0 Shelter, seats, bins, interpretation and wayfinding
- * Proposed initiatives to minimise impacts on flora and fauna, in particular threatened and priority species, will be in accordance with the City of Albany Environmental Code of Conduct.

KEY PROJECTS + INITIATIVES

1 PARKING NODE

Increase parking capacity. Improve vehicle access & circulation, lighting & wayfinding. Improve landscape amenity.

(2) TURN AROUND

Introduce traffic circulation & flow control measures which connects to parking upgrades & preserves setting of historic parade ground. Entry Statement - planting & signage

- **3** FORTS STORE Protect, interpret & repurpose historic buildings/ building sites for display & commercial opportunities.
- (4) COMMERCIAL NODE Create a primary welcome & orientation point with central wayfinding feature.
- Improve landscape amenity & potential Botanic Garden

(5) NATIONAL ANZAC CENTRE

interpretation nodes.

- (6) AMPHITHEATER NODE
- Improve connection to Lower Forts precinct through botanic garden & interpretive trails. Improve pedestrian access & amenity for all users.

Enhance existing & develop new lookout &

(7) GATHERING / EVENT NODE Formalise central point for group orientation, education, tours, school groups. Introduce more outdoor shade Display seasonal exhibitions & collections.

(8) PARADE GROUND NODE Improve historical interpretation Enhance historical setting by removing permanent parking & consider returning to original size

(9) RECREATION NODE Opportunity to create a new play space catering for family activities, based on interpretive themes. Seating, lighting, pedestrian & wayfinding amenity.

(10) LEWIS GUN PITS NODE Enhance interpretation & viewing experience of dual gun emplacements. Improve pedestrian & wayfinding amenity.

(11) GUN EMPLACEMENT NODE

lower forts precinct.

Enhance interpretation & viewing experience of dual gun emplacements.

(17) ICONIC MT ADELAIDE | IRRER Improve view lines at gun lookouts to ocean, harbour & Loop walk trail linking heritage

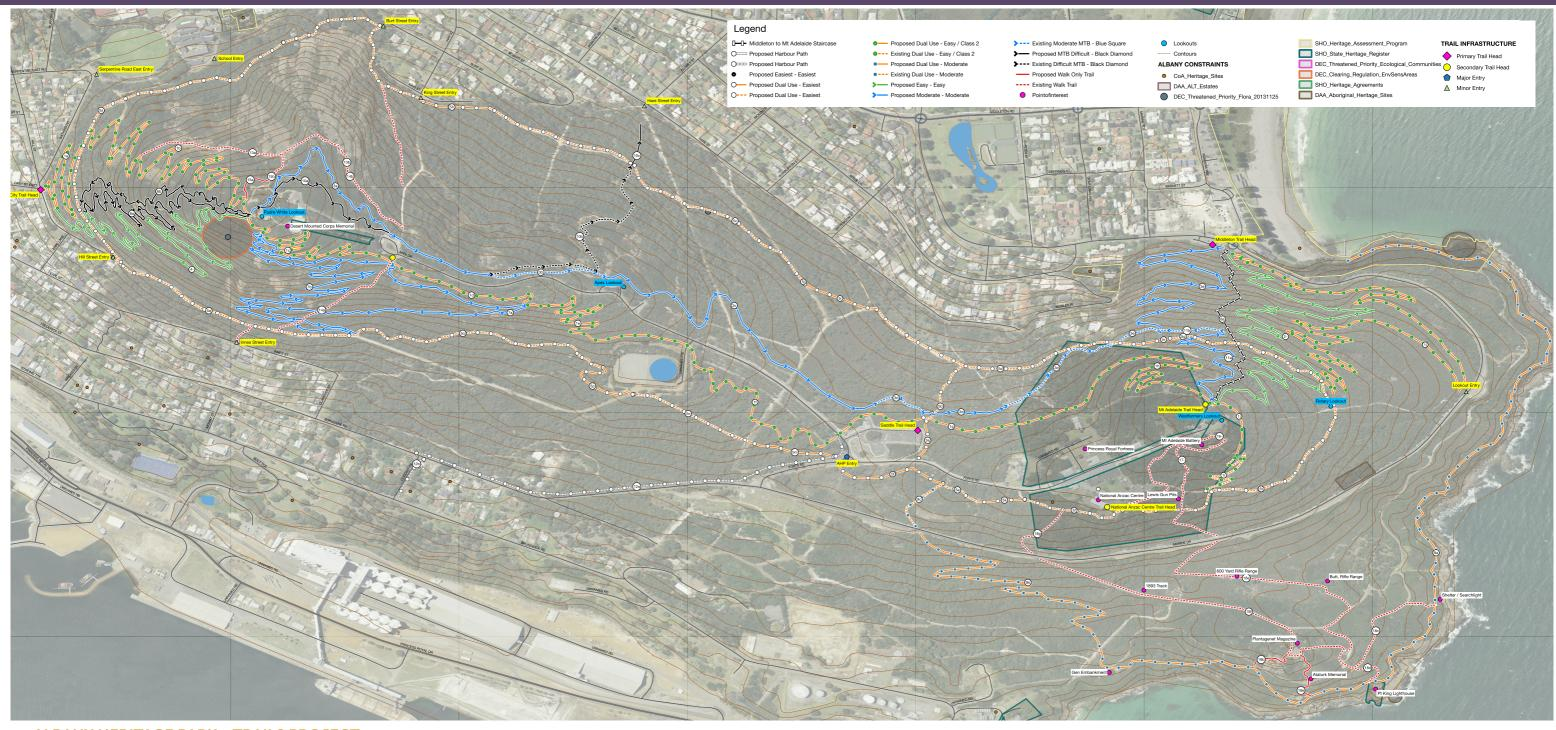
- Improve pedestrian amenities & interpretive trails
- (18) RIFLE RANGE + BOTANIC GAR Utilise previously cleared 5 acre vegetation clearing, opening u view scapes.

DRAFT



	5				
	2	W	ALL + HISTORIC OUTLET PIPE		
			SHELTER + SEARCH LIGHT		
2			KING GEORGE SOUND		
			HISTORIC TRAM LINE		
			GUN EMPLACEMENT		
U	6 6		POINT KING LIGHTHOUSE		
1					
			MAGAZINE + ENGINE ROOM		
8			LOOKOUT ATATURK MEMORIAL 0 50 100m		
12	CONVOY LOOKOUT NODE Opportunities for Menang cultural interpretation removed from direct military context. Interpret story of		Footbridge crossing over Marine Drive. Play spaces and commercial opportunities. Upgrade and maintain heritage features.		
	Irrerup ie. the 1843 Dale Panorama. Develop trails which may be self-guided and/or guided.	19	MARINE DRIVE LOOKOUTS Upgrade facilities, interpretation and wayfinding to enhance and promote the drive experience.		
(13)	GALLERY EXHIBITION NODES Protect, interpret & repurpose historic buildings/ sites	(20)	LOWER ACCESS ROAD + CARPARK		
(14)	 for display, commercial opportunities, community use. MENANG CULTURAL NODE Establish an orientation & storytelling point for cultural tours & interpretation, with improved facilities & landscape amenity; reestablishing Connection to Country 		Open existing 1893 fire access track to provide vehicle access to Lower Forts and Coastal Parkland.		
0			Vehicle turn around and carpark. COASTAL PARKLAND NODE Opportunity for Coastal Parkland and Botanic garden degraded historic sewerage depot site.		
15			Vehicle access from Marine Drive and carpark. Picnic, shelter and BBQ facilities.		
	for display, commercial opportunities, community use.		Upgrade of the coastal walk trail, linking sites of natural, cultural and historical significance with interpretation,		
16	CAMPING NODE		seating nodes and public art.		
	Recreational & educational camping facilities. Develop interpretation of historic campgrounds.	22	LOWER FORTS NODE		
17	ICONIC MT ADELAIDE IRRERUP TRAIL Loop walk trail linking heritage and bushland assets.		Upgrade and maintain heritage features. Provide connection between Princess Royal Fortress and Lower Forts.		
18	RIFLE RANGE + BOTANIC GARDEN NODE Utilise previously cleared 5 acre paddock. Selected vegetation clearing, opening up significant	23	POINT KING LIGHTHOUSE + COASTAL NODE Upgrade lookout and provide coastal link from lookout and Ataturk Memorial to Point King Lighthouse.		
	view scapes.		PAGE 11 LAST UPDATED: 13:06:2019		

APPENDIX 4 TRAILS CONCEPT PLAN - ADOPTED BY COUNCIL DECEMBER 2016



ALBANY HERITAGE PARK - TRAILS PROJECT

OVERVIEW

DEVELOPMENT OF TRAILS IN THE AHP WAS IDENTIFIED AS A PRIORITY PROJECT IN THE ALBANY TRAIL HUB STRATEGY ADOPTED BY COUNCIL IN 2015 BASED ON:

- Proximity to City Centre
- Good opportunities for multiple user groups
- Topography highly suitable for diverse range of trails and it already has significant amounts of shared trails (20km +) that have been used by walkers, runners and mountain bike riders for many years.

The City is now working to implement the priority trails identified in the AHP Trails Concept Plan adopted by Council in December 2016.

GENERAL PRINCIPLES

IN THE ALBANY TRAIL HUB STRATEGY THE DEVELOPMENT OF THE TRAILS IS BASED ON THE FOLLOWING GENERAL PRINCIPLES:

- Development of Code of Conduct and yield hierarchy
- Where logical separate user groups to improve the visitor experience and address possible safety issues.
- Purpose designed single track and single direction trails to guide users to their appropriate trails
- Rationalisation and consolidation of current trails Alignments to be based on ground conditions, not necessarily the current alignments
- Provide multiple access points to the trail system

 Mountain Bike trails to be built to current best practice standards as outlined in the WA Mountain Bike Management Guidelines to ensure sustainability and safety standards

ENVIRONMENTAL + CULTURAL SURVEYS

SINCE THE ADOPTION OF THE AHP TRAILS CONCEPT PLAN IN DECEMBER 2016 AS PART OF THE TRAIL PLANNING PROCESS ADDITIONAL DUE DILIGENCE CHECKS HAVE BEEN COMPLETED INCLUDING:

• Aboriginal heritage survey - that have identified the opportunity for Aboriginal observers to be used during construction works and possible dual naming of trails.





- Ongoing monitoring of trail impacts on Western Ringtail Possums which has currently shown no measurable impact on Possums near the current trails including the newly constructed Pilot trail
- Rare Flora Surveys which have guided the propose trail alignments
- Broad scale and targeted Dieback Surveys which are guiding trail location and design of trail features to minimise soil movement along the trails

None of the further survey work undertaken has identified any significant constraints that preclude the progress of the project.

However the results of the surveys have allowed modifications to be made during the detailed trail planning stage of the project that will further assist in protecting the environmental and cultural values of the AHP from impacts of unplanned recreational use.